7. Service Specification

Route: U1 Contract Reference: QC56503

This Service Specification forms section 7 of the ITT and should be read in conjunction with the ITT document, Version 1 dated 29 September 2011.

You are formally invited to tender for the provision of the bus service detailed below and in accordance with this Service Specification. Tenderers must ensure that a Compliant Tender is submitted and this will only be considered for evaluation if all parts of the Tender documents, as set out in section 11, have been received by the Corporation by the Date of Tender. The Tender must be fully completed in the required format, in accordance with the Instructions to Tenderers. A Compliant Tender must comply fully with the requirements of the Framework Agreement; adhere to the requirements of the Service Specification; and reflect the price of operating the Services with new vehicles.

Terminus Points	Ruislip Station and West Drayton Station
Contract Basis	Incentivised
Commencement Date	29 th April 2017
Vehicle Type	60 capacity, dual door, single deck vehicles,
	minimum 10.8m long
Current Maximum Approved	10.2 metres long and 2.44 metres wide
Dimensions	
New Vehicles Mandatory	Yes
Hybrid Price Required	No
Sponsored Route	No
Advertising Rights	Operator
Minimum Performance Standard	Departing on Time - No less than 82.00%
Extension Threshold	Departing on Time Threshold - 88.00%
Minimum Operated Mileage	No less than 98.00%
Standard	

The Date of Tender for this ITT is: No later than 12 Noon on Monday 4th July 2016.

Tenderers should refer to section 3 of Part A for the Service Specification Explanatory Notes and Appendix B of section 5 for the Example Service Specification of the ITT document.

SERVICE SPECIFICATION

- 1) SERVICE SPEC ROUTE SPECIFICATION INFORMATION
- 2) NOTES
- 3) SCHEDULE REQUIREMENTS & PINCHPOINTS
- 4) OPERATIONAL CONSIDERATIONS
- 5) ROUTE RECORD, CURRENT PERFORMANCE, QSI BY TIME OF DAY, IBUS MILEAGE & QSI POINTS

2) NOTES

Proposed Changes:

At this time, no changes are proposed to the existing service for introduction prior to the commencement of the new Route Agreement for Route No. U1.

Tenderers should note that the following alterations (subject to consultation) are proposed as part of this Service Specification for introduction with the new Route Agreement:

 60 capacity, dual door, single deck vehicles, minimum 10.8m long, subject to a satisfactory route test.

Operators should provide the following prices:

1. Annual diesel price - based on minimum 5 year contract.

Tenderers are encouraged to offer alternative vehicle options in accordance with Part 9 of their tender, including but not limited to:

- 1. Modifications to reduce emissions and fuel consumption (including energy storage, engine stop/start and/or energy efficient components).
- 2. Zero emission vehicles (e.g. electric or fuel cell).
- 3. Existing vehicles.

3) SCHEDULE REQUIREMENTS & PINCHPOINTS

3.1) MONDAY TO FRIDAY SCHEDULE REQUIREMENTS & PINCHPOINTS

Ruislip Station to West Drayton Station			West Drayton Station to Ruislip Station			
First departure no later than 0545.			First departure no later than 0505.			
0540 - 1940	Every 15 minu	ıtes	0500 - 1900	Every 15 minu	ıtes	
1941 - 2040	Every 20 minu	ıtes	1901 - 2000	Every 20 minu	ıtes	
2041 - 0115	Every 30 minu	ıtes	2001 - 0035	Every 30 minutes		
Last departure	no earlier than	0110.	Last departure no earlier than 0030.			
Pinchpoints						
Hillingdon	0735 - 0905	15 minutes	Uxbridge	0730 - 0900	15 minutes	
Road, The	1510 - 1640	15 minutes	Station	1500 - 1630	15 minutes	
Greenway						

3.2) SATURDAY AND GOOD FRIDAY SCHEDULE REQUIREMENTS & PINCHPOINTS

Ruislip Station	to West Drayto	n Station	West Drayton Station to Ruislip Station			
First departure no later than 0545.			First departure no later than 0505.			
0540 - 0745	Every 20 mini	utes	0500 - 0745	Every 20 minu	utes	
0746 - 1900	Every 15 minu	utes	0746 - 1740	Every 15 minu	utes	
1901 - 1940	Every 20 mini	utes	1741 - 1900	Every 20 minutes		
1941 - 0115	Every 30 minu	utes	1901 - 0035	Every 30 minutes		
Last departure	no earlier than	0110.	Last departure no earlier than 0030.			
Pinchpoints						
Hillingdon	0930 - 1100	15 minutes	Uxbridge	0930 - 1100	15 minutes	
Road, The			Station			
Greenway						

3.3) SUNDAY AND PUBLIC HOLIDAY SCHEDULE REQUIREMENTS & PINCHPOINTS

	1 1110111 011110						
Ruislip Station	to West Drayto	n Station	West Drayton Station to Ruislip Station				
First departure no later than 0640.			First departure no later than 0555.				
0635 - 0115	Every 30 minu	utes	0550 - 0035	Every 30 min	utes		
Last departure	e no earlier than	0110.	Last departure no earlier than 0030.				
Pinchpoints							
Hillingdon	1000 - 1200	30 minutes	Uxbridge	1000 - 1200	30 minutes		
Road, The			Station				
Greenway							

Tenderers must identify the cost of the Boxing Day element of this service separately.

4) OPERATIONAL CONSIDERATIONS

4.1) Route No. U1 can suffer from unpredictable traffic delays in the Ruislip and Uxbridge areas

5) ROUTE RECORD, CURRENT PERFORMANCE, QSI BY TIME OF DAY, IBUS MILEAGE & QSI POINTS

- 5.1) ROUTE RECORD As per Busnet printout.
- 5.2) CURRENT PERFORMANCE As per current print out.
- 5.3) QSI BY TIME OF DAY As per current print out.
- 5.4) IBUS MILEAGE & QSI POINTS As per current print out.

LONDON BUSES - ROUTE DESCRIPTION

ROUTE U1: Ruislip Station - West Drayton Station

Date of Structural Change: 29 April 2017.

Date of Service Change: 29 April 2017.

Reason for Issue: New Tender.

STREETS TRAVERSED

Towards West Drayton Station: Station Approach, Pembroke Road, Ruislip High Street, Ickenham Road, Ickenham High Road, Swakeleys Road, Swakeleys Roundabout, Park Road, Belmont Road, Bakers Road, Uxbridge Bus Station, Bakers Road, Belmont Road, Uxbridge High Street, Harefield Road, Oxford Road Roundabout, Oxford Road, Cross Street, Hillingdon Road, Vine Street, Uxbridge High Street, Hillingdon Road, Kingston Lane, Pield Heath Road, Colham Green Road, Violet Avenue, Apple Tree Avenue, Falling Lane, West Drayton High Street, Station Approach.

Towards Ruislip Station: Station Approach, West Drayton High Street, Falling Lane, Apple Tree Avenue, Violet Avenue, Colham Green Road, Pield Heath Road, Kingston Lane, Hillingdon Road, Uxbridge High Street, Vine Street, Hillingdon Road, Cowley Road, Trumper Way, Oxford Road, Oxford Road Roundabout, Harefield Road, Uxbridge High Street, Belmont Road, Bakers Road, Uxbridge Bus Station, Bakers Road, Belmont Road, Park Road, Swakeleys Roundabout, Swakeleys Road, Ickenham High Road, Ickenham Road, Ruislip High Street, Pembroke Road, Station Approach.

AUTHORISED STANDS, CURTAILMENT POINTS, & BLIND DESCRIPTIONS

Please note that only stands, curtailment points, & blind descriptions as detailed in this contractual document may be used.

RUISLIP STATION APPROACH, WEST SIDE

Private stand for three buses on west side of Ruislip Station Approach, commencing 25 metres south of Pembroke Road and extending 30 metres south.

Buses proceed from Station Approach (Ruislip) direct to stand, departing to Station Approach (Ruislip). Set down in Station Approach, at Stop Z1 (27858 - Ruislip Station <>>, Last Stop on LOR: 27858 - Ruislip Station <>>) and pick up in Station Approach, at Stop B (27862 - Ruislip Station <>>, First Stop on LOR: 27862 - Ruislip Station <>>).

AVAILABILITY: At any time.

OPERATING RESTRICTIONS: No more than 1 buses on Route U1 should be scheduled

to stand at any one time.

MEAL RELIEFS: No meal relief vehicles to stand at any time. FERRY VEHICLES: No ferry vehicles to park on stand at any time.

BLIND DISPLAY: Ruislip.

OTHER INFORMATION: LUL toilet facilities available 24 hours.

HILLINGDON HILL, UXBRIDGE ROAD (from Ruislip Station)

Public stand for one bus on south side of Uxbridge Road, commencing 43 metres west of Harlington Road and extending 12 metres east.

Buses proceed from Pield Heath Road via Harlington Road and Uxbridge Road to stand, departing via Uxbridge Road, Royal Lane and Pield Heath Road to Kingston Lane. Set down in Pield Heath Road, at Stop A (16381 - Colham Road, Last Stop on LOR: 16381 - Colham Road) and pick up in Kingston Lane, at Stop HD (BP761 - Kingston Lane / Pentecostal Church, First Stop on LOR: BP761 - Kingston Lane / Pentecostal Church).

AVAILABILITY: At any time.

OPERATING RESTRICTIONS: Unscheduled curtailments only.

MEAL RELIEFS: No meal relief vehicles to stand at any time. FERRY VEHICLES: No ferry vehicles to park on stand at any time.

BLIND DISPLAY: Hillingdon Hospital.

WEST DRAYTON STATION, NORTH SIDE

Private stand for one bus on north side of West Drayton Station Approach, commencing 70 metres east of the eastern kerbline of High Street Yiewsley.

Buses proceed from Station Approach direct to stand, departing via Station Approach and Turning Circle to Station Approach. Set down in Station Approach, at stop Z1 (BP3566 - West Drayton Station #, Last Stop on LOR: BP3566 - West Drayton Station #) and pick up in Station Approach, at Stop E (16394 - West Drayton Station #, First Stop on LOR: 16394 - West Drayton Station #).

AVAILABILITY: At any time.

OPERATING RESTRICTIONS: No more than 1 bus on Route U1 should be scheduled to

stand at any one time.

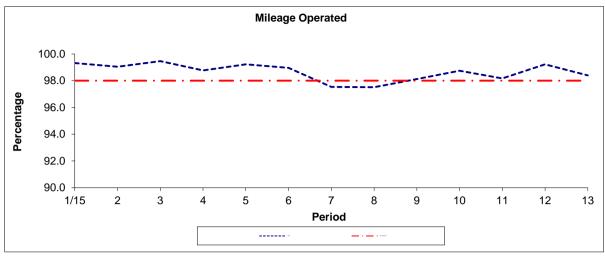
MEAL RELIEFS: No meal relief vehicles to stand at any time. FERRY VEHICLES: No ferry vehicles to park on stand at any time.

BLIND DISPLAY: West Drayton.

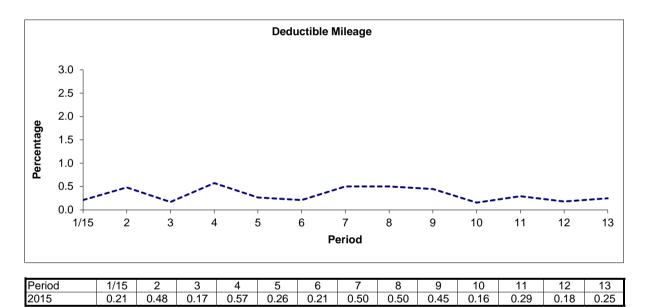
OTHER INFORMATION: Toilet facilities available (gentlemen only) 0630-2000

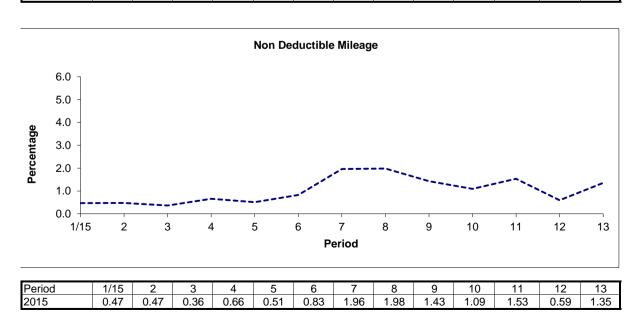
Mondays to Saturdays; 0810-1540 Sundays.

PART B - PERFORMANCE STATISTICS Route U1



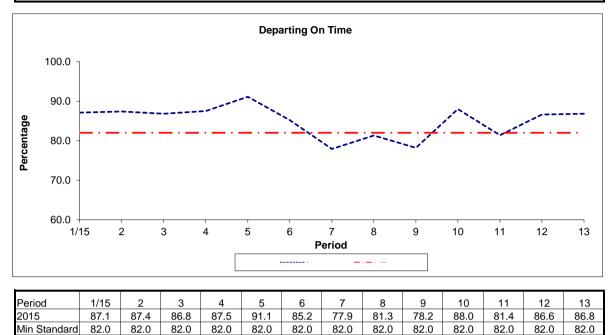
Period	1/15	2	3	4	5	6	7	8	9	10	11	12	13
2015	99.32	99.05	99.47	98.77	99.22	98.96	97.53	97.52	98.12	98.75	98.17	99.23	98.40
Min Standard	98.00	98.00	98.00	98.00	98.00	98.00	98.00	98.00	98.00	98.00	98.00	98.00	98.00

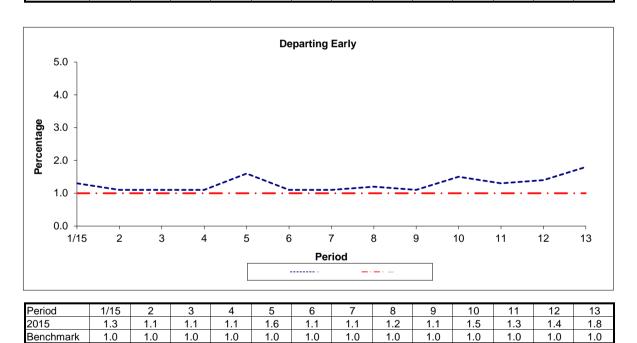




Note: Mileage is based on 4 weeks data

PART B - PERFORMANCE STATISTICS Route U1





Note: Reliability is actual performance under full iBus (4 weeks data).

Minimum Standards and Benchmarks are those applicable under the new contract.

ROUTE U1 - FULL IBUS RESULTS BY TIME OF DAY QUARTERS 1 TO 4 15/16 (01/04/15 - 31/03/16)

MONDAY - FRIDAY

	Expected	Observed	Observed	Linked Buses		Non Arrival / Not Linked		
Time Range	Buses	Buses	Buses (%)	(%)	On Time (%)	(%)	Early (%)	Late (%)
05:00 - 07:00	19,795.	19,385.	97.9	99.2	96.8	0.8	0.6	1.9
07:00 - 10:00	40,034.	39,630.	99.0	95.5	80.0	4.8	1.7	13.5
10:00 - 13:00	41,434.	40,997.	98.9	98.7	90.7	1.3	0.9	7.1
13:00 - 16:00	41,950.	40,715.	97.1	97.9	85.1	2.3	0.8	11.8
16:00 - 19:00	40,633.	39,239.	96.6	93.0	73.2	7.2	2.0	17.6
19:00 - 22:00	27,939.	28,512.	102.1	97.8	84.4	2.4	1.1	12.1
22:00 - 24:00	13,483.	13,656.	101.3	99.6	96.2	0.4	0.7	2.6
All	225,268.	222,134.	98.6	96.9	83.0	3.7	1.3	12.1
Locations								

SATURDAY

Time Range	Expected Buses	Observed Buses	Observed Buses (%)	Linked Buses (%)	On Time (%)	Non Arrival / Not Linked (%)	Early (%)	Late (%)
05:00 - 07:00	3,154.	3,157.	100.1	99.1	97.4	0.8	1.5	0.2
07:00 - 10:00	7,794.	7,797.	100.0	99.8	97.0	0.2	1.0	1.7
10:00 - 13:00	8,484.	8,388.	98.9	99.1	90.2	0.9	1.2	7.7
13:00 - 16:00	8,509.	8,507.	100.0	98.6	88.9	1.4	1.3	8.4
16:00 - 19:00	8,179.	8,178.	100.0	99.5	94.5	0.5	1.3	3.7
19:00 - 22:00	4,865.	4,805.	98.8	99.2	92.4	0.8	0.5	6.3
22:00 - 24:00	2,842.	2,871.	101.0	99.6	96.7	0.4	0.6	2.4
All Locations	43,827.	43,703.	99.7	99.3	92.5	0.8	1.1	5.6

SUNDAY AND BANK HOLIDAYS

	Expected	Observed	Observed	Linked Buses		Non Arrival / Not Linked		
Time Range	Buses	Buses	Buses (%)	(%)	On Time (%)	(%)	Early (%)	Late (%)
05:00 - 07:00	1,209.	1,248.	103.2	98.5	95.7	2.2	1.1	1.0
07:00 - 10:00	5,151.	5,126.	99.5	99.4	96.8	0.5	1.5	1.3
10:00 - 13:00	5,122.	5,001.	97.6	98.4	87.7	1.9	2.6	7.8
13:00 - 16:00	5,101.	5,129.	100.5	96.5	80.5	3.7	1.3	14.4
16:00 - 19:00	5,047.	5,091.	100.9	98.9	91.8	1.2	1.3	5.7
19:00 - 22:00	4,941.	4,928.	99.7	99.7	95.9	0.3	0.5	3.2
22:00 - 24:00	3,311.	3,315.	100.1	99.9	95.7	0.1	1.2	3.0
All	29,882.	29,838.	99.9	98.7	89.5	1.8	1.5	7.3
Locations								

ALL DAYS

	Expected	Observed	Observed	Linked Buses		Non Arrival / Not Linked		
Time Range	Buses	Buses	Buses (%)	(%)	On Time (%)	(%)	Early (%)	Late (%)
05:00 - 07:00	24,158.	23,790.	98.5	99.2	96.7	0.9	0.7	1.7
07:00 - 10:00	52,979.	52,553.	99.2	96.5	82.2	4.2	1.7	11.9
10:00 - 13:00	55,040.	54,386.	98.8	98.7	90.2	1.3	1.1	7.3
13:00 - 16:00	55,560.	54,351.	97.8	97.9	85.0	2.3	0.9	11.7
16:00 - 19:00	53,859.	52,508.	97.5	94.5	77.7	5.8	1.8	14.7
19:00 - 22:00	37,745.	38,245.	101.3	98.2	86.9	1.9	0.9	10.2
22:00 - 24:00	19,636.	19,842.	101.0	99.6	96.2	0.4	0.8	2.6
All	298,977.	295,675.	98.9	97.5	84.8	3.1	1.3	10.8
Locations								

Transport for London - QSI Points and Live Mileage List

v2.0 - Mileage directly imported from Caesar

TRANCHE 565

 Route
 U1

 Service change
 30087

 Date
 17/03/2012

Mileage Update

QSI Points are highlighted

		OUT DIRECTION		
Timing Point	Stop	Cara Nama		
Code	Number	S top Name	Metres	Miles
RUISSN	27862	R uislip S tation		
	15771	Brickwall Lane	130	0.08
	19214	Midcroft	225	0.14
	BP160	Church Avenue	561	0.35
	16289	S harps Lane	107	0.07
	16290	West Ruislip Station	497	0.31
	16292	Oak Avenue	409	0.25
IC K MC H	16356	Ickenham Pump	344	0.21
	29103	Ivy House Road	227	0.14
	16357	Wallasey Crescent	262	0.16
	16359	Thornhill Road	341	0.21
	16361	Breakspear Road South	405	0.25
	16364	R oker Park Avenue	446	0.28
SWKRSR	16365	Warren Road	389	0.24
	16367	Harefield Road	334	0.21
	16370	North Common Road	242	0.15
	16372	The Hermitage	583	0.36
UXBRSN	23061	Uxbridge S tation	764	0.47
	34836	Uxbridge High Street	282	0.18
	34774	Crown Walk	478	0.30
	35013	Vine S treet	383	0.24
	3153	St Andrews Church	434	0.27
	3151	Manor Waye	264	0.16
HILRTG	3147	The Greenway	434	0.27
	16374	Ivybridge Close	267	0.17
	16375	Brunel University	390	0.24
	BP760	Brunel University S ports Park	438	0.27
HILLHPR	16380	Hillingdon Hospital	257	0.16
	16381	Colham Road	208	0.13
	BP1934	Violet Avenue	534	0.33
FLNLAT	16386	Apple Tree Avenue	1009	0.63
	20477	Otterfield Road	471	0.29
	16389	Yiewsley Library	441	0.27
	16391	Yiewsley High Street	319	0.20
WDRASN	BP3566	West Drayton Station	322	0.20
		,		
		Total Route Mileage - Out Direction	13197	8.20
			Metres	Miles
			meacs	

		BACK DIRECTION		
Fiming Point Code	S top Number	S top Name	Metres	Miles
WDRASN	16394	West Drayton Station		
	16390	Yiewsley High Street	363	0.23
	R 0459	Yiewsley Library	367	0.23
	20478	Milburn Drive	394	0.24
FLNLAT	16387	Apple Tree Avenue	435	0.27
	BP1947	Violet Avenue	1053	0.65
	14113	Colham Road	355	0.22
HILLHPR	16379	Hillingdon Hospital	320	0.20
	BP761	Kingston Lane Pentecostal Church	438	0.27
	16376	Brunel University	462	0.29
HILRTG	3148	The Greenway	380	0.24
	3152	Manor Waye	444	0.28
	3228	S t Andrew's Church	321	0.20
	BP1609	Civic Centre	285	0.18
	34773	Crown Walk	661	0.41
	BP3290	Belmont Road	677	0.42
UXBRSN	23062	Uxbridge S tation	170	0.11
	16371	The Hermitage	759	0.47
	16369	North Common Road	523	0.32
	16368	Harefield Road	226	0.14
SWKRSR	16366	Warren Road	437	0.27
	16363	Roker Park Avenue	237	0.15
	16362	Breakspear Road South	573	0.36
	16360	Thornhill Road	444	0.28
	16358	Wallasey Crescent	243	0.15
	29102	Rectory Way	266	0.17
ICKMCH	14861	Austins Lane	369	0.23
	16293	Oak Avenue	257	0.16
	16291	West Ruislip Station	420	0.26
	36861	Sharps Lane	377	0.23
	16355	Church Avenue	198	0.12
	15769	Midcroft	575	0.36
	15770	Brickwall Lane	136	0.08
RUISSN	27858	Ruislip Station	196	0.12
		Total Route Mileage - Back Direction	13361	8.30