# 7. Service Specification

Route: 297 & N297 Contract Reference: QC50401

This Service Specification forms section 7 of the ITT and should be read in conjunction with the ITT document, Version 1 dated 29 September 2011.

You are formally invited to tender for the provision of the bus service detailed below and in accordance with this Service Specification. Tenderers must ensure that a Compliant Tender is submitted and this will only be considered for evaluation if all parts of the Tender documents, as set out in section 11, have been received by the Corporation by the Date of Tender. The Tender must be fully completed in the required format, in accordance with the Instructions to Tenderers. A Compliant Tender must comply fully with the requirements of the Framework Agreement; adhere to the requirements of the Service Specification; and reflect the price of operating the Services with new vehicles.

Terminus Points	Willesden and Ealing Broadway, Haven Green
Contract Basis	Incentivised
Commencement Date	5 <sup>th</sup> December 2015
Vehicle Type	87 capacity, dual door, double deck buses
<b>Current Maximum Approved</b>	10.1 metres long and 2.55 metres wide
Dimensions	
New Vehicles Mandatory	Yes
Hybrid Price Required	Yes
Sponsored Route	No
Advertising Rights	Operator
Minimum Performance Standard	Average Excess Wait Time - No more than 1.10
- Route No. 297	minutes
Extension Threshold	Average Excess Wait Time Threshold - 0.95 minutes
- Route No. 297	
Minimum Operated Mileage	No less than 98.00%
Standard - Route No. 297	
Departing On Time	Departing on Time - No less than 90.00%
- Route No. N297	
Minimum Operated Mileage	No less than 99.00%
Standard - Route No. N297	

The Date of Tender for this ITT is: No later than 12 Noon on Monday 2nd February 2015

Tenderers should refer to section 3 of Part A for the Service Specification Explanatory Notes and Appendix B of section 5 for the Example Service Specification of the ITT document.

# **SERVICE SPECIFICATION**

- 1) SERVICE SPEC ROUTE SPECIFICATION INFORMATION
- 2) NOTES
- 3) SCHEDULE REQUIREMENTS & PINCHPOINTS
- 4) OPERATIONAL CONSIDERATIONS
- 5) ROUTE RECORD, CURRENT PERFORMANCE, QSI BY TIME OF DAY, IBUS MILEAGE & QSI POINTS

# 2) NOTES

# **Proposed Changes:**

At this time, no changes are proposed to the existing service for introduction prior to the commencement of the new Route Agreement for Route No. 297 & N297.

Tenderers should note that the following alterations (subject to consultation) are proposed as part of this Service Specification for introduction with the new Route Agreement:

- Route No. 297 & N297 is specified to terminate at Willesden Bus Garage, but will not stand in the bus garage. Tenderers should assume that a suitable stand will be made available within 5 minutes running time (in each direction) of this location.
- The designation Route No. N297 is used for contractual purposes only. This service will be marketed as Route No. 297. This includes all publicity, including destination blind displays.
- Tenderers must identify the cost of the Nightly element of this service separately.

Tenderers are also encouraged to offer two axle vehicles with a longer wheelbase and increased capacity, subject to route constraints. Tenders offering such vehicles will be welcomed and carefully considered by the Corporation. Triaxle vehicles are not being considered by the Corporation at this time.

Tenderers should note that if they are supplying an alternative price based on using existing vehicles, these must be refurbished in line with the revised specification dated 1st March 2014. This applies to all contracts awarded from Tranche 471 onwards.

### Operators should provide the following prices:

- 1. Annual diesel price based on minimum 5 year contract.
- 2. Annual hybrid price based on minimum 5 year contract.
- 3. Annual hybrid price with upfront payment of capital difference between diesel and hybrid for 5 year contract.

Cash Free Boarding was extended throughout London from 6th July 2014. Submitted tender prices should fully reflect the cost saving accrued from this change. Tenderers should also indicate the approximate additional cost if cash fares were still to be accepted.

Full iBus Monitoring was introduced on all night routes with effect from 1 April 2014.

Tenderers are therefore advised that on contracts where there is a night service both the day and night elements will be incentivised from the commencement of the Route Agreement in accordance with clause 46 of Annex B Terms and Conditions, using the Minimum Performance Standard(s) specified in Part 1 of the ITT.

# 3) SCHEDULE REQUIREMENTS & PINCHPOINTS

# 3.1) MONDAY TO FRIDAY SCHEDULE REQUIREMENTS & PINCHPOINTS

Willesden, Pou	nd Lane to Eali	ng	Ealing Broadwa	ıy, Haven Gree	n, Stop C to			
Broadway, Hav	en Green, Stop	X1	Willesden High Road, Meyrick Road					
First departure	no later than C	)505.	First departure	no later than 0	500.			
0500 - 0605	Every 15 minu	ıtes	0455 - 0600	Every 15 minu	ıtes			
0606 - 1945	Every 10 minu	ıtes	0601 - 1930	Every 10 minutes				
1946 - 0005	Every 12 minu	ıtes	1931 - 0015	Every 12 minutes				
Last departure	no earlier than	2400.	Last departure no earlier than 0010.					
<b>Pinchpoints</b>								
Perivale	0700 - 0900	10 minutes		0705 - 0905	10 minutes			
Station	1500 - 1630	10 minutes	Park Station	1505 - 1635	10 minutes			

# 3.2) SATURDAY AND GOOD FRIDAY SCHEDULE REQUIREMENTS & PINCHPOINTS

Willesden, Pou	nd Lane to Eali	ng	Ealing Broadwa	y, Haven Gree	n, Stop C to			
Broadway, Hav	en Green, Stop	X1	Willesden High Road, Meyrick Road					
First departure	no later than C	505.	First departure	no later than 0	500.			
0500 - 0805	Every 20 minu	ıtes	0455 - 0800	Every 20 minu	ıtes			
0806 - 0835	Every 15 minu	ıtes	0801 - 0830	Every 15 minutes				
0836 - 1835	Every 10 minu	ıtes	0831 - 1830	Every 10 minu	ıtes			
1836 - 0005	Every 12 minu	ıtes	1831 - 0015	Every 12 minutes				
Last departure	no earlier than	2400.	Last departure no earlier than 0010.					
Pinchpoints								
Perivale	0905 - 1105	10 minutes		0905 - 1105   10 minu				
Station			Park Station					

# 3.3) SUNDAY AND PUBLIC HOLIDAYS (EXCEPT GOOD FRIDAY AND CHRISTMAS DAY) SCHEDULE REQUIREMENTS & PINCHPOINTS

Willesden, Pou	nd Lane to Eali	ng	Ealing Broadwa	y, Haven Gree	n, Stop C to			
Broadway, Hav	en Green, Stop	X1	Willesden High Road, Meyrick Road					
First departure	no later than C	615.	First departure	no later than 0	600.			
0610 - 0645	Every 30 minu	ıtes	0555 - 0630	Every 30 minu	utes			
0646 - 0805	Every 20 minu	ıtes	0631 - 0810	Every 20 minutes				
0806 - 0905	Every 15 minu	ıtes	0811 - 0855	Every 15 minu	utes			
0906 - 0005	Every 12 minu	ıtes	0856 - 0015	Every 12 minutes				
Last departure	no earlier than	2400.	Last departure	no earlier than	0010.			
<b>Pinchpoints</b>								
Perivale	1005 - 1205	12 minutes	Wembley	1005 - 1205	12 minutes			
Station			Park Station					

Tenderers must identify the cost of the Boxing Day element of this service separately.

# 3.5) SUNDAY NIGHTS/MONDAY MORNINGS TO FRIDAY NIGHTS/SATURDAYS MORNINGS

Willesden, Pou	nd Lane to Ealing Broadway,	Ealing Broadway, Haven Green, Stop C to						
Haven Green,	Stop X1	Willesden High Road, Meyrick Road						
First departure	no later than 0015.	First departure no later than 0030.						
0010 - 0450	Every 30 minutes	0025 - 0435   Every 30 minutes						
Last departure	no earlier than 0445.	Last departure no earlier than 0430.						

Tenderers must identify the cost of the Nightly element of this service separately.

# 3.6) SATURDAYS NIGHTS/SUNDAYS MORNINGS

Willesden, Pou	nd Lane to Ealing Broadway,	Ealing Broady	vay, Haven Green, Stop C to			
Haven Green,	Stop X1	Willesden High Road, Meyrick Road				
First departure	no later than 0015.	First departure no later than 0030.				
0010 - 0550	Every 30 minutes	0025 - 0535   Every 30 minutes				
Last departure	no earlier than 0545.	Last departur	e no earlier than 0530.			

Tenderers must identify the cost of the Nightly element of this service separately.

# 4) OPERATIONAL CONSIDERATIONS

- 4.1) Route No. 297 should interwork with Route No. N297 to form a seamless 24 hour service.
- 4.2) Route No. 297 & N297 can suffer from unpredictable traffic delays in the Wembley and Ealing Road areas.
- 4.3) Route No. 297 & N297 is specified to terminate at Willesden bus Garage, but will not stand in the bus garage. Tenderers should assume that a suitable stand will be made available within 5 minutes running time (in each direction) of this location.
- 4.4) The new developments in the Alperton area; Residential units at 243 Ealing Road (currently under construction) and Re-development of Minavil House (opposite Alperton bus garage) are expected to generate additional journeys on the route. The existing spare capacity available on this part of the route is considered sufficient to accommodate these at all times.
- 4.5) Alperton and Wembley have been identified as areas for additional planned development. It is expected that significant development will continue in Wembley for the next 10-15 years. It is not expected that additional capacity will be required.
- 4.6) The proposed night tube project may impact on the night bus network. A review is currently being undertaken and the successful Tenderer will be kept up to date about the potential implications of the night tube project on this route.

# 5) ROUTE RECORD, CURRENT PERFORMANCE, QSI BY TIME OF DAY, IBUS MILEAGE & QSI POINTS

- 5.1) ROUTE RECORD
  As per Busnet printout.
- 5.2) CURRENT PERFORMANCE As per current print out.
- 5.3) QSI BY TIME OF DAY As per current print out.
- 5.4) IBUS MILEAGE & QSI POINTS As per current print out.

# **LONDON BUSES - ROUTE DESCRIPTION**

ROUTE 297: Willesden Bus Garage - Ealing Broadway Station (24 hour service)

Date of Structural Change: 5 December 2015.

Date of Service Change: 5 December 2015.

Reason for Issue: New tender.

# STREETS TRAVERSED

Towards Ealing Broadway Station: Pound Lane, Willesden High Road, Church End Roundabout, Neasden Lane, Dudden Hill Lane Roundabout, Neasden Underpass, Hazelwood Court, Neasden Lane North, Blackbird Hill, Forty Lane, Bridge Road, Wembley Park Drive, Park Lane, Wembley High Road, Ealing Road, Glacier Way, Athlon Road, Manor Farm Road, Bilton Road, Horsenden Lane South, Teignmouth Gardens, Argyle Road, Cleveland Road, Castlebar Hill, Castlebar Road, Haven Green (North Side), Haven Green (East Side).

<u>Towards Willesden Bus Garage:</u> Haven Green (East Side), Haven Green (Diagonal), Castlebar Road, Castlebar Hill, Cleveland Road, Argyle Road, Teignmouth Gardens, Horsenden Lane South, Bilton Road, Manor Farm Road, Athlon Road, Glacier Way, Ealing Road, Wembley High Road, Park Lane, Wembley Park Drive, Bridge Road, Forty Lane, Blackbird Hill, Neasden Lane North, Neasden Underpass, Dudden Hill Lane Roundabout, Neasden Lane, Birse Crescent, Dudden Hill Lane Roundabout, Neasden Lane, Church End Roundabout, Willesden High Road.

# **AUTHORISED STANDS, CURTAILMENT POINTS, & BLIND DESCRIPTIONS**

Please note that only stands, curtailment points, & blind descriptions as detailed in this contractual document may be used.

#### WILLESDEN, ROUNDWOOD PARK

Public stand in slip road off Harlesden Road, opposite Hersant Close.

Buses proceed from Willesden High Road via Pound Lane, Robson Avenue and Harlesden Road to stand, departing via Harlesden Road and Robson Avenue to Pound Lane. Set down in Willesden High Road, at stop WT (2959 - Meyrick Road, Last Stop on LOR: 2959 - Meyrick Road) and pick up in Pound Lane, at stop WX (34186 - Pound Lane / Willesden Bus Garage, First Stop on LOR: 34186 - Pound Lane / Willesden Bus Garage).

AVAILABILITY: At any time.

OPERATING RESTRICTIONS: No more than 2 buses on Route 297 should be scheduled

to stand at any one time.

MEAL RELIEFS: No meal relief vehicles to stand at any time. FERRY VEHICLES: No ferry vehicles to park on stand at any time.

BLIND DISPLAY: Willesden, Bus Garage.

#### **NEASDEN SHOPPING CENTRE**

Public stand on south side of Neasden Lane, commencing at party wall of 253/255 and extending 17 metres south-eastwards.

# From Ealing Broadway Station.

Buses proceed from Neasden Lane direct to stand, departing via Neasden Lane, Birse Crescent and Dudden Hill Lane Roundabout to Neasden Underpass. Set down in Neasden Lane, at Stop FF (34870 - Neasden Shopping Centre / Birse Crescent, Last Stop on LOR: 34870 - Neasden Shopping Centre / Birse Crescent) and pick up in Neasden Underpass, at Stop EE (34756 - Neasden Underpass, First Stop on LOR: 34756 - Neasden Underpass).

#### From Willesden Bus Garage.

Buses proceed from Neasden Lane (South) via Dudden Hill Lane Roundabout and Neasden Lane to stand, departing to Neasden Lane. Set down in Neasden Lane, at Stop CC (18908 - Prout Grove, Last Stop on LOR: 18908 - Prout Grove) and pick up in Neasden Lane, at Stop FF (34870 - Neasden Shopping Centre / Birse Crescent, First Stop on LOR: 34870 - Neasden Shopping Centre / Birse Crescent).

AVAILABILITY: At any time.

OPERATING RESTRICTIONS: Unscheduled curtailments only.

MEAL RELIEFS: No meal relief vehicles to stand at any time. FERRY VEHICLES: No ferry vehicles to park on stand at any time.

BLIND DISPLAY: Neasden, Shopping Centre.

### WEMBLEY, BRENT TOWN HALL (from EALING BROADWAY STATION)

Buses proceed from Forty Lane via The Paddocks, Salmon Street (Roundabout) and The Paddocks departing to Forty Lane. Set down in Forty Lane, at Stop BA (16102 - Brent Town Hall, Last Stop on LOR: 16102 - Brent Town Hall) and pick up in Forty Lane, at Stop S (16103 - Brent Town Hall, First Stop on LOR: 16103 - Brent Town Hall).

AVAILABILITY: At any time.

OPERATING RESTRICTIONS: Turning Point Only - Buses must not stand

BLIND DISPLAY: Brent Town Hall.

# **WEMBLEY PARK STATION (from Willesden Bus Garage)**

Buses proceed from Wembley Park Drive departing to Wembley Park Drive. Set down in Wembley Park Drive, at Stop O (20993 - Wembley Park Station <>>, Last Stop on LOR: 20993 - Wembley Park Station <>>) and pick up in Wembley Park Drive, at Stop J (20994 - Empire Way, First Stop on LOR: 20994 - Empire Way).

AVAILABILITY: At any time.

OPERATING RESTRICTIONS: Turning Point Only - Buses must not stand

BLIND DISPLAY: Wembley Park.

# WEMBLEY CENTRAL STATION (from Willesden Bus Garage)

Buses proceed from Wembley High Road via Ealing Road, Montrose Crescent, Station Grove and Union Road departing to Ealing Road. Set down in Wembley High Road, at Stop CT (R0268 - Wembley Central Station <> #, Last Stop on LOR: R0268 - Wembley Central Station <> #) and pick up in Ealing Road, at Stop CV (4590 - High Road Wembley, First Stop on LOR: 4590 - High Road Wembley).

AVAILABILITY: At any time.

OPERATING RESTRICTIONS: Turning Point Only - Buses must not stand

BLIND DISPLAY: Wembley Central.

#### **ALPERTON, SAINSBURY'S**

Public stand for two buses on the south side of Glacier Way, commencing 40 metres from lamp standard 10 extending 25 metres east.

#### From Ealing Broadway Station.

Buses proceed from Glacier Way direct to stand, departing via Glacier Way, Ealing Road, Bridgewater Road and Ealing Road to Glacier Way. Set down in Glacier Way, at Stop K (CW61 - Alperton Sainsbury's, Last Stop on LOR: CW61 - Alperton Sainsbury's) and pick up in Glacier Way, at Stop L (BP043 - Athlon Road, First Stop on LOR: BP043 - Athlon Road).

# From Willesden Bus Garage.

Buses proceed from Glacier Way direct to stand, departing to Glacier Way. Set down in Glacier Way, at Stop L (BP043 - Athlon Road, Last Stop on LOR: BP043 - Athlon Road) and pick up in Glacier Way, at Stop K (CW61 - Alperton Sainsbury's, First Stop on LOR: CW61 - Alperton Sainsbury's).

AVAILABILITY: At any time.

OPERATING RESTRICTIONS: Unscheduled curtailments only.

MEAL RELIEFS: No meal relief vehicles to stand at any time. FERRY VEHICLES: No ferry vehicles to park on stand at any time.

BLIND DISPLAY: Alperton, Sainsbury's.

#### **PERIVALE STATION**

Buses proceed out of service from Horsenden Lane South. Set down in Horsenden Lane South, at stop PF (37250 - Perivale Station <>, Last Stop on LOR: 37250 - Perivale Station <>).

AVAILABILITY: At any time.

OPERATING RESTRICTIONS: Unscheduled curtailments only

BLIND DISPLAY: Perivale Station.

# **EALING, SCOTCH COMMON (from Willesden Bus Garage)**

Public stand for one bus on south side of Scotch Common, commencing 42 metres east of Argyle Road and extending 20 metres east.

Buses proceed from Argyle Road via Scotch Common, Circumnavigate Roundabout At Junction With Kent Gardens and Scotch Common to stand, departing via Scotch Common to Argyle Road. Set down in Argyle Road, at Stop AB (15681 - Scotch Common, Last Stop on LOR: 15681 - Scotch Common) and pick up in Argyle Road, at Stop AH (20388 - Scotch Common, First Stop on LOR: 20388 - Scotch Common).

AVAILABILITY: At any time.

OPERATING RESTRICTIONS: Unscheduled curtailments only.

MEAL RELIEFS: No meal relief vehicles to stand at any time. FERRY VEHICLES: No ferry vehicles to park on stand at any time.

BLIND DISPLAY: West Ealing, Scotch Common.

#### EALING BROADWAY, HAVEN GREEN, STAND Z3/Z4

Public stand for 5 buses at Stops Z3 and Z4 on south side of Haven Green (diagonal) commencing 11 metres west of lamp standard No. 37S8 and extending 49 metres east. Buses proceed from Haven Green (East Side) via Haven Green (Diagonal) to stand, departing via Haven Green (Diagonal) and Haven Green (North Side) to Haven Green (East Side). Set down in Haven Green (east Side), at Alighting Point X1 (BP996 - Ealing Broadway Station <> #, Last Stop on LOR: BP996 - Ealing Broadway Station <> #, First Stop on LOR: CW26 - Ealing Broadway Station <> #, First Stop on LOR: CW26 - Ealing Broadway Station <> #).

AVAILABILITY: At any time.

OPERATING RESTRICTIONS: No more than 2 buses on Route 297 should be scheduled

to stand at any one time.

MEAL RELIEFS: No meal relief vehicles to stand at any time. FERRY VEHICLES: No ferry vehicles to park on stand at any time.

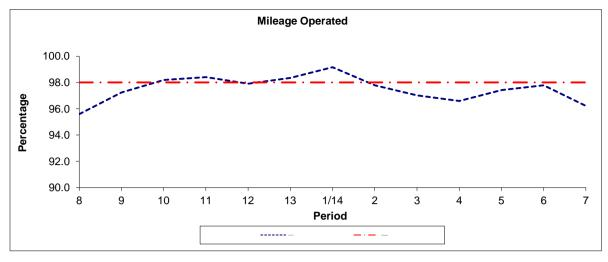
BLIND DISPLAY: Ealing Broadway.

OTHER INFORMATION: Toilet facilities available in Ealing Broadway Station

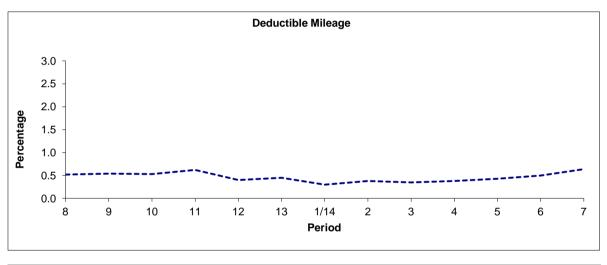
0600-2200 daily.

# PART B - PERFORMANCE STATISTICS

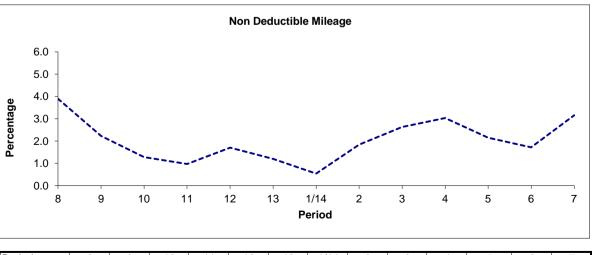
# Route 297



Period	8	9	10	11	12	13	1/14	2	3	4	5	6	7
2013/2014	95.59	97.23	98.19	98.41	97.90	98.35	99.16	97.78	97.02	96.59	97.42	97.78	96.21
Min Standard	98.00	98.00	98.00	98.00	98.00	98.00	98.00	98.00	98.00	98.00	98.00	98.00	98.00



Period	8	9	10	11	12	13	1/14	2	3	4	5	6	7
2013/2014	0.52	0.54	0.53	0.62	0.40	0.45	0.30	0.38	0.35	0.38	0.43	0.50	0.64

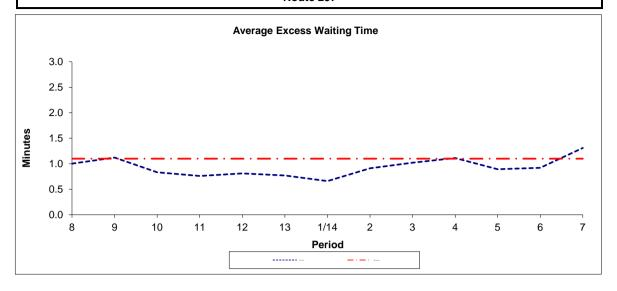


Period	8	9	10	11	12	13	1/14	2	3	4	5	6	7
2013/2014	3.89	2.23	1.28	0.97	1.70	1.20	0.54	1.84	2.63	3.03	2.15	1.72	3.15

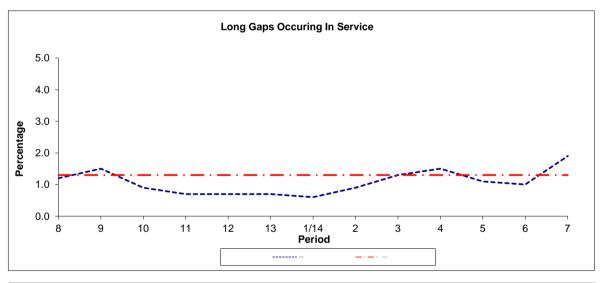
Note: Mileage is based on 4 weeks data



#### Route 297



Period	8	9	10	11	12	13	1/14	2	3	4	5	6	7
2013-2014	1.00	1.12	0.83	0.76	0.81	0.77	0.66	0.91	1.02	1.11	0.89	0.92	1.31
Min Standard	1.10	1.10	1.10	1.10	1.10	1.10	1.10	1.10	1.10	1.10	1.10	1.10	1.10

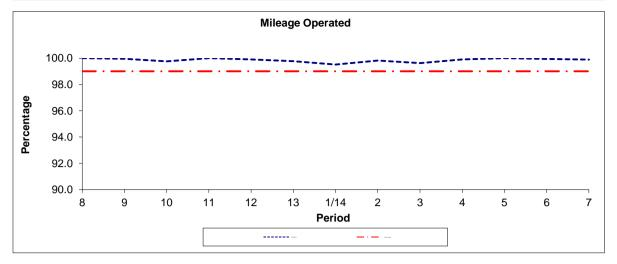


Period	8	9	10	11	12	13	1/14	2	3	4	5	6	7
2013-2014	1.2	1.5	0.9	0.7	0.7	0.7	0.6	0.9	1.3	1.5	1.1	1.0	1.9
Benchmark	1.3	1.3	1.3	1.3	1.3	1.3	1.3	1.3	1.3	1.3	1.3	1.3	1.3

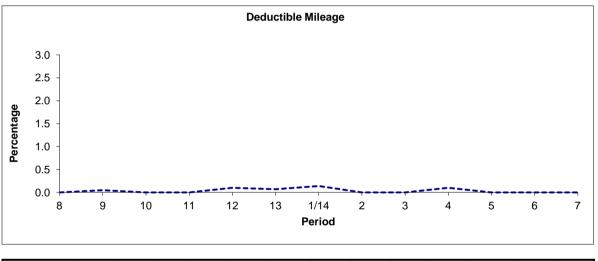
Note: Reliability is actual performance under full iBus (4 weeks data).

Minimum Standards and Benchmarks are those applicable under the new contract.

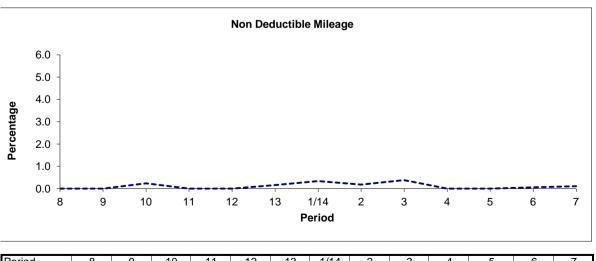
# PART B - PERFORMANCE STATISTICS Route N297



Period	8	9	10	11	12	13	1/14	2	3	4	5	6	7
2013/2014	100.00	99.95	99.76	100.00	99.90	99.77	99.52	99.82	99.62	99.90	100.00	99.94	99.89
Min Standard	99.00	99.00	99.00	99.00	99.00	99.00	99.00	99.00	99.00	99.00	99.00	99.00	99.00



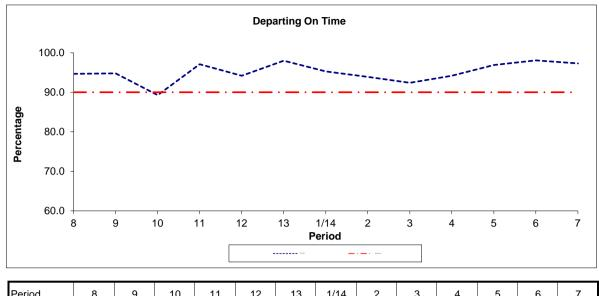
Period	8	9	10	11	12	13	1/14	2	3	4	5	6	7
2013/2014	0.00	0.05	0.00	0.00	0.10	0.07	0.14	0.00	0.00	0.10	0.00	0.00	0.00

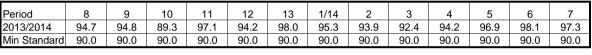


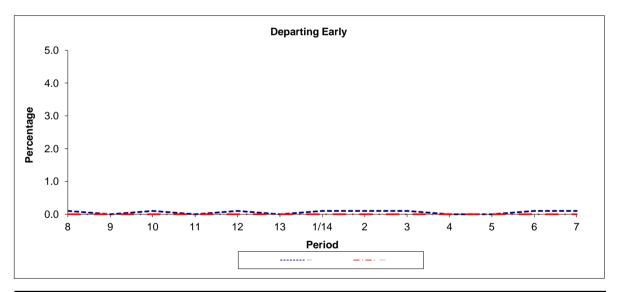
Period	8	9	10	11	12	13	1/14	2	3	4	5	6	7
2013/2014	0.00	0.00	0.24	0.00	0.00	0.16	0.34	0.18	0.38	0.00	0.00	0.06	0.11

Note: Mileage is based on 4 weeks data









Period	8	9	10	11	12	13	1/14	2	3	4	5	6	7
2013/2014	0.1	0.0	0.1	0.0	0.1	0.0	0.1	0.1	0.1	0.0	0.0	0.1	0.1
Benchmark	0.0	0.0	0.0	0.0	0.0	0.0	0.0	0.0	0.0	0.0	0.0	0.0	0.0

Note: Reliability is actual performance under full iBus (4 weeks data).

Minimum Standards and Benchmarks are those applicable under the new contract.

# ROUTE 297 - FULL IBUS RESULTS BY TIME OF DAY QUARTER 3 13/14 TO QUARTER 2 14/15 (14/09/13- 12/09/14)

#### MONDAY - FRIDAY

Time Period	Expected Buses	On AVL (%)		Excess Waiting Time (EWT) (mins)		Probability of Waiting < 10 mins (%)	Probability of Waiting 10-20 mins (%)	Probability of Waiting 20-30 mins (%)	Probability of Waiting > 30 mins (%)	Long Gaps (%)	Maximum Gap (mins)
0500 - 0700	26,695.	100.2	6.63	0.37	7.00	78.2	21.3	0.4	0.0	0.0	38
0700 - 1000	60,184.	99.7	5.10	0.65	5.75	85.4	13.9	0.6	0.1	0.6	65
1000 - 1300	60,204.	99.1	4.99	0.62	5.61	86.6	13.1	0.3	0.0	0.3	45
1300 - 1600	60,037.	97.5	5.02	0.83	5.85	83.7	15.5	0.7	0.1	0.8	65
1600 - 1900	60,668.	93.7	5.00	1.66	6.67	77.1	20.1	2.4	0.4	2.8	60
1900 - 2200	56,619.	99.1	5.27	1.11	6.37	79.6	18.8	1.4	0.2	1.5	54
2200 - 2400	33,032.	99.6	5.95	1.14	7.09	74.5	23.5	1.9	0.2	0.8	51
Summary	357,439.	98.1	5.14	0.99	6.13	81.9	16.8	1.2	0.2	1.2	65

#### SATURDAY

Time Period	Expected Buses	On AVL (%)		Excess Waiting Time (EWT) (mins)		Probability of Waiting < 10 mins (%)	Probability of Waiting 10-20 mins (%)	Probability of Waiting 20-30 mins (%)	Probability of Waiting > 30 mins (%)	Long Gaps (%)	Maximum Gap (mins)
0500 - 0700	3,542.	98.2	10.00	0.43	10.43	51.6	40.3	7.4	0.7	0.1	48
0700 - 1000	8,685.	101.2	7.71	0.69	8.40	68.9	26.7	4.0	0.3	0.2	46
1000 - 1300	12,612.	97.3	5.14	0.66	5.79	85.0	14.4	0.5	0.1	0.5	41
1300 - 1600	12,576.	95.1	5.00	1.28	6.28	80.3	17.5	1.8	0.3	2.1	57
1600 - 1900	12,762.	98.9	5.00	1.22	6.21	81.4	16.7	1.5	0.3	1.8	55
1900 - 2200	11,310.	98.4	5.76	0.84	6.60	77.6	21.1	1.1	0.2	0.7	56
2200 - 2400	6,993.	98.6	5.94	1.02	6.96	75.4	22.1	1.7	0.7	1.4	54
Summary	68,480.	98.0	5.63	0.97	6.60	78.9	19.0	1.8	0.3	1.2	57

#### **SUNDAY AND BANK HOLIDAYS**

Time Period	Expected Buses	On AVL (%)		Excess Waiting Time (EWT) (mins)		Probability of Waiting < 10 mins (%)	Probability of Waiting 10-20 mins (%)	Probability of Waiting 20-30 mins (%)	Probability of Waiting > 30 mins (%)	Long Gaps (%)	Maximum Gap (mins)
0500 - 0700	1,341.	100.1	14.19	0.40	14.58	52.8	26.1	17.3	3.8	5.6	64
0700 - 1000	8,089.	98.4	8.34	0.65	8.99	63.7	32.4	3.8	0.2	0.1	57
1000 - 1300	11,383.	100.3	6.08	0.58	6.66	77.4	21.4	1.0	0.1	0.3	38
1300 - 1600	11,597.	97.8	6.00	0.94	6.94	75.4	22.7	1.8	0.2	0.7	40
1600 - 1900	11,851.	101.0	5.87	0.64	6.51	78.9	20.2	0.8	0.2	0.5	54
1900 - 2200	11,920.	98.9	5.84	0.55	6.39	79.5	19.9	0.6	0.0	0.2	57
2200 - 2400	7,529.	100.5	5.94	0.77	6.72	77.8	20.7	1.0	0.4	0.8	51
Summary	63,710.	99.5	6.27	0.69	6.97	76.0	22.2	1.5	0.2	0.5	64

#### **ALL DAYS**

Time Period	Expected Buses	On AVL (%)		Excess Waiting Time (EWT) (mins)		Probability of Waiting < 10 mins (%)	Probability of Waiting 10-20 mins (%)	Probability of Waiting 20-30 mins (%)	Probability of Waiting > 30 mins (%)	Long Gaps (%)	Maximum Gap (mins)
0500 - 0700	31,578.	100.0	7.30	0.38	7.68	74.2	23.6	1.9	0.2	0.2	64
0700 - 1000	76,958.	99.7	5.48	0.65	6.13	83.0	15.9	1.0	0.1	0.6	65
1000 - 1300	84,199.	99.0	5.14	0.62	5.76	85.3	14.3	0.4	0.0	0.3	45
1300 - 1600	84,210.	97.2	5.12	0.91	6.03	82.3	16.5	1.0	0.1	1.0	65
1600 - 1900	85,281.	95.5	5.09	1.52	6.60	77.7	19.7	2.2	0.4	2.5	60
1900 - 2200	79,849.	99.0	5.39	1.01	6.40	79.4	19.2	1.2	0.2	1.2	57
2200 - 2400	47,554.	99.6	5.95	1.08	7.02	75.0	22.9	1.7	0.3	0.9	54
Summary	489,629.	98.3	5.31	0.96	6.27	81.0	17.6	1.3	0.2	1.2	65

# ROUTE N297 - FULL IBUS RESULTS BY TIME OF DAY QUARTER 3 13/14 TO QUARTER 2 14/15 (14/09/13- 12/09/14)

#### MONDAY - FRIDAY

Time Period	Expected Buses	On AVL (%)	Linked (%)	Departing On Time (%)	Non Arrival / Not Linked (%)	Departing 8 - 2.5 mins Early (%)	Departing 5 - 15 mins Late (%)
0000 - 0500	30,869.	100.0	99.7	98.3	0.4	0.1	1.2
Summary	30,869.	100.0	99.7	98.3	0.4	0.1	1.2

#### SATURDAY

Time Period	Expected Buses	On AVL (%)	Linked (%)	Departing On Time (%)	Non Arrival / Not Linked (%)	Departing 8 - 2.5 mins Early (%)	Departing 5 - 15 mins Late (%)
0000 - 0500	6,548.	100.0	99.6	92.9	0.6	0.0	6.5
Summary	6,548.	100.0	99.6	92.9	0.6	0.0	6.5

#### **SUNDAY AND BANK HOLIDAYS**

Time Period	Expected Buses	On AVL (%)	Linked (%)	Departing On Time (%)	Non Arrival / Not Linked (%)	Departing 8 - 2.5 mins Early (%)	Departing 5 - 15 mins Late (%)
0000 - 0500	6,916.	99.6	98.5	90.4	2.3	0.1	7.2
Summary	6,916.	99.6	98.5	90.4	2.3	0.1	7.2

# ALL DAYS

Time Period	Expected Buses	On AVL (%)	Linked (%)	Departing On Time (%)	Non Arrival / Not Linked (%)	Departing 8 - 2.5 mins Early (%)	Departing 5 - 15 mins Late (%)
0000 - 0500	44,333.	100.0	99.5	95.2	0.9	0.1	3.9
Summary	44,333.	100.0	99.5	95.2	0.9	0.1	3.9

v2.0 - Mileage directly imported from Caesar

TRANCHE 504

Route 297

Service change 36369 Date 01/03/2014

26519

37248

37251

37249

BP4201

37004

15678

15681

15683

15684

15686

BP045

BP047

BP996

PERISN

RSREAR

EALBHX1

Passon for Issue

0.12

0.26

0.23

0.23

0.18

0.28

0.11

0.38

0.24

0.31

0.22

0.19

0.20

0.33

0.21

9.34 Miles

416

376

288

449

173

614

381

505

354

307

329

534

336

15036

Mileage update

Date 01/03/20	14		Reaso	on for Issue
QSI Points ar	e highlight	ed.		
	_	OUT DIRECTION		
Timing Point Code	Stop Number	Stop Name	Metres	Miles
WILLPL	34186	Pound Lane / Willesden Bus Garage	Wioti 63	Willios
WILLI L	6030	Beaconsfield Road	325	0.20
	6029	Willesden Magistrates Court	190	0.12
	18904	Wharton Close	431	0.12
	18906	Neasden Station	378	0.23
	18908	Prout Grove	241	0.15
NEASNU	34756	Neasden Underpass	325	0.20
	34786	Aylesbury Street	595	0.37
	34787	Quainton Street	257	0.16
	28647	Blackbird Hill	257	0.16
KNBYBC	9370	Blackbird Cross	287	0.18
	16103	Brent Town Hall	650	0.40
WMPKSN	20993	Wembley Park Station	482	0.30
	20995	Empire Way	288	0.18
	18644	Manor Drive	237	0.15
	R0402	Wembley Hill Road	307	0.19
	25180	Dagmar Avenue	311	0.19
	R0267	Wembley High Road	390	0.24
WEMBCS	R0268	Wembley Central Station	456	0.28
	1256	Chaplin Road	213	0.13
	36879	Lyon Park Avenue	180	0.11
	15947	Eagle Road	294	0.18
	33948	Stanley Avenue	346	0.21
ALPNSN	15950	Alperton Station	360	0.22
ALPNSY	BP043	Athlon Road	557	0.35
	BP1624	Manor Farm Road	472	0.29
	26523	Brooklands Drive	176	0.11
	26521	Lee Road	400	0.25

Aintree Road

Jubilee Road

Perivale Library

Dawlish Avenue

Teignmouth Gardens

Perivale Lane

Ruislip Road East

Scotch Common

Hollingbourne Gardens

Kent Gardens

The Knoll

Charlbury Grove

Eaton Rise

Ealing Broadway Station

Total Route Mileage - Out Direction

BACK DIRECTION					
Fiming Point Code	Stop Number	Stop Name	Metres	Miles	
EALBHGC	CW26	Ealing Broadway Station			
	BP046	Eaton Rise	426	0.26	
	BP044	Amherst Road	263	0.16	
	15687	Mount Avenue	326	0.20	
	BP506	Edgehill Road	281	0.17	
	15685	Kent Gardens	192	0.12	
	33861	Cleveland Road	491	0.31	
	20388	Scotch Common	410	0.25	
RSREAR	15679	Ruislip Road East	271	0.17	
	37005	Perivale Lane	717	0.45	
	R0256	Teignmouth Gardens	438	0.27	
	37003	Dawlish Avenue	224	0.14	
PERISN	27652	Perivale Station	162	0.10	
	BP5047	Buckingham Avenue	361	0.22	
	27650	Perivale Community Centre	217	0.13	
	27648	Jubilee Road	283	0.18	
	26518	Aintree Road	420	0.26	
	26520	Lee Road	218	0.14	
	26522	Brooklands Drive	264	0.16	
	BP1625	Manor Farm Road	223	0.14	
ALPNSY	CW61	Alperton Sainsbury's	542	0.14	
ALPNSN	14833	Alperton Station	576	0.34	
ALI NON	R0657	Clayton Avenue	460	0.29	
	15946	Eagle Road	268	0.23	
	36880	Lyon Park Avenue	183	0.17	
	4590	High Road Wembley	340	0.11	
WEMBCS	14946	Wembley Central Station	266	0.21	
WEINIDGS		Park Lane		0.17	
	15945		163		
	R0359	Wembley Hill Road	699	0.43	
	C85	Balmoral Court	310	0.19	
	18645	Manor Drive	186	0.12	
	20994	Empire Way	292	0.18	
WMPKSN	20992	Wembley Park Station	283	0.18	
	16102	Brent Town Hall	481	0.30	
KNBYBC	9369	Blackbird Cross	500	0.31	
	9371	Blackbird Hill	331	0.21	
	15074	Quainton Street	272	0.17	
	34788	Press Road	200	0.12	
NEASSC	34870	sden Shopping Centre / Birse Cres	832	0.52	
	18909	Prout Grove	600	0.37	
	18907	Neasden Station	245	0.15	
	18905	Wharton Close	541	0.34	
	2958	Willesden Magistrates Court	281	0.17	
	6031	Beaconsfield Road	235	0.15	
WILLMR	2959	Meyrick Road	127	0.08	
		'otal Route Mileage - Back Directio	15400	9.57	
			Metres	Miles	

v2.0 - Mileage directly imported from Caesar

TRANCHE 504

Route N297

Service change 36369 Date 01/03/2014

Reason for Issue

Mileage update

Date 01/03/2014		Reason for Iss		
QSI Points ar	e highlight	ed.		
		OUT DIRECTION		
Timing Point	Stop			
Code	Number	Stop Name	Metres	Miles
WILLPL	34186	Pound Lane / Willesden Bus Garag	е	
	6030	Beaconsfield Road	325	0.20
	6029	Willesden Magistrates Court	190	0.12
	18904	Wharton Close	431	0.27
	18906	Neasden Station	378	0.23
	18908	Prout Grove	241	0.15
NEASNU	34756	Neasden Underpass	325	0.20
	34786	Aylesbury Street	595	0.37
	34787	Quainton Street	257	0.16
	28647	Blackbird Hill	257	0.16
KNBYBC	9370	Blackbird Cross	287	0.18
	16103	Brent Town Hall	650	0.40
WMPKSN	20993	Wembley Park Station	482	0.30
	20995	Empire Way	288	0.18
	18644	Manor Drive	237	0.15
	R0402	Wembley Hill Road	307	0.19
	25180	Dagmar Avenue	311	0.19
	R0267	Wembley High Road	390	0.24
WEMBCS	R0268	Wembley Central Station	456	0.28
	1256	Chaplin Road	213	0.13
	36879	Lyon Park Avenue	180	0.11
	15947	Eagle Road	294	0.18
	33948	Stanley Avenue	346	0.21
ALPNSN	15950	Alperton Station	360	0.22
ALPNSY	BP043	Athlon Road	557	0.35
	BP1624	Manor Farm Road	472	0.29
	26523	Brooklands Drive	176	0.11
	26521	Lee Road	400	0.25
	26519	Aintree Road	197	0.12
	37248	Jubilee Road	416	0.26
	37251	Perivale Library	376	0.23
PERISN	37250	Perivale Station	372	0.23
	37249	Dawlish Avenue	288	0.18
	BP4201	Teignmouth Gardens	449	0.28
	37004	Perivale Lane	173	0.11
RSREAR	15678	Ruislip Road East	614	0.38
KOKEZKIK	15681	Scotch Common	381	0.24
	15683	Hollingbourne Gardens	505	0.31
	15684	Kent Gardens	354	0.22
	15686	The Knoll	307	0.19
	10000		329	0.19
	BD045			
	BP045	Charlbury Grove		
EALBHX1	BP045 BP047 BP996	Charibury Grove Eaton Rise Ealing Broadway Station	534 336	0.33

Total Route Mileage - Out Direction

15036

9.34

		BACK DIRECTION		
Timing Point Code	Stop Number	Stop Name	Metres	Miles
EALBHGC	CW26	Ealing Broadway Station		
	BP046	Eaton Rise	426	0.26
	BP044	Amherst Road	263	0.16
	15687	Mount Avenue	326	0.20
	BP506	Edgehill Road	281	0.17
	15685	Kent Gardens	192	0.12
	33861	Cleveland Road	491	0.31
	20388	Scotch Common	410	0.25
RSREAR	15679	Ruislip Road East	271	0.17
	37005	Perivale Lane	717	0.45
	R0256	Teignmouth Gardens	438	0.27
	37003	Dawlish Avenue	224	0.14
PERISN	27652	Perivale Station	162	0.10
	BP5047	Buckingham Avenue	361	0.22
	27650	Perivale Community Centre	217	0.13
	27648	Jubilee Road	283	0.18
	26518	Aintree Road	420	0.26
	26520	Lee Road	218	0.14
	26522	Brooklands Drive	264	0.16
	BP1625	Manor Farm Road	223	0.14
ALPNSY	CW61	Alperton Sainsbury's	542	0.34
ALPNSN	14833	Alperton Station	576	0.36
	R0657	Clayton Avenue	460	0.29
	15946	Eagle Road	268	0.17
	36880	Lyon Park Avenue	183	0.11
	4590	High Road Wembley	340	0.21
WEMBCS	14946	Wembley Central Station	266	0.17
WEINDOO	15945	Park Lane	163	0.10
	R0359	Wembley Hill Road	699	0.43
	C85	Balmoral Court	310	0.43
	18645	Manor Drive	186	0.13
	20994	Empire Way	292	0.12
WMPKSN	20994	Wembley Park Station	283	0.18
WINEROIN	16102	Brent Town Hall	481	0.10
KNBYBC	9369	Blackbird Cross	500	0.30
KNBYBC	9369	Blackbird Hill	331	0.31
	15074	Quainton Street	272	0.17
NEACCO	34788	Press Road	200	0.12
NEASSC	34870	sden Shopping Centre / Birse Cres	832	0.52
	18909	Prout Grove	600	0.37
	18907	Neasden Station	245	0.15
	18905	Wharton Close	541	0.34
	2958	Willesden Magistrates Court	281	0.17
	6031	Beaconsfield Road	235	0.15
WILLMR	2959	Meyrick Road	127	0.08
		otal Route Mileage - Back Directio	15400	9.57
			Metres	Miles