7. Service Specification

Route: 174

Contract Reference: QC49401

This Service Specification forms section 7 of the ITT and should be read in conjunction with the ITT document, Version 1 dated 29 September 2011.

You are formally invited to tender for the provision of the bus service detailed below and in accordance with this Service Specification. Tenderers must ensure that a Compliant Tender is submitted and this will only be considered for evaluation if all parts of the Tender documents, as set out in section 11, have been received by the Corporation by the Date of Tender. The Tender must be fully completed in the required format, in accordance with the Instructions to Tenderers. A Compliant Tender must comply fully with the requirements of the Framework Agreement; adhere to the requirements of the Service Specification; and reflect the price of operating the Services with new vehicles.

Route Number	174		
Terminus Points	Option 1		
	Harold Hill, Dagnam Park Square and		
	Dagenham, C E M E (Mondays to Saturdays)		
	Harold Hill, Dagnam Park Square and Dagenham, New Road/Ballards Road (Dagenham, Ballards Road towards Harold Hill, Dagnam Park Square) (Sundays)		
	Option 2		
	Harold Hill, Dagnam Park Square and		
	Dagenham, C E M E (Mondays to Sundays)		
Contract Basis	Incentivised		
Commencement Date	17 th October 2015		
Vehicle Type	87 capacity, dual door, double deck buses		
Current Maximum Approved	10.0 metres long and 2.55 metres wide		
Dimensions	5		
New Vehicles Mandatory	Yes		
Hybrid Price Required	Yes		
Sponsored Route	No		
Advertising Rights	Operator		
Minimum Performance Standard	Average Excess Wait Time - No more than 1.00		
(Options 1 & 2)	minutes		
Extension Threshold (Options 1	Average Excess Wait Time Threshold - 0.85 minutes		
& 2)			
Minimum Operated Mileage	No less than 98.00%		
Standard			

7. Service Specification - continued

The Date of Tender for this ITT is: No later than 12 Noon on Monday 10th November 2014

Tenderers should refer to section 3 of Part A for the Service Specification Explanatory Notes and Appendix B of section 5 for the Example Service Specification of the ITT document.

SERVICE SPECIFICATION

- 1) SERVICE SPEC ROUTE SPECIFICATION INFORMATION
- 2) NOTES
- 3) SCHEDULE REQUIREMENTS & PINCHPOINTS
- 4) OPERATIONAL CONSIDERATIONS
- 5) ROUTE RECORD, CURRENT PERFORMANCE, QSI BY TIME OF DAY, IBUS MILEAGE & QSI POINTS

2) NOTES

Proposed Changes:

At this time, no changes are proposed to the existing service for introduction prior to the commencement of the new Route Agreement for Route No. 174.

Tenderers should note that the following alterations (subject to consultation) are proposed as part of this Service Specification for introduction with the new Route Agreement:

Two Sundays options are specified:

Option 1

No changes are proposed.

Option 2

- Route No. 174 is extended from Dagenham, New Road/Ballards Road to Dagenham, C E M E on Sundays matching the structure on Mondays to Saturdays.
- Departure times ex Dagenham, C E M E on Sundays have been back projected from Dagenham, New Road/Ballards Road.

Tenderers should note that if they are supplying an alternative price based on using existing vehicles, these must be refurbished in line with the revised specification dated 1st March 2014. This applies to all contracts awarded from Tranche 471 onwards.

Operators should provide the following prices:

- 1. Annual diesel price based on minimum 5 year contract.
- 2. Annual hybrid price based on minimum 5 year contract.
- 3. Annual hybrid price with upfront payment of capital difference between diesel and hybrid for 5 year contract.

Cash Free Boarding was extended throughout London from 6th July 2014. Submitted tender prices should fully reflect the cost saving accrued from this change. Tenderers should also indicate the approximate additional cost if cash fares were still to be accepted.

3) SCHEDULE REQUIREMENTS & PINCHPOINTS

3.1) MONDAT TO FRIDAT SCHOOLDATS SCHEDULE REQUIREMENTS					
Harold Hill, Dagnam Park Square to		Dagenham, C E M E to Harold Hill,			
Dagenham, C E M E		Dagnam Park Square			
First departure	no later than ()445.	First departure	no later than 0	450.
0440 - 0530	Every 15 minu	utes	0445 - 0535	Every 15 minu	utes
0531 - 0605	Every 12 minu	utes	0536 - 0600	Every 12 minu	utes
0606 - 0625	Every 10 minu	utes	0601 - 0620	Every 10 minu	utes
0626 - 1910	Every 8 minutes		0621 - 0740	Every 8 minu	utes
1911 - 2010	Every 10 minutes		0741 - 0810	Every 6 minu	utes
2011 - 0015	Every 15 minutes		0811 - 1835	Every 8 minu	utes
			1836 - 1935	Every 10 minu	utes
			1936 - 2350	Every 15 minu	utes
			2351 - 0055	Every 20 minu	utes
Last departure no earlier than 0010.		Last departure	no earlier than	0050.	
Pinchpoints					
Dagenham,	0705 - 0905	8 minutes	Gallows	0720 - 0840	8 minutes
The			Corner,	0841 - 0910	6 minutes
Eastbrook	1505 - 1645	8 minutes	Straight Road	1505 - 1645	8 minutes

3.1) MONDAY TO FRIDAY SCHOOLDAYS SCHEDULE REQUIREMENTS

The journeys shown in Section 3.2 are specifically designed to meet the start times of Havering College of Further and Higher Education and Eastbrook School in the Harold Hill and Dagenham areas respectively.

3.2) MONDAY TO FRIDAY NON SCHOOLDAYS SCHEDULE REQUIREMENTS & PINCHPOINTS

Harold Hill, Dagnam Park Square to		Dagenham, C E M E to Harold Hill,			
Dagenham, C E M E		Dagnam Park Square			
First departure	no later than ()445.	First departure no later than 0450.		450.
0440 - 0530	Every 15 minu	utes	0445 - 0535	Every 15 minu	utes
0531 - 0605	Every 12 minu	utes	0536 - 0600	Every 12 minu	utes
0606 - 0625	Every 10 minu	utes	0601 - 0620	Every 10 minu	utes
0626 - 1910	Every 8 minu	utes	0621 - 1835	Every 8 minu	utes
1911 - 2010	Every 10 minutes		1836 - 1935	Every 10 minu	utes
2011 - 0015	Every 15 minutes		1936 - 2350	Every 15 minu	utes
			2351 - 0055	Every 20 minu	utes
Last departure no earlier than 0010.		Last departure	no earlier than	0050.	
Pinchpoints					
Dagenham,	0705 - 0905	8 minutes	Gallows	0720 - 0900	8 minutes
The	1505 - 1645	8 minutes	Corner,	1505 - 1645	8 minutes
Eastbrook			Straight Road		

3) SCHEDULE REQUIREMENTS & PINCHPOINTS - continued

3.3) SATURDAY AND GOOD FRIDAY SCHEDULE REQUIREMENTS & PINCHPOINTS

Harold Hill, Dagnam Park Square to		Dagenham, C E M E to Harold Hill,			
Dagenham, C E M E		Dagnam Park Square			
First departure	no later than ()445.	First departure	no later than 0	450.
0440 - 0525	Every 20 minu	utes	0445 - 0530	Every 20 minu	utes
0526 - 0640	Every 15 minu	utes	0531 - 0645	Every 15 minu	utes
0641 - 0705	Every 12 minu	utes	0646 - 0710	Every 12 minu	utes
0706 - 0735	Every 10 minu	utes	0711 - 0750	Every 10 minu	utes
0736 - 1805	Every 8 minutes		0751 - 1805	Every 8 minu	utes
1806 - 1855	Every 10 minutes		1806 - 1905	Every 10 minu	utes
1856 - 0015	Every 15 minutes		1906 - 2350	Every 15 minu	utes
			2351 - 0055	Every 20 minu	utes
Last departure	no earlier than	n 0010.	Last departure	no earlier than	0050.
Pinchpoints					
Dagenham,	0825 - 1105	8 minutes	Gallows	0825 - 1105	8 minutes
The			Corner,		
Eastbrook			Straight Road		

3.4) SUNDAY AND PUBLIC HOLIDAYS (EXCEPT GOOD FRIDAY AND CHRISTMAS DAY) SCHEDULE REQUIREMENTS & PINCHPOINTS

OPTION 1

Harold Hill, Da	agnam Park Square to		Dagenham, Ballards Road to Harold Hill,		Harold Hill,
Dagenham, Ne	w Road/Ballar	ds Road	Dagnam Park S	Square	
First departure	no later than C	605.	First departure	no later than 0	555.
0600 - 0745	Every 20 minutes		0550 - 0755	Every 20 minu	utes
0746 - 0015	Every 15 minutes		0756 - 2355	Every 15 minu	utes
			2356 - 2400	Every 20 minu	utes
Last departure no earlier than 0010.		Last departure	no earlier than	0055.	
Pinchpoints					
Dagenham,	1000 - 1130	15 minutes	Gallows	0955 - 1125	15 minutes
The			Corner,		
Eastbrook			Straight Road		

Tenderers must identify the cost of the Boxing Day element of this service separately.

3) SCHEDULE REQUIREMENTS & PINCHPOINTS - continued

3.4) SUNDAY AND PUBLIC HOLIDAYS (EXCEPT GOOD FRIDAY AND CHRISTMAS DAY) SCHEDULE REQUIREMENTS & PINCHPOINTS

OPTION 2

Harold Hill, Da	agnam Park Square to		Dagenham, C E M E to Harold Hill,		d Hill,
Dagenham, C			Dagnam Park Square		·
First departure	no later than C	605.	First departure	no later than 0	550.
0600 - 0745	Every 20 minu	ites	0545 - 0750	Every 20 minu	utes
0746 - 0015	Every 15 minutes		0751 - 2350	Every 15 minu	utes
			2351 - 0055	Every 20 minu	utes
Last departure no earlier than 0010.		Last departure	no earlier than	0050.	
Pinchpoints					
Dagenham,	1000 - 1130	15 minutes	Gallows	0955 - 1125	15 minutes
The			Corner,		
Eastbrook			Straight Road		

Tenderers must identify the cost of the Boxing Day element of this service separately.

4) OPERATIONAL CONSIDERATIONS

- 4.1) Route No. 174 should be separated from Route No. N86 between Harold Hill, Dagnam Park Square and Romford, Western Road during all periods.
- 4.2) Route No. 174 should be separated from Route No. 498 between Gallows Corner and Romford, Oldchurch Road (at junction with Oldchurch Rise) during all periods.
- 4.3) Route No. 174 should be separated from Route No. 175 between Dagenham Heathway Station and Dagenham, New Road/Ballards Road during all periods.
- 4.4) Route No. 174 can suffer from unpredictable traffic delays in the Romford and Dagenham areas.
- 4.5) Romford Market, which is held on Wednesdays, Fridays and Saturdays, can lead to traffic delays in the Romford area.
- 4.6) Further developments are progressing in Romford town centre, including the Market Square and the new Asda store at Liberty 2 (located at the junction of Main Road, St. Edwards Way and Mercury Gardens). Over the next 10 years, there should be fairly significant increases in residential and commercial properties within and along the inner ring road. This will affect demand on the route.

4) **OPERATIONAL CONSIDERATIONS - continued**

- 4.7) CEME is open from 0600 until 2200. However, access to the toilets is dependent on the security staff being available and not on their rounds between 0600 and 0830 and also after 1700 until close.
- 4.8) A community group has located to Dagenham, C E M E and operates a series of social clubs and religious services between 1100 until 1800 on Sundays with an estimated attendance of up to 200 people.
- 4.9) Crossrail will connect the City, Canary Wharf, the West End and Heathrow Airport to commuter areas east and west of the capital. Major construction of the railway began in 2010, with services expected to commence in 2018. The construction impacts of Crossrail could affect Route No. 174 and it is anticipated that some passenger demand for Route No. 174 may shift to this line when it opens. Route No. 174 will be reviewed closer to the opening date.

5) ROUTE RECORD, CURRENT PERFORMANCE, QSI BY TIME OF DAY, IBUS MILEAGE & QSI POINTS

- 5.1) ROUTE RECORD As per Busnet printout.
- 5.2) CURRENT PERFORMANCE As per current print out.
- 5.3) QSI BY TIME OF DAY As per current print out.
- 5.4) IBUS MILEAGE & QSI POINTS As per current print out.

LONDON BUSES - ROUTE DESCRIPTION

ROUTE 174: Harold Hill, Dagnam Park Square - Dagenham, Marsh Way C E M E

Date of Structural Change: 17 October 2015.Date of Service Change: 17 October 2015.Reason for Issue: New Tender.

STREETS TRAVERSED

Towards Dagenham, Marsh Way C E M E: Dagnam Park Drive, Hilldene Avenue, Straight Road, Gallows Corner, Main Road, Main Road Roundabout, Mercury Gardens, Western Road, Chandlers Way, Eastern Road, South Street, Oldchurch Road, Oldchurch Road Roundabout, Oldchurch Road, Dagenham Road, Oxlow Lane, Heathway, New Road, Marsh Way, C E M E Access Road, C E M E Reception Entrance Road.

<u>Towards Harold Hill, Dagnam Park Square:</u> C E M E Reception Entrance Road, C E M E Access Road, Marsh Way, New Road, Heathway, Oxlow Lane, Dagenham Road, Oldchurch Road, Oldchurch Road Roundabout, Oldchurch Road, South Street, Romford Station Forecourt, South Street, Western Road, Mercury Gardens, Main Road Roundabout, Main Road, Gallows Corner, Straight Road, Hilldene Avenue, Dagnam Park Drive, Leamington Road, Petersfield Avenue, Dagnam Park Drive.

Special Journey from Dagenham, New Road:

On Sunday buses operate from Ballards Road (Northern Arm), then via Ballards Road (Eastern Arm) to New Road.

AUTHORISED STANDS, CURTAILMENT POINTS, & BLIND DESCRIPTIONS

Please note that only stands, curtailment points, & blind descriptions as detailed in this contractual document may be used.

HAROLD HILL, DAGNAM PARK SQUARE

Public stand for two buses on west side of Dagnam Park Drive, commencing opposite No. 17 Dagnam Park Square and extending 30 metres south to a point opposite lamp standard No. 52.

Buses proceed from Dagnam Park Drive direct to stand, departing to Dagnam Park Drive. Set down in Dagnam Park Drive, at Stop DJ (35414 - Dagnam Park Square, Last Stop on LOR: 35414 - Dagnam Park Square) and pick up in Dagnam Park Drive, at Stop DJ (35414 - Dagnam Park Square, First Stop on LOR: 35414 - Dagnam Park Square).

AVAILABILITY:	At any time.
OPERATING RESTRICTIONS:	No more than 2 buses on Route 174 should be scheduled
	to stand at any one time.
MEAL RELIEFS:	No meal relief vehicles to stand at any time.
FERRY VEHICLES:	No ferry vehicles to park on stand at any time.
BLIND DISPLAY:	Harold Hill, Dagnam Park Square.

HAROLD HILL, GOOSHAYS DRIVE (from DAGENHAM, MARSH WAY C E M E)

Buses proceed from Hilldene Avenue via Circumnavigating Roundabout At Junction With North Hill Drive and North Hill Drive departing to Hilldene Avenue. Set down in Hilldene Avenue, at Stop HJ (26510 - Chippenham Road, Last Stop on LOR: 26510 - Chippenham Road) and pick up in Hilldene Avenue, at Stop HH (26511 - Chippenham Road, First Stop on LOR: 26511 - Chippenham Road).

AVAILABILITY:At any time.OPERATING RESTRICTIONS:Turning Point Only - Buses must not standBLIND DISPLAY:Harold Hill, Gooshays Drive.

GALLOWS CORNER (from Harold Hill, Dagnam Park Square)

Buses proceed from Straight Road via Gallows Corner departing to Straight Road. Set down in Straight Road, at stop GE (20074 - Gallows Corner, Last Stop on LOR: 20074 - Gallows Corner) and pick up in Straight Road, at stop GL (20073 - Gallows Corner, First Stop on LOR: 20073 - Gallows Corner).

AVAILABILITY:	At any time.
OPERATING RESTRICTIONS:	Turning Point Only - Buses must not stand
BLIND DISPLAY:	Gallows Corner.

GALLOWS CORNER, MAIN ROAD (from DAGENHAM, MARSH WAY C E M E)

Buses proceed from Main Road via Gallows Corner departing to Main Road. Set down in Main Road, at stop GN (18470 - Upper Brentwood Road, Last Stop on LOR: 18470 - Upper Brentwood Road) and pick up in Main Road, at stop GQ (18469 - Upper Brentwood Road, First Stop on LOR: 18469 - Upper Brentwood Road).

AVAILABILITY: OPERATING RESTRICTIONS: BLIND DISPLAY:

At any time. **Turning Point Only - Buses must not stand** Gallows Corner, Main Road.

ROMFORD MARKET

Private stand in Stagecoach's North Street Bus Garage.

From Dagenham, Marsh Way C E M E.

Buses proceed from Mercury Gardens via Main Road Roundabout, St Edwards Way, North Street, Seymer Road and North Street Bus Garage to stand, departing via North Street Bus Garage, Park Drive, North Street, St Edwards Way and Main Road Roundabout to Mercury Gardens. Set down in Mercury Gardens, at stop N (34120 - Mercury Gardens, Last Stop on LOR: 34120 - Mercury Gardens) and pick up in Mercury Gardens, at stop K (BP4873 - Mercury Gardens, First Stop on LOR: BP4873 - Mercury Gardens).

From Harold Hill, Dagnam Park Square.

Buses proceed from Mercury Gardens via Main Road Roundabout, St Edwards Way, North Street, Seymer Road and North Street Bus Garage to stand, departing via North Street Bus Garage, Park Drive, North Street, St Edwards Way and Main Road Roundabout to Mercury Gardens. Set down in Mercury Gardens, at stop K (BP4873 - Mercury Gardens, Last Stop on LOR: BP4873 - Mercury Gardens) and pick up in Mercury Gardens, at stop N (34120 - Mercury Gardens, First Stop on LOR: 34120 - Mercury Gardens).

AVAILABILITY: OPERATING RESTRICTIONS: MEAL RELIEFS: FERRY VEHICLES:	At any time. Unscheduled curtailments only No meal relief vehicles to stand at any time. No ferry vehicles to park on stand at any time.
	No terry vehicles to park on stand at any time.
BLIND DISPLAY:	Romford Market.

ROMFORD STATION, ATLANTA BOULEVARD

Private stand for 15 buses in marked bays in Bus Parking Area in Atlanta Boulevard on south side of Romford Station.

From Dagenham, Marsh Way C E M E.

Buses proceed from Atlanta Boulevard direct to stand, departing via Atlanta Boulevard and Romford Station Forecourt to South Street. Set down in Atlanta Boulevard, at Alighting Point (BP148 - Romford Station #, Last Stop on LOR: 18289 - Rom Valley Way) and pick up in South Street, at Stop T (R0680 - Romford Station #, First Stop on LOR: R0680 -Romford Station #).

From Harold Hill, Dagnam Park Square.

Buses proceed from South Street via Atlanta Boulevard to stand, departing via Atlanta Boulevard to Romford Station Forecourt. Set down in South Street, at Stop T (R0680 -Romford Station # and pick up in Romford Station Forecourt, at Stop Z (R0760 - Romford Station #, First Stop on LOR: R0760 - Romford Station #).

AVAILABILITY:	At any time.
OPERATING RESTRICTIONS:	Unscheduled curtailments only.
MEAL RELIEFS:	No meal relief vehicles to stand at any time.
FERRY VEHICLES:	No ferry vehicles to park on stand at any time.
BLIND DISPLAY:	Romford Station.

DAGENHAM ROAD, EASTBROOK SCHOOL (from Harold Hill, Dagnam Park Square)

Buses proceed from Dagenham Road via Rainham Road South, The Bull Roundabout and Rainham Road South departing to Dagenham Road. Set down in Dagenham Road (25392 - Eastbrook School, Last Stop on LOR: 25392 - Eastbrook School) and pick up in Dagenham Road (25391 - Eastbrook School, First Stop on LOR: 25391 - Eastbrook School).

AVAILABILITY:	At any time.
OPERATING RESTRICTIONS:	Turning Point Only - Buses must not stand
BLIND DISPLAY:	Dagenham Road, Eastbrook School.

DAGENHAM HEATHWAY, CHURCH ELM (from Harold Hill, Dagnam Park Square)

Public stand on south east side of Dagenham Avenue - definition to be supplied once dead bus stand flag is installed.

Buses proceed from Heathway via Dagenham Avenue to stand, departing via Dagenham Avenue, Lloyd Road and Hedgemans Road to Heathway. Set down in Heathway, at Stop E (20822 - Dagenham Heathway Station <>, Last Stop on LOR: 20822 - Dagenham Heathway Station <>) and pick up in Heathway, at Stop B (16970 - Dagenham Heathway Station <>).

AVAILABILITY: OPERATING RESTRICTIONS: MEAL RELIEFS: FERRY VEHICLES: BLIND DISPLAY: At any time. Unscheduled curtailments only. No meal relief vehicles to stand at any time. No ferry vehicles to park on stand at any time. Dagenham Heathway.

DAGENHAM, BALLARDS ROAD (from Harold Hill, Dagnam Park Square)

Public stand for five buses in Ballards Road (western arm) on east side of central island, commencing at the southern kerbline of Oval Road South and extending 70 metres southwards to the northern kerbline of New Road.

Buses proceed from New Road via Ballards Road to stand, departing via Ballards Road, Ballards Road (Northern Arm) and Ballards Road (Eastern Arm) to New Road. Set down in New Road, at Stop D (27950 - Ballards Road / Princess Parade, Last Stop on LOR: 27950 -Ballards Road / Princess Parade) and pick up in New Road, at Stop Q (BP4609 - Ballards Road, First Stop on LOR: BP4609 - Ballards Road).

AVAILABILITY:	At any time.
OPERATING RESTRICTIONS:	None.
MEAL RELIEFS:	No meal relief vehicles to stand at any time.
FERRY VEHICLES:	No ferry vehicles to park on stand at any time.
BLIND DISPLAY:	Dagenham, New Road.
OTHER INFORMATION:	Curtailment point on Mondays to Saturdays, and normal
	terminus for Sundays.

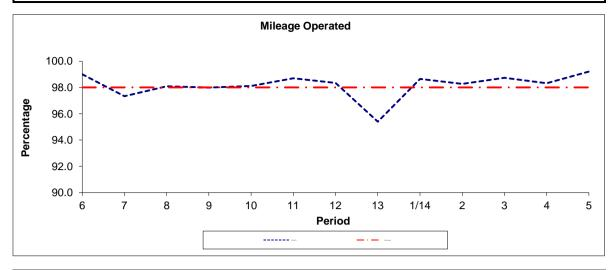
DAGENHAM, C E M E

Private stand for two buses in entrace road to CEME Reception, commencing at a point 25 metres north of the junction with CEME Access Road and extending 24 metres south. Buses proceed from C E M E Reception Entrance Road direct to stand, departing to C E M E Reception Entrance Road. Set down in C E M E Reception Entrance Road, on stand (BP4070 - C E M E, Last Stop on LOR: BP4070 - C E M E) and pick up in C E M E Reception Entrance Road (BP4070 - C E M E).

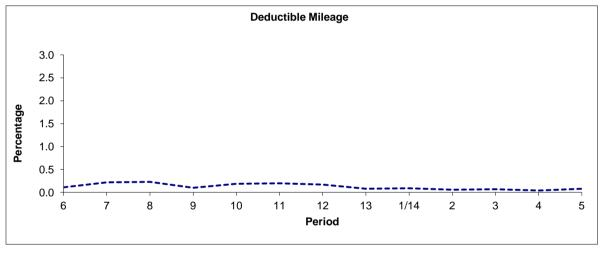
AVAILABILITY: OPERATING RESTRICTIONS:	At any time. No more than 2 buses on Route 174 should be scheduled to stand at any one time.
MEAL RELIEFS:	No meal relief vehicles to stand at any time.
FERRY VEHICLES:	No ferry vehicles to park on stand at any time.
BLIND DISPLAY:	Dagenham, Marsh Way.

PART B - PERFORMANCE STATISTICS

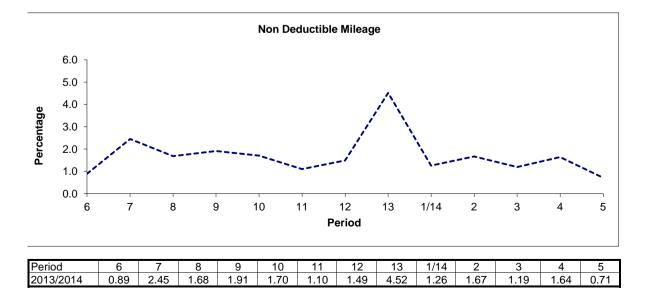
Route 174

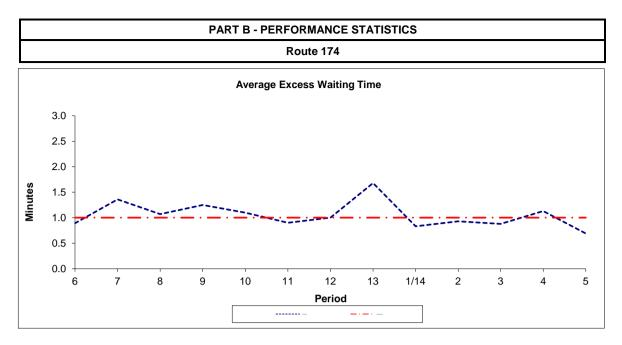


Period	6	7	8	9	10	11	12	13	1/14	2	3	4	5
2013/2014	99.00	97.33	98.09	97.99	98.11	98.70	98.34	95.40	98.65	98.27	98.74	98.32	99.21
Min Standard	98.00	98.00	98.00	98.00	98.00	98.00	98.00	98.00	98.00	98.00	98.00	98.00	98.00

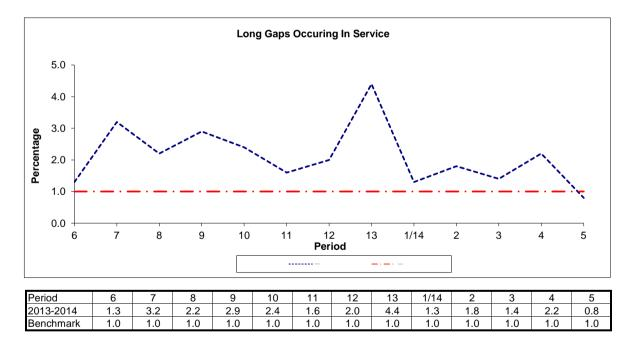


Period	6	7	8	9	10	11	12	13	1/14	2	3	4	5
2013/2014	0.11	0.22	0.23	0.10	0.19	0.20	0.17	0.08	0.09	0.06	0.07	0.04	0.08





Period	6	7	8	9	10	11	12	13	1/14	2	3	4	5
2013-2014	0.89	1.36	1.07	1.25	1.10	0.90	1.00	1.68	0.83	0.93	0.88	1.13	0.69
Min Standard	1.00	1.00	1.00	1.00	1.00	1.00	1.00	1.00	1.00	1.00	1.00	1.00	1.00



Note : Reliability is actual performance under full iBus (4 weeks data). Minimum Standards and Benchmarks are those applicable under the new contract.

ROUTE 174 - FULL IBUS RESULTS BY TIME OF DAY QUARTER 2 13/14 TO QUARTER 1 14/15 (22/06/13 - 20/06/14)

MONDAY - FRIDAY

Time Period	Expected Buses	On AVL (%)		Excess Waiting Time (EWT) (mins)	J J J	Probability of Waiting < 10 mins (%)	Probability of Waiting 10-20 mins (%)	Probability of Waiting 20-30 mins (%)	Probability of Waiting > 30 mins (%)	Long Gaps (%)	Maximum Gap (mins)
0500 - 0700	47,522.	98.4	5.60	0.36	5.96	86.1	13.7	0.2	0.0	0.0	44
0700 - 1000	103,657.	97.8	3.91	1.07	4.98	89.3	9.9	0.7	0.1	2.4	47
1000 - 1300	99,815.	99.1	3.99	0.94	4.93	90.8	8.8	0.4	0.1	1.3	86
1300 - 1600	103,031.	96.7	3.91	1.13	5.04	88.5	10.6	0.7	0.1	2.5	53
1600 - 1900	100,326.	95.9	3.99	1.76	5.75	83.9	14.1	1.7	0.3	4.6	60
1900 - 2200	67,980.	98.6	5.83	0.91	6.75	74.9	23.2	1.6	0.2	1.3	69
2200 - 2400	35,446.	100.5	7.56	0.38	7.94	65.5	33.1	1.3	0.1	0.1	53
Summary	557,777.	97.8	4.37	1.16	5.53	85.3	13.5	1.0	0.1	2.5	86

SATURDAY

Time Period	Expected Buses	On AVL (%)		Excess Waiting Time (EWT) (mins)		Probability of Waiting < 10 mins (%)	Probability of Waiting 10-20 mins (%)	Probability of Waiting 20-30 mins (%)	Probability of Waiting > 30 mins (%)	Long Gaps (%)	Maximum Gap (mins)
0500 - 0700	6,596.	97.8	8.25	0.44	8.69	63.9	34.2	1.8	0.2	0.1	50
0700 - 1000	19,428.	99.9	4.39	0.44	4.83	92.9	7.0	0.1	0.0	0.2	37
1000 - 1300	21,117.	98.9	3.98	0.68	4.66	92.6	7.2	0.1	0.0	0.8	32
1300 - 1600	20,993.	99.4	3.99	0.91	4.90	91.0	8.5	0.4	0.1	1.5	66
1600 - 1900	20,622.	98.8	4.07	0.65	4.72	92.3	7.4	0.2	0.0	0.8	36
1900 - 2200	11,934.	99.4	6.97	0.77	7.74	66.6	30.4	2.8	0.2	0.6	54
2200 - 2400	7,356.	98.9	7.55	0.56	8.11	64.4	33.2	2.2	0.1	0.1	63
Summary	108,046.	99.2	4.68	0.70	5.38	87.1	12.2	0.7	0.1	0.8	66

SUNDAY AND BANK HOLIDAYS

Time Period	Expected Buses	On AVL (%)		Excess Waiting Time (EWT) (mins)	Actual Waiting Time (AWT) (mins)	Probability of Waiting < 10 mins (%)	Probability of Waiting 10-20 mins (%)	Probability of Waiting 20-30 mins (%)	Probability of Waiting > 30 mins (%)	Long Gaps (%)	Maximum Gap (mins)
0500 - 0700	2,648.	97.8	9.90	0.11	10.01	70.3	26.3	3.2	0.1	1.1	80
0700 - 1000	10,557.	99.6	8.19	0.26	8.45	62.5	35.8	1.7	0.1	0.0	44
1000 - 1300	11,695.	99.4	7.33	0.54	7.87	66.1	31.8	1.9	0.2	0.2	47
1300 - 1600	11,810.	98.9	7.37	0.90	8.27	64.7	31.8	3.1	0.4	0.4	50
1600 - 1900	11,833.	100.2	7.42	0.40	7.82	66.5	32.4	1.1	0.1	0.1	46
1900 - 2200	11,579.	99.7	7.47	0.30	7.77	66.3	33.0	0.7	0.0	0.0	36
2200 - 2400	7,636.	100.5	7.64	0.20	7.84	65.6	33.9	0.5	0.0	0.0	31
Summary	67,758.	99.6	7.51	0.50	8.02	65.6	32.5	1.7	0.2	0.2	80

ALL DAYS

Time Period	Expected Buses	On AVL (%)		Excess Waiting Time (EWT) (mins)	J J J	Probability of Waiting < 10 mins (%)	Probability of Waiting 10-20 mins (%)	Probability of Waiting 20-30 mins (%)	Probability of Waiting > 30 mins (%)	Long Gaps (%)	Maximum Gap (mins)
0500 - 0700	56,766.	98.3	6.06	0.36	6.43	82.7	16.7	0.6	0.0	0.1	80
0700 - 1000	133,642.	98.3	4.15	0.98	5.13	88.3	10.9	0.7	0.1	2.1	47
1000 - 1300	132,627.	99.1	4.36	0.85	5.22	88.3	11.1	0.5	0.1	1.1	86
1300 - 1600	135,834.	97.3	4.28	1.07	5.35	86.5	12.5	0.9	0.1	2.1	66
1600 - 1900	132,781.	96.7	4.32	1.51	5.83	83.2	15.1	1.5	0.2	3.8	60
1900 - 2200	91,493.	98.8	6.16	0.83	6.98	72.9	25.2	1.6	0.2	1.1	69
2200 - 2400	50,438.	100.3	7.57	0.38	7.95	65.4	33.2	1.3	0.1	0.1	63
Summary	733,581.	98.2	4.70	1.04	5.74	83.7	15.1	1.0	0.1	2.1	86

Transport for London - QSI points and Live Mileage List

Route	174 - MON-SAT	Reason for					
Service change	34352	Re-issue					
Date	17 July 2013						
QSI Points are highlighted.							

OUT DIRECTION											
Timing Point	Stop Number	Stor Nome	Metres	Miles							
Code HHILDS S	Stop Number HHILDS S	Stop Name HAROLD HILL, DAGNAM PARK SQUARE	Metres	Miles							
HHILDS S	35414	Dagnam Park Square	0	0.00							
	34137	Sheffield Drive	135	0.08							
	34138	Settle Road	294	0.08							
	35412	Sedgefield Crescent	375	0.10							
	27919	Harkness Close	380	0.24							
	27918	Brookside School	341	0.24							
HHILGD	26511	Chippenham Road	272	0.17							
	26509	Hilldene Avenue Shopping Centre	223	0.14							
	26507	Chatteris Avenue	368	0.23							
	34778	Charlbury Crescent	254	0.16							
	20066	Grange Road	238	0.15							
	20068	Myrtle Road	186	0.12							
	20070	Heaton Avenue	342	0.21							
	R0308	Faringdon Avenue	319	0.20							
GALWSR	20074	Gallows Corner	227	0.14							
	18469	Upper Brentwood Road	342	0.21							
	3542	Castellan Avenue	310	0.19							
GIDPBL	3296	Balgores Lane	589	0.37							
	3541	Repton Avenue	480	0.30							
	20512	Raphael Park	310	0.19							
	2491	Pettits Lane	248	0.15							
	BP4873	Mercury Gardens	475	0.30							
	R0656	Western Road	335	0.21							
ROMFSN	R0680	Romford Station	403	0.25							
	R0337	Rom Valley Way	430	0.27							
	18290	Oldchurch Rise For Queen's Hospital	367	0.23							
	18292	Crow Lane	307	0.19							
	18294	Norwood Avenue	303	0.19							
	25378	Rush Green Road	189	0.12							
	25380	Rush Green School	225	0.14							
RUSHBC	25382	Barking & Dagenham College	261	0.16							
	25384	Valentines Way	285	0.18							
	25386	Eastbrookend Country Park	324	0.20							
	25388	The Chase	344	0.21							
	25390	Park Drive	388	0.24							
	25392	Eastbrook School	295	0.18							
DAGMTE	25394	Rainham Road North	253	0.16							
	25396	Hunters Hall Road	434	0.27							
	25398	Croppath Road	175	0.11							
	25399	Heathway	187	0.12							
	18344	Eastfield Road	260	0.16							
	14694	Halbutt Street	432	0.27							
	2290	Reede Road	212	0.13							
DGHYSN	20822	Dagenham Heathway Station	280	0.17							
	14119	Church Elm Lane	231	0.14							
	15470	Arnold Road	448	0.28							
	1711	Nutbrowne Road	271	0.17							
DAGMNB**	27950	Ballards Road / Princess Parade	524	0.33							
	25125	Ford's East Entrance	482	0.30							
	14718	Thames Avenue	265	0.16							
	BP4668	South Street	289	0.18							
	BP4069	Marsh Way	679	0.42							
DAGMCM	BP4070	CEME	566	0.35							
DAGMCM S	DAGMCM S	DAGENHAM C E M E	0	0.00							
٦	TOTAL ROUTE N	MILEAGE - OUT DIRECTION	17152 metres	10.66 miles							

** NB : DAGMNB is required as a QSI point on Mon-Sat only.

Removal of evening re-routeing in Romford Town

		BACK DIRECTION		
Timing Point				
Code DAGMCM S	Stop Number		Metres	Miles
DAGMCM S	DAGMCM S BP4070	DAGENHAM C E M E C E M E	0	0.00
Ditement	BP4067	Fairview Industrial Park	399	0.25
	BP4068	Marsh Way	835	0.52
	18389	South Street	484	0.30
	BP5061	Lower Mardyke Avenue	241	0.15
	1029	Thames Avenue	204	0.13
	BP4426	East Entrance	295	0.18
DAGMNB**	BP4609	Ballards Road	421	0.26
	27451	Chequers Lane	226	0.14
	1710	Nutbrowne Road Arnold Road	443	0.28
	15469 R0175	Hedgemans Road	293 418	0.18 0.26
DGHYSN	16970	Dagenham Heathway Station	290	0.20
	BP2818	Holgate Road	219	0.14
	14693	Halbutt Street	259	0.16
	18343	Eastfield Road	284	0.18
	14951	Oxlow Lane	162	0.10
	23397	Robinson Road	272	0.17
	25395	Hunters Hall Road	280	0.17
DAGMTE	25393	Rainham Road North	337	0.21
	25391	Eastbrook School	387	0.24
	25389	Park Drive	302	0.19
	25387 25385	The Chase	280	0.17
	25385	Eastbrookend Country Park Valentines Way	337 383	0.21 0.24
RUSHBC	25383	Barking & Dagenham College	310	0.24
1001120	25379	Rush Green School	238	0.15
	25377	Rush Green Road	234	0.15
	18295	Norwood Avenue	180	0.11
	18293	Crow Lane	315	0.20
	18291	Oldchurch Rise For Queen's Hospital	311	0.19
	18289	Rom Valley Way	315	0.20
ROMFSN	R0760	Romford Station	453	0.28
	34120	Mercury Gardens	650	0.40
	18468 2492	Romford Police Station Pettits Lane	348 346	0.22 0.21
	2492	Raphael Park	251	0.21
	9002	Repton Avenue	276	0.17
GIDPBL	4348	Links Avenue	517	0.32
	9003	Castellan Avenue	469	0.29
	18470	Upper Brentwood Road	261	0.16
GALWSR	20073	Gallows Corner	382	0.24
	20071	Faringdon Avenue	312	0.19
	20069	Heaton Avenue	282	0.18
	20067	Myrtle Road	329	0.20
	20065 BP1588	Grange Road Charlbury Crescent	216 201	0.13 0.12
	26506	Chatteris Avenue	279	0.12
	26508	Hilldene Avenue Shopping Centre	357	0.22
HHILGD	26510	Chippenham Road	196	0.12
	27917	Brookside School	289	0.18
	35411	Harkness Close	350	0.22
	35413	Sedgefield Crescent	352	0.22
	35415	Wickford Drive	191	0.12
	34135	Redruth Road	234	0.15
	BP4965	Petersfield Avenue	241	0.15
	34134	St Neot's Road	149	0.09
	35418	Tarnworth Road	267 292	0.17
HHILDS HHILDS S	35414 HHILDS S	Dagnam Park Square HAROLD HILL, DAGNAM PARK SQUARE	292 0	0.18 0.00
	0	0	0	0.00
		-	2	1.00
		LEAGE - BACK DIRECTION	18444	11.46
		LENCE - DAUK DIRLO HUN	metres	miles