7. Service Specification

Route: 242 & N242 Contract Reference: QC55205

This Service Specification forms section 7 of the ITT and should be read in conjunction with the ITT document, Version 1 dated 29 September 2011.

You are formally invited to tender for the provision of the bus service detailed below and in accordance with this Service Specification. Tenderers must ensure that a Compliant Tender is submitted and this will only be considered for evaluation if all parts of the Tender documents, as set out in section 11, have been received by the Corporation by the Date of Tender. The Tender must be fully completed in the required format, in accordance with the Instructions to Tenderers. A Compliant Tender must comply fully with the requirements of the Framework Agreement; adhere to the requirements of the Service Specification; and reflect the price of operating the Services with new vehicles.

| Route Number | 242 & N242 |
|----------------------------------|---|
| Terminus Points | Option 1: Homerton Hospital and Tottenham Court |
| | Road Station |
| | Option 2: Homerton Hospital and St. Pauls Station |
| Contract Basis | Incentivised |
| Commencement Date | 25 th February 2017 |
| Vehicle Type | 87 capacity, dual door, double deck |
| Current Maximum Approved | 10.6 metres long and 2.55 metres wide |
| Dimensions | |
| New Vehicles Mandatory | Yes |
| Hybrid Price Required | Yes |
| Sponsored Route | No |
| Advertising Rights | Operator |
| Minimum Performance Standard | Average Excess Wait Time - No more than 1.20 |
| - Route No. 242 (Option 1) | minutes |
| Extension Threshold | Average Excess Wait Time Threshold - 1.10 minutes |
| - Route No. 242 (Option 1) | |
| Minimum Performance Standard | Average Excess Wait Time - No more than 1.10 |
| - Route No. 242 (Option 2) | minutes |
| Extension Threshold | Average Excess Wait Time Threshold - 1.00 minutes |
| - Route No. 242 (Option 2) | |
| Minimum Operated Mileage | No less than 98.00% |
| Standard - Route No. 242 | |
| (Options 1 & 2) | |
| Departing On Time | Departing on Time - No less than 86.00% |
| - Route No. N242 (Options 1 & 2) | |
| Minimum Operated Mileage | No less than 99.00% |
| Standard - Route No. N242 | |
| (Options 1 & 2) | |

The Date of Tender for this ITT is: No later than 12 Noon on TBA

Tenderers should refer to section 3 of Part A for the Service Specification Explanatory Notes and Appendix B of section 5 for the Example Service Specification of the ITT document.

SERVICE SPECIFICATION

- 1) SERVICE SPEC ROUTE SPECIFICATION INFORMATION
- 2) NOTES
- 3) SCHEDULE REQUIREMENTS & PINCHPOINTS
- 4) OPERATIONAL CONSIDERATIONS
- 5) ROUTE RECORD, CURRENT PERFORMANCE, QSI BY TIME OF DAY, IBUS MILEAGE & QSI POINTS

2) NOTES

Proposed Changes:

At this time, the Corporation expects to implement a change to the existing service prior to the commencement of the new Route Agreement for Route Nos. 242 & N242.

 Tenderers should refer to the schedules dated 15/06/2013 rather than the current emergency schedules.

Tenderers should note that the following alterations (subject to consultation) are proposed as part of this Service Specification for introduction with the new Route Agreement:

Two options are proposed:

Option 1

- No changes to current structure.
- The departure times on Route No. N242 are retimed to better interwork with Route No. 242 on weeknights Ex Tottenham Court Road, New Oxford Street.
- Standing arrangements are likely to change during the life of this contract (see section 4.2)

Option 2

- Route Nos. 242 & N242 are restructured to operate between Homerton Hospital and St. Pauls Station. The section of routeing between St. Pauls Station and Tottenham Court Road Station is withdrawn.
- Ex Homerton Hospital, Wardle Street, Route Nos. 242 & N242 are specified to operate via current line of route to Newgate Street and will then operate to King Edward Street to set down and stand.
- From St. Pauls Station, Route Nos. 242 & N242 are specified to exit the stand via Montague Street and will pick up at Bus Stop Number BP5594. It will then operate via Museum of London Roundabout, St Martin's le Grand and Cheapside to normal line of route to Homerton Hospital, Homerton Grove.
- Departures ex St. Pauls Station are forward projected from Tottenham Court Road Station, New Oxford Street.

Options 1 & 2

- The designation Route No. N242 is used for contractual purposes only. This service will be marketed as Route No. 242. This includes all publicity, including destination blind displays.
- Tenderers must identify the cost of the Nightly element of this service separately.
- Tenderers should refer to the schedules dated 15/06/2013 rather than the emergency schedules due to start 02/07/2016.

2) NOTES - continued.

Operators should provide the following prices:

- 1. Annual diesel price based on minimum 5 year contract.
- 2. Annual diesel-electric hybrid price based on minimum 5 year contract.

Tenderers are encouraged to offer alternative vehicle options in accordance with Part 9 of their tender, including but not limited to:

- 1. New two door, single staircase vehicles inspired by the New Routemaster in respect of both their external and internal design, to the appropriate specification agreed between TfL and the manufacturers.
- 2. Vehicles that offer genuine increased capacity on two axles and are certified as such.
- 3. Modifications to reduce emissions and fuel consumption (including energy storage, engine stop/start, extended zero-emission range and/or energy efficient components)
- 4. Existing vehicles.

Full iBus Monitoring was introduced on all night routes with effect from 1 April 2014.

Tenderers are therefore advised that on contracts where there is a night service both the day and night elements will be incentivised from the commencement of the Route Agreement in accordance with clause 46 of Annex B Terms and Conditions, using the Minimum Performance Standard(s) specified in Part 1 of the ITT.

3) SCHEDULE REQUIREMENTS & PINCHPOINTS

3.1) MONDAY TO FRIDAY SCHEDULE REQUIREMENTS & PINCHPOINTS

OPTION 1

| Homerton Hos | pital, Wardle S | treet to | Tottenham Court Road Station, New | | | | | |
|-----------------|-----------------|-----------------------|--------------------------------------|-------------------------------------|-----------|--|--|--|
| Tottenham Co | | | Oxford Street to | o Homerton Ho | spital, | | | |
| High Street | | | Homerton Grove | | | | | |
| First departure | no later than 0 | 500. | First departure | First departure no later than 0545. | | | | |
| 0455 - 0540 | Every 10 mini | utes | 0540 - 0635 | Every 10 min | utes | | | |
| 0541 - 0610 | Every 8 minu | utes | 0636 - 0730 | Every 8 min | utes | | | |
| 0611 - 0810 | Every 7-8 m | inutes | 0731 - 2000 | Every 7-8 m | inutes | | | |
| | (8 buses per l | nour) | | (8 buses per | hour) | | | |
| 0811 - 0840 | Every 6 minu | utes | 2001 - 2055 | Every 8 minutes | | | | |
| 0841 - 1820 | Every 7-8 m | inutes | 2056 - 0050 | Every 10 minutes | | | | |
| | (8 buses per l | nour) | | | | | | |
| 1821 - 1925 | Every 8 mini | utes | | | | | | |
| 1926 - 2350 | Every 10 mini | utes | | | | | | |
| Last departure | no earlier than | 2345. | Last departure no earlier than 0045. | | | | | |
| Pinchpoints | | | | | | | | |
| Bank Station, | 0705 - 0900 | 8 minutes | Hackney | 0710 - 0910 | 8 minutes | | | |
| Poultry | 0901 - 0930 | 6 minutes | Central | 1505 - 1635 | 8 minutes | | | |
| | 1500 - 1630 | 1500 - 1630 8 minutes | | | | | | |
| | | | Amhurst | | | | | |
| | | | Road | | | | | |

OPTION 2

| 01 11011 2 | | | | | | | |
|-----------------|-----------------|--------------|--------------------------------------|---------------|-----------|--|--|
| Homerton Hos | pital, Wardle S | treet to St. | St. Pauls Static | n to Homerton | Hospital, | | |
| Pauls Station | | | Homerton Grove | | | | |
| First departure | no later than 0 |)500. | First departure no later than 0555. | | | | |
| 0455 - 0540 | Every 10 mini | utes | 0550 - 0645 | Every 10 min | utes | | |
| 0541 - 0610 | Every 8 minu | utes | 0646 - 0740 | Every 8 min | utes | | |
| 0611 - 0810 | Every 7-8 m | inutes | 0741 - 2010 | Every 7-8 m | inutes | | |
| | (8 buses per l | hour) | | (8 buses per | hour) | | |
| 0811 - 0840 | Every 6 minu | utes | 2011 - 2105 | Every 8 min | utes | | |
| 0841 - 1820 | Every 7-8 m | inutes | 2106 - 0100 | Every 10 min | utes | | |
| | (8 buses per l | hour) | | | | | |
| 1821 - 1925 | Every 8 minu | utes | | | | | |
| 1926 - 2350 | Every 10 mini | utes | | | | | |
| Last departure | no earlier than | 2345. | Last departure no earlier than 0055. | | | | |
| Pinchpoints | | | | | | | |
| Shoreditch | 0700 - 0845 | 8 minutes | Hackney | 0710 - 0910 | 8 minutes | | |
| Church | 0846 - 0915 | 6 minutes | Central | 1505 - 1635 | 8 minutes | | |
| | 1500 - 1630 | 8 minutes | Station, | | | | |
| | | | Amhurst | | | | |
| | | | Road | | | | |

3) SCHEDULE REQUIREMENTS & PINCHPOINTS - Continued

3.2) SATURDAY AND GOOD FRIDAY SCHEDULE REQUIREMENTS & PINCHPOINTS

OPTION 1

| Homerton Hos | • ' | | Tottenham Cou | | • | | |
|-----------------|-----------------|--------------|--------------------------------------|--------------------|-----------|--|--|
| Tottenham Co | urt Road Statio | n, St. Giles | Oxford Street to Homerton Hospital, | | | | |
| High Street | | | Homerton Grov | /e | | | |
| First departure | no later than (|)500. | First departure | no later than 0 | 545. | | |
| 0455 - 0720 | Every 12 min | utes | 0540 - 0810 | Every 12 min | utes | | |
| 0721 - 0735 | Every 8 min | utes | 0811 - 0850 | Every 8 min | utes | | |
| 0736 - 1730 | Every 7-8 m | inutes | 0851 - 1855 | Every 7-8 m | inutes | | |
| | (8 buses per | hour) | | (8 buses per hour) | | | |
| 1731 - 1835 | Every 8 min | utes | 1856 - 1935 | Every 8 min | utes | | |
| 1836 - 2350 | Every 10 min | utes | 1936 - 0050 | Every 10 minutes | | | |
| Last departure | no earlier than | 2345. | Last departure no earlier than 0045. | | | | |
| Pinchpoints | | | | | | | |
| Bank Station, | 0930 - 1100 | 8 minutes | Hackney | 0905 - 1105 | 8 minutes | | |
| Poultry | | | Central | | | | |
| | | | Station, | | | | |
| | | | Amhurst | | | | |
| | | | Road | | | | |

OPTION 2

| Homerton Hos | pital, Wardle S | treet to St. | St. Pauls Static | on to Homerton | Hospital, | | |
|-----------------|-----------------|--------------|--------------------------------------|--------------------|-----------|--|--|
| Pauls Station | | | Homerton Grove | | | | |
| First departure | no later than 0 | 500. | First departure no later than 0555. | | | | |
| 0455 - 0720 | Every 12 minu | utes | 0550 - 0820 | Every 12 min | utes | | |
| 0721 - 0735 | Every 8 min | utes | 0821 - 0900 | Every 8 min | utes | | |
| 0736 - 1730 | Every 7-8 m | inutes | 0901 - 1905 | Every 7-8 m | inutes | | |
| | (8 buses per l | hour) | | (8 buses per hour) | | | |
| 1731 - 1835 | Every 8 minu | utes | 1906 - 1945 | Every 8 minutes | | | |
| 1836 - 2350 | Every 10 mini | utes | 1946 - 0100 | Every 10 minutes | | | |
| Last departure | no earlier than | 2345. | Last departure no earlier than 0055. | | | | |
| Pinchpoints | | | | | | | |
| Shoreditch | 0905 - 1100 | 8 minutes | Hackney | 0905 - 1105 | 8 minutes | | |
| Church | | | Central | | | | |
| | | | Station, | | | | |
| | | | Amhurst | | | | |
| | | | Road | | | | |

3) SCHEDULE REQUIREMENTS & PINCHPOINTS - Continued

3.3) SUNDAY AND PUBLIC HOLIDAYS (EXCEPT GOOD FRIDAY AND CHRISTMAS DAY) SCHEDULE REQUIREMENTS & PINCHPOINTS

OPTION 1

| Homerton Hos | pital, Wardle S | treet to | Tottenham Cou | ırt Road Statior | n, New | |
|--------------------|-----------------|--------------|-------------------------------------|------------------|------------|--|
| Tottenham Co | urt Road Statio | n, St. Giles | Oxford Street to Homerton Hospital, | | | |
| High Street | | | Homerton Grov | ⁄e | | |
| First departure | no later than 0 | 500. | First departure | no later than 0 | 545. | |
| 0455 - 0630 | Every 15 mini | utes | 0540 - 0730 | Every 15 mini | utes | |
| 0631 - 0840 | Every 12 min | utes | 0731 - 0945 | Every 12 minutes | | |
| 0841 - 2350 | Every 10 mini | utes | 0946 - 0050 | Every 10 minutes | | |
| Last departure | no earlier than | 2345. | Last departure | no earlier than | 0045. | |
| Pinchpoints | | | | | | |
| Bank Station, | 1010 - 1210 | 10 minutes | Hackney | 1020 - 1130 | 10 minutes | |
| Poultry | | | Central | | | |
| | | | Station, | | | |
| | | | Amhurst | | | |
| | | | Road | | | |

Tenderers must identify the cost of the Boxing Day element of this service separately.

OPTION 2

| <u> </u> | | | | | | | |
|----------------------|-----------------|--------------|---|------------------|------------|--|--|
| Homerton Hos | pital, Wardle S | treet to St. | St. Pauls Static | n to Homerton | Hospital, | | |
| Pauls Station | • | | Homerton Grove | | | | |
| First departure | no later than 0 | 500. | First departure no later than 0555. | | | | |
| 0455 - 0630 | Every 15 mini | utes | 0550 - 0740 | Every 15 mini | utes | | |
| 0631 - 0840 | Every 12 mini | utes | 0741 - 0955 | Every 12 mini | utes | | |
| 0841 - 2350 | Every 10 mini | utes | 0956 - 0100 | Every 10 minutes | | | |
| Last departure | no earlier than | 2345. | Last departure | no earlier than | 0055. | | |
| Pinchpoints | | | | | | | |
| Shoreditch Church | 1000 - 1200 | 10 minutes | Hackney Central Station, Amhurst | 1020 - 1130 | 10 minutes | | |
| | | | Road | | | | |

Tenderers must identify the cost of the Boxing Day element of this service separately.

3) SCHEDULE REQUIREMENTS & PINCHPOINTS - Continued

3.4) NIGHTLY

OPTION 1

| Homerton Hos | pital, Wardle Street to | Tottenham Court Road Station, New | | | |
|-----------------|-----------------------------|--------------------------------------|------------------|--|--|
| Tottenham Co | urt Road Station, St. Giles | Oxford Street to Homerton Hospital, | | | |
| High Street | | Homerton Grove | | | |
| First departure | no later than 0005. | First departure no later than 0105. | | | |
| 2400 - 0450 | Every 20 minutes | 0100 - 0530 | Every 20 minutes | | |
| Last departure | no earlier than 0445. | Last departure no earlier than 0525. | | | |

Tenderers must identify the cost of the Nightly element of this service separately.

OPTION 2

| Homerton Hos | pital, Wardle Street to St. | St. Pauls Station to Homerton Hospital, | | | | | |
|-----------------|-----------------------------|---|--|--|--|--|--|
| Pauls Station | | Homerton Grove | | | | | |
| First departure | no later than 0005. | First departure no later than 0115. | | | | | |
| 2400 - 0450 | Every 20 minutes | 0110 - 0540 Every 20 minutes | | | | | |
| Last departure | no earlier than 0445. | Last departure no earlier than 0535. | | | | | |

Tenderers must identify the cost of the Nightly element of this service separately.

4) OPERATIONAL CONSIDERATIONS

- 4.1) Route Nos. 242 & N242 can suffer from unpredictable traffic delays in the City of London area on Mondays to Fridays, particularly during peak periods.
- 4.2) In conjunction with the completion of the West End Project, standing arrangements are likely to change in 2018. A minispec will be issued closer to the time.
- 4.3) Crossrail will connect the City, Canary Wharf, the West End and Heathrow Airport to commuter areas east and west of the capital. Major construction of the railway began in 2010, with the first services expected to commence through the central London tunnelled section in late 2018. The full Crossrail service will be operating from Heathrow and Reading to Abbey Wood and Shenfield in late 2019. The construction impacts of Crossrail could affect Route Nos. 242 & N242 and it is anticipated that some passenger demand for Route Nos. 242 & N242 may shift to this line when it opens. Route Nos. 242 & N242 will be reviewed after the opening date.

5) ROUTE RECORD, CURRENT PERFORMANCE, QSI BY TIME OF DAY, IBUS MILEAGE & QSI POINTS

- 5.1) ROUTE RECORD
 As per Busnet printout.
- 5.2) CURRENT PERFORMANCE As per current print out.
- 5.3) QSI BY TIME OF DAY As per current print out.
- 5.4) IBUS MILEAGE & QSI POINTS As per current print out.

LONDON BUSES - ROUTE DESCRIPTION

ROUTE 242: Homerton Hospital - Tottenham Court Road Station (24 hour service)

Date of Structural Change: 25 February 2017. **Date of Service Change:** 25 February 2017.

Reason for Issue: New Tender.

STREETS TRAVERSED

Towards Tottenham Court Road Station: Wardle Street, Homerton High Street, Brooksby's Walk, Chatsworth Road, Dunlace Road, Glyn Road, Redwald Road, Daubeney Road, Mandeville Street, Millfields Road, Chatsworth Road, Powerscroft Road, Median Road, Lower Clapton Road, Dalston Lane, Amhurst Road, Mare Street, Graham Road, Dalston Lane, Kingsland Road, Shoreditch High Street, Norton Folgate, Bishopsgate, Threadneedle Street, Mansion House Street, Poultry, Cheapside, Newgate Street, Holborn Viaduct, Holborn Circus, Holborn, High Holborn.

Towards Homerton Hospital: New Oxford Street, Bloomsbury Way, Vernon Place, Theobald's Road, Drake Street, Procter Street, High Holborn, Holborn, Holborn Circus, Holborn Viaduct, Newgate Street, King Edward Street, Angel Street, St Martin's Le Grand, Cheapside, Poultry, Mansion House Street, Threadneedle Street, Bishopsgate, Norton Folgate, Shoreditch High Street, Kingsland Road, Dalston Lane, Graham Road, Mare Street, Amhurst Road, Dalston Lane, Lower Clapton Road, Powerscroft Road, Chatsworth Road, Millfields Road, Mandeville Street, Daubeney Road, Redwald Road, Glyn Road, Clifden Road, Brooksby's Walk, Homerton Grove.

AUTHORISED STANDS, CURTAILMENT POINTS, & BLIND DESCRIPTIONS

Please note that only stands, curtailment points, & blind descriptions as detailed in this contractual document may be used.

HOMERTON HOSPITAL, WARDLE STREET

Public stand in Wardle Street, commencing 3 metres north of St. Barnabus Terrace and extending 25 metres north.

Buses proceed from Homerton Grove via Wardle Street to stand, departing to Wardle Street. Set down in Homerton Grove, at Stop F (BP1818 - Homerton Hospital, Last Stop on LOR: BP1818 - Homerton Hospital) and pick up in Wardle Street, at Stop HA (BP4166 - Homerton Hospital / Wardle Street, First Stop on LOR: BP4166 - Homerton Hospital / Wardle Street).

AVAILABILITY: At any time.

OPERATING RESTRICTIONS: No more than 2 buses on Route 242 should be

scheduled to stand at any one time.

MEAL RELIEFS: No meal relief vehicles to stand at any time. FERRY VEHICLES: No ferry vehicles to park on stand at any time.

BLIND DISPLAY: Homerton Hospital.

OTHER INFORMATION: Toilet facilities available 24 hours a day.

CLAPTON PARK, MILLFIELDS ROAD (from TOTTENHAM COURT ROAD STATION)

Public stand on north side of Millfields Road, commencing 60 metres east of Chatsworth Road and extending 22 metres west.

Buses proceed from Millfields Road direct to stand, departing via Millfields Road, Glyn Road, Elderfield Road and Chatsworth Road to Powerscroft Road. Set down in Millfields Road, at Alighting Point (34475 - Clapton Park, Last Stop on LOR: BP1824 - Chatsworth Road) and pick up in Powerscroft Road (BP1822 - Chatsworth Road, First Stop on LOR: BP1822 - Chatsworth Road).

AVAILABILITY: At any time.

OPERATING RESTRICTIONS: Unscheduled curtailments only.

MEAL RELIEFS: No meal relief vehicles to stand at any time. FERRY VEHICLES: No ferry vehicles to park on stand at any time.

BLIND DISPLAY: Clapton Park, Millfields.

HACKNEY CENTRAL STATION (from TOTTENHAM COURT ROAD STATION)

Buses proceed from Graham Road via Mare Street, Bohemia Place, Clapton Bus Garage, Bohemia Place and Mare Street departing to Graham Road. Set down in Graham Road, at Stop G (20997 - Hackney Central/ Mare Street, Last Stop on LOR: 20997 - Hackney Central/ Mare Street) and pick up in Graham Road, at Stop E (308 - Graham Road / Hackney Central #, First Stop on LOR: 308 - Graham Road / Hackney Central #).

AVAILABILITY: At any time.

OPERATING RESTRICTIONS: Turning Point Only - Buses must not stand

BLIND DISPLAY: Hackney Central.

DALSTON, HERTFORD ROAD (from TOTTENHAM COURT ROAD STATION)

Public stand for two buses in Hertford Road, commencing 10 metres south of a point opposite the south flank wall of Nos 87/95 and extending 25 metres north. Buses proceed from Kingsland Road via Enfield Road and Hertford Road to stand, departing via Hertford Road and Downham Road to Kingsland Road. Set down in Kingsland Road, at Stop KE (29730 - Haggerston Station >lol<, Last Stop on LOR: 29730 - Haggerston Station >lol<) and pick up in Kingsland Road, at Stop KK (BP3454 - Haggerston Station #, First Stop on LOR: BP3454 - Haggerston Station #).

AVAILABILITY: At any time.

OPERATING RESTRICTIONS: Unscheduled curtailments only.

MEAL RELIEFS: No meal relief vehicles to stand at any time. FERRY VEHICLES: No ferry vehicles to park on stand at any time.

BLIND DISPLAY: Dalston, Downham Road.

DALSTON JUNCTION BUS STATION (from Homerton Hospital)

Private stand for 6 buses in bus station.

Buses proceed from Kingsland Road via Forest Road and Dalston Junction Bus Station to stand, departing via Dalston Junction Bus Station and Kingsland Road to Dalston Lane. Set down in Kingsland Road, at Stop D (2095 - Kingsland Road / Forest Road, Last Stop on LOR: 2095 - Kingsland Road / Forest Road) and pick up in Dalston Lane, at Stop K (14219 - Dalston Lane / Dalston Junction Station #, First Stop on LOR: 14219 - Dalston Lane / Dalston Junction Station #).

AVAILABILITY: At any time.

OPERATING RESTRICTIONS: Unscheduled curtailments only

MEAL RELIEFS: No meal relief vehicles to stand at any time. FERRY VEHICLES: No ferry vehicles to park on stand at any time.

BLIND DISPLAY: Dalston Junction.

SHOREDITCH, CALVERT AVENUE

Public stand for five buses on north side of Calvert Avenue, commencing at a point 76 metres east of Shoreditch High Street and extending 60 metres west.

From Homerton Hospital.

Buses proceed from Kingsland Road via Shoreditch High Street and Calvert Avenue to stand, departing via Calvert Avenue, Arnold Circus, Calvert Avenue and Shoreditch High Street to Kingsland Road. Set down in Kingsland Road, at Stop T (13454 - Shoreditch Church, Last Stop on LOR: 13454 - Shoreditch Church) and pick up in Kingsland Road, at Stop V (29596 - Waterson Street, First Stop on LOR: 2108 - Hoxton Station >lol< / Geffrye Museum).

From Tottenham Court Road Station.

Buses proceed from Shoreditch High Street via Calvert Avenue to stand, departing via Calvert Avenue, Arnold Circus and Calvert Avenue to Shoreditch High Street. Set down in Shoreditch High Street, at Stop P (BP3475 - Shoreditch Church, Last Stop on LOR: BP3475 - Shoreditch Church) and pick up in Shoreditch High Street, at Stop N (33346 - Shoreditch High Street Station #, First Stop on LOR: 33346 - Shoreditch High Street Station #).

AVAILABILITY: At any time.

OPERATING RESTRICTIONS: Unscheduled curtailments only.

MEAL RELIEFS: No meal relief vehicles to stand at any time. FERRY VEHICLES: No ferry vehicles to park on stand at any time.

BLIND DISPLAY: Shoreditch.

LIVERPOOL STREET STATION, BISHOPSGATE (from Homerton Hospital)

Buses proceed from Bishopsgate via Wormwood Street, London Wall, Moorgate, South Place, Eldon Street, Blomfield Street, London Wall and Wormwood Street departing to Bishopsgate. Set down in Bishopsgate, at Stop L (2116 - Liverpool Street Station <> #, Last Stop on LOR: 2116 - Liverpool Street Station <> #) and pick up in Bishopsgate, at Stop E (37641 - Liverpool Street Station <> #, First Stop on LOR: 37641 - Liverpool Street Station <> #).

AVAILABILITY: At any time.

OPERATING RESTRICTIONS: Turning Point Only - Buses must not stand

BLIND DISPLAY: Liverpool Street.

ST. PAUL'S STATION, KING EDWARD STREET (from Homerton Hospital)

Public stand for four buses on west side of King Edward Street, commencing 45 metres north of northern kerb line of Angel Street and extending 45 metres south.

Buses proceed from Newgate Street via King Edward Street to stand, departing via King Edward Street, Little Britain, Montague Street, Museum Of London Roundabout and St Martin's Le Grand to Cheapside. Set down in Newgate Street, at Stop SQ (BP3442 - St Paul's Station <>, Last Stop on LOR: BP3442 - St Paul's Station <>) and pick up in Cheapside, SY (BP5575 - St Paul's Station <>).

AVAILABILITY: At any time.

OPERATING RESTRICTIONS: Unscheduled curtailments only.

MEAL RELIEFS: No meal relief vehicles to stand at any time. FERRY VEHICLES: No ferry vehicles to park on stand at any time.

BLIND DISPLAY: St. Paul's.

HOLBORN CIRCUS, CHARTERHOUSE STREET [SOUTH SIDE] (from Homerton Hospital)

Public stand for four buses on south side of Charterhouse Street commencing 8 metres east of Ely Place and extending 44 metres east.

Buses proceed from Holborn Viaduct via Snow Hill, West Smithfield, Farringdon Street and Charterhouse Street to stand, departing via Charterhouse Street and Holborn Circus to Holborn Viaduct. Set down in Holborn Viaduct, at Stop HK (1156 - City Thameslink Station #, Last Stop on LOR: 1156 - City Thameslink Station #) and pick up in Holborn Viaduct, at Stop K (2018 - Holborn Circus, First Stop on LOR: 2018 - Holborn Circus).

AVAILABILITY: At any time.

OPERATING RESTRICTIONS: Unscheduled curtailments only.

MEAL RELIEFS: No meal relief vehicles to stand at any time. FERRY VEHICLES: No ferry vehicles to park on stand at any time.

BLIND DISPLAY: City Thameslink.

BLOOMSBURY, RED LION SQUARE (from Homerton Hospital)

Public stand for two buses on east side of Procter Street commencing 2 metres from the southern arm of Red Lion Square, extending 20 metres north.

Buses proceed from High Holborn via New Oxford Street, Bury Place, Bloomsbury Way, Vernon Place, Theobald's Road, Drake Street and Procter Street to stand, departing to Procter Street. Set down in High Holborn, at Stop Q (20394 - High Holborn, Last Stop on LOR: 20394 - High Holborn) and pick up in Procter Street, at Stop H (33107 - Procter Street, First Stop on LOR: 33107 - Procter Street).

AVAILABILITY: At any time.

OPERATING RESTRICTIONS: Unscheduled curtailments only.

MEAL RELIEFS: No meal relief vehicles to stand at any time. FERRY VEHICLES: No ferry vehicles to park on stand at any time.

BLIND DISPLAY: Holborn.

TOTTENHAM COURT ROAD STN, ST GILES HIGH STREET NORTH

Public stand for 3 buses on north side of St. Giles High Street.

Buses proceed from High Holborn direct to stand, departing via St Giles High Street and Earnshaw Street to New Oxford Street. Set down in High Holborn (BP4925 - St Giles High Street, Last Stop on LOR: BP1340 - Drury Lane) and pick up in New Oxford Street, at Stop Y (BP882 - Tottenham Court Rd Stn <> / New Oxford Street, First Stop on LOR: 14456 - New Oxford Street).

AVAILABILITY: At any time.

OPERATING RESTRICTIONS: No more than 2 buses on Route 242 should be

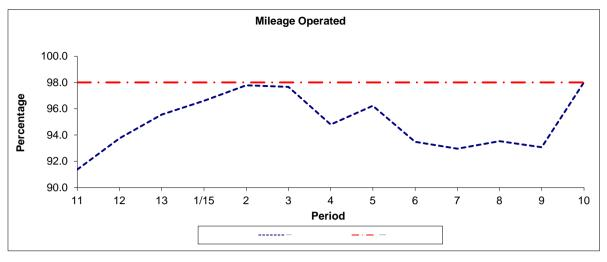
scheduled to stand at any one time.

MEAL RELIEFS: No meal relief vehicles to stand at any time. FERRY VEHICLES: No ferry vehicles to park on stand at any time.

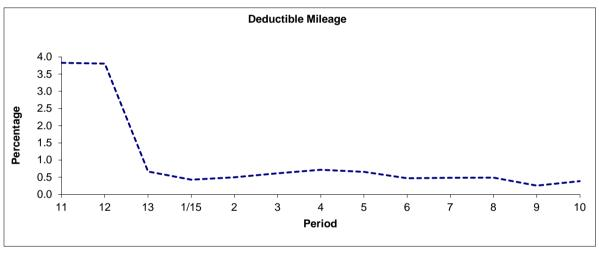
BLIND DISPLAY: Tottenham Court Road.

PART B - PERFORMANCE STATISTICS

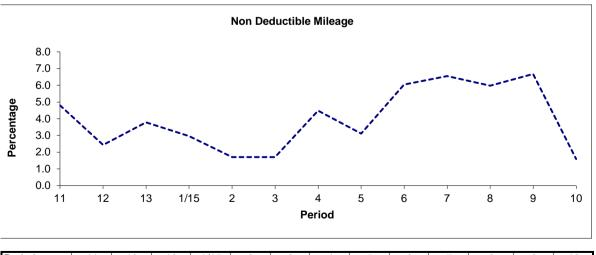
Route 242



| Period | 11 | 12 | 13 | 1/15 | 2 | 3 | 4 | 5 | 6 | 7 | 8 | 9 | 10 |
|--------------|-------|-------|-------|-------|-------|-------|-------|-------|-------|-------|-------|-------|-------|
| 2014/2015 | 91.38 | 93.76 | 95.55 | 96.61 | 97.79 | 97.67 | 94.80 | 96.23 | 93.48 | 92.97 | 93.53 | 93.07 | 98.02 |
| Min Standard | 98.00 | 98.00 | 98.00 | 98.00 | 98.00 | 98.00 | 98.00 | 98.00 | 98.00 | 98.00 | 98.00 | 98.00 | 98.00 |



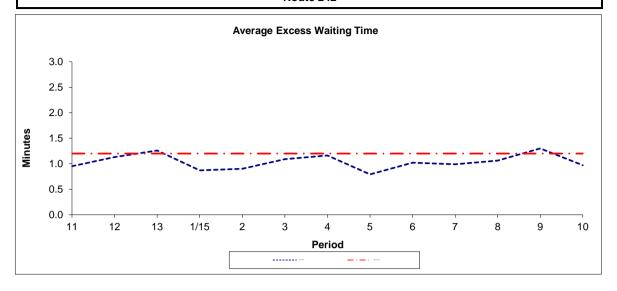
| Period | 11 | 12 | 13 | 1/15 | 2 | 3 | 4 | 5 | 6 | 7 | 8 | 9 | 10 |
|-----------|------|------|------|------|------|------|------|------|------|------|------|------|------|
| 2014/2015 | 3.83 | 3.80 | 0.67 | 0.43 | 0.50 | 0.62 | 0.72 | 0.66 | 0.47 | 0.49 | 0.49 | 0.26 | 0.39 |



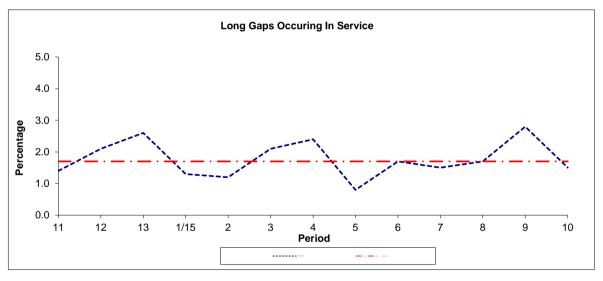
| Period | 11 | 12 | 13 | 1/15 | 2 | 3 | 4 | 5 | 6 | 7 | 8 | 9 | 10 |
|-----------|------|------|------|------|------|------|------|------|------|------|------|------|------|
| 2014/2015 | 4.80 | 2.44 | 3.78 | 2.97 | 1.71 | 1.71 | 4.48 | 3.11 | 6.05 | 6.55 | 5.98 | 6.68 | 1.59 |

PART B - PERFORMANCE STATISTICS

Route 242



| Period | 11 | 12 | 13 | 1/15 | 2 | 3 | 4 | 5 | 6 | 7 | 8 | 9 | 10 |
|--------------|------|------|------|------|------|------|------|------|------|------|------|------|------|
| 2014-2015 | 0.95 | 1.13 | 1.26 | 0.87 | 0.90 | 1.09 | 1.16 | 0.79 | 1.02 | 0.99 | 1.06 | 1.30 | 0.97 |
| Min Standard | 1.20 | 1.20 | 1.20 | 1.20 | 1.20 | 1.20 | 1.20 | 1.20 | 1.20 | 1.20 | 1.20 | 1.20 | 1.20 |



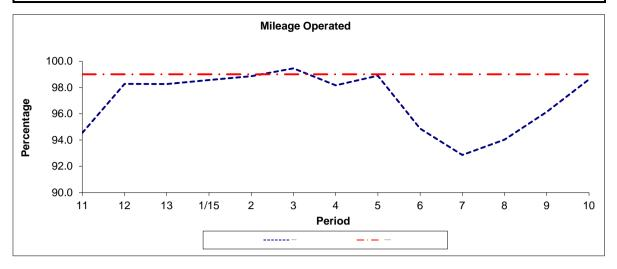
| Period | 11 | 12 | 13 | 1/15 | 2 | 3 | 4 | 5 | 6 | 7 | 8 | 9 | 10 |
|-----------|-----|-----|-----|------|-----|-----|-----|-----|-----|-----|-----|-----|-----|
| 2014-2015 | 1.4 | 2.1 | 2.6 | 1.3 | 1.2 | 2.1 | 2.4 | 0.8 | 1.7 | 1.5 | 1.7 | 2.8 | 1.5 |
| Benchmark | 1.7 | 1.7 | 1.7 | 1.7 | 1.7 | 1.7 | 1.7 | 1.7 | 1.7 | 1.7 | 1.7 | 1.7 | 1.7 |

Note: Reliability is actual performance under full iBus (4 weeks data).

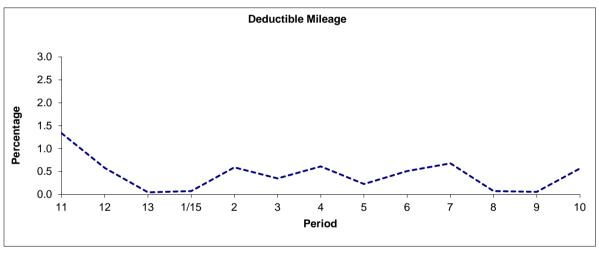
Minimum Standards and Benchmarks are those applicable under the new contract.

PART B - PERFORMANCE STATISTICS

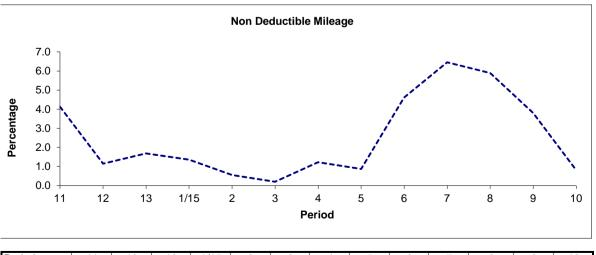
Route N242



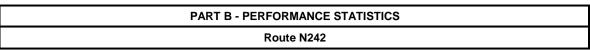
| Period | 11 | 12 | 13 | 1/15 | 2 | 3 | 4 | 5 | 6 | 7 | 8 | 9 | 10 |
|--------------|-------|-------|-------|-------|-------|-------|-------|-------|-------|-------|-------|-------|-------|
| 2014/2015 | 94.54 | 98.27 | 98.27 | 98.56 | 98.86 | 99.45 | 98.16 | 98.90 | 94.88 | 92.87 | 94.04 | 96.14 | 98.62 |
| Min Standard | 99.00 | 99.00 | 99.00 | 99.00 | 99.00 | 99.00 | 99.00 | 99.00 | 99.00 | 99.00 | 99.00 | 99.00 | 99.00 |

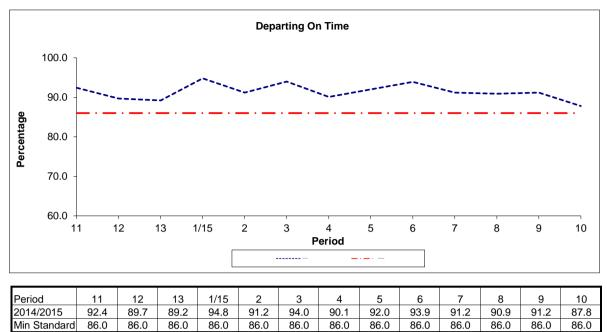


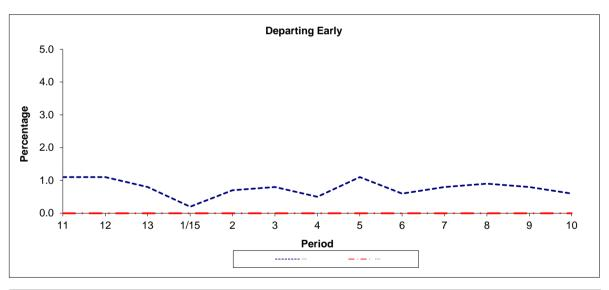
| Period | 11 | 12 | 13 | 1/15 | 2 | 3 | 4 | 5 | 6 | 7 | 8 | 9 | 10 |
|-----------|------|------|------|------|------|------|------|------|------|------|------|------|------|
| 2014/2015 | 1.33 | 0.58 | 0.05 | 0.07 | 0.59 | 0.35 | 0.61 | 0.23 | 0.51 | 0.68 | 0.08 | 0.06 | 0.57 |



| Period | 11 | 12 | 13 | 1/15 | 2 | 3 | 4 | 5 | 6 | 7 | 8 | 9 | 10 |
|-----------|------|------|------|------|------|------|------|------|------|------|------|------|------|
| 2014/2015 | 4.12 | 1.15 | 1.69 | 1.36 | 0.55 | 0.20 | 1.23 | 0.87 | 4.61 | 6.46 | 5.89 | 3.81 | 0.82 |







| Period | 11 | 12 | 13 | 1/15 | 2 | 3 | 4 | 5 | 6 | 7 | 8 | 9 | 10 |
|-----------|-----|-----|-----|------|-----|-----|-----|-----|-----|-----|-----|-----|-----|
| 2014/2015 | 1.1 | 1.1 | 0.8 | 0.2 | 0.7 | 0.8 | 0.5 | 1.1 | 0.6 | 0.8 | 0.9 | 8.0 | 0.6 |
| Benchmark | 0.0 | 0.0 | 0.0 | 0.0 | 0.0 | 0.0 | 0.0 | 0.0 | 0.0 | 0.0 | 0.0 | 0.0 | 0.0 |

Note: Reliability is actual performance under full iBus (4 weeks data).

Minimum Standards and Benchmarks are those applicable under the new contract.

ROUTE 242 - FULL IBUS RESULTS BY TIME OF DAY QUARTER 4 14/15 TO QUARTER 3 15/16 (03/01/15 - 08/01/16)

MONDAY - FRIDAY

| Time Range | Expected Buses | Observed Buses | Observed Buses (%) | SWT (mins) | EWT (mins) | AWT (mins) | Probability of Waiting < 10 mins (%) | | | Probability of Waiting > 30 mins (%) | Long Gaps (%) | Maximum Gap (mins) |
|---------------|-------------------|-------------------|-----------------------|------------|------------|------------|--|------|-----|--|------------------|-----------------------|
| 05:00 - 07:00 | 32,347. | 30,725. | 95.0 | 4.45 | 0.84 | 5.29 | 88.5 | 11.2 | 0.3 | 0.0 | 0.7 | 33 |
| 07:00 - 10:00 | 84,661. | 82,570. | 97.5 | 3.64 | 1.15 | 4.78 | 90.3 | 9.2 | 0.4 | 0.1 | 2.4 | 69 |
| 10:00 - 13:00 | 78,548. | 77,080. | 98.1 | 3.86 | 1.03 | 4.89 | 90.3 | 9.1 | 0.5 | 0.1 | 1.8 | 59 |
| 13:00 - 16:00 | 75,526. | 74,753. | 99.0 | 3.97 | 0.95 | 4.92 | 90.3 | 9.2 | 0.4 | 0.1 | 1.5 | 60 |
| 16:00 - 19:00 | 76,977. | 74,468. | 96.7 | 3.95 | 1.11 | 5.06 | 89.3 | 10.0 | 0.6 | 0.1 | 2.0 | 55 |
| 19:00 - 22:00 | 70,500. | 69,892. | 99.1 | 4.19 | 1.14 | 5.33 | 86.4 | 12.7 | 0.7 | 0.1 | 2.1 | 59 |
| 22:00 - 24:00 | 39,646. | 38,839. | 98.0 | 5.00 | 1.16 | 6.16 | 81.4 | 17.2 | 1.2 | 0.3 | 1.5 | 54 |
| Locations | 458,205. | 448,327. | 97.8 | 3.96 | 1.07 | 5.03 | 89.2 | 10.1 | 0.5 | 0.1 | 1.9 | 69 |

SATURDAY

| Time Range | Expected Buses | Observed Buses | Observed Buses (%) | SWT (mins) | EWT (mins) | AWT (mins) | Probability of Waiting < 10 mins (%) | Probability of Waiting 10-20 mins (%) | | Probability of Waiting > 30 mins (%) | Long Gaps (%) | Maximum Gap (mins) |
|---------------|-------------------|-------------------|-----------------------|------------|------------|------------|--|---|-----|--|------------------|-----------------------|
| 05:00 - 07:00 | 4,803. | 4,829. | 100.5 | 6.00 | 0.40 | 6.40 | 80.6 | 19.0 | 0.4 | 0.0 | 0.2 | 30 |
| 07:00 - 10:00 | 15,068. | 14,762. | 98.0 | 4.23 | 0.78 | 5.02 | 90.0 | 9.6 | 0.3 | 0.0 | 0.9 | 36 |
| 10:00 - 13:00 | 16,952. | 16,739. | 98.7 | 3.70 | 0.85 | 4.55 | 92.9 | 6.7 | 0.3 | 0.1 | 1.3 | 57 |
| 13:00 - 16:00 | 16,400. | 16,032. | 97.8 | 3.76 | 1.16 | 4.93 | 89.7 | 9.6 | 0.6 | 0.1 | 2.3 | 43 |
| 16:00 - 19:00 | 16,491. | 15,848. | 96.1 | 3.79 | 1.28 | 5.07 | 88.1 | 11.1 | 0.7 | 0.1 | 2.7 | 53 |
| 19:00 - 22:00 | 13,100. | 12,845. | 98.1 | 4.69 | 1.45 | 6.14 | 80.5 | 17.5 | 1.7 | 0.3 | 2.6 | 70 |
| 22:00 - 24:00 | 8,078. | 7,492. | 92.7 | 5.00 | 1.75 | 6.75 | 74.9 | 21.8 | 2.5 | 0.7 | 3.3 | 48 |
| Locations | 90,892. | 88,547. | 97.4 | 4.06 | 1.13 | 5.19 | 87.8 | 11.3 | 0.8 | 0.2 | 2.1 | 70 |

SUNDAY AND BANK HOLIDAYS

| Time Range | Expected Buses | Observed Buses | Observed Buses (%) | SWT (mins) | EWT (mins) | AWT (mins) | Probability of Waiting < 10 mins (%) | | Probability of Waiting 20-30 mins (%) | | Long Gaps (%) | Maximum Gap (mins) |
|---------------|-------------------|-------------------|-----------------------|------------|------------|------------|--|------|---|-----|------------------|-----------------------|
| 05:00 - 07:00 | 4,625. | 4,508. | 97.5 | 7.37 | 0.54 | 7.91 | 69.0 | 29.0 | 1.8 | 0.3 | 0.5 | 56 |
| 07:00 - 10:00 | 12,029. | 11,958. | 99.4 | 5.77 | 0.66 | 6.43 | 80.1 | 19.3 | 0.6 | 0.1 | 0.2 | 60 |
| 10:00 - 13:00 | 14,463. | 14,279. | 98.7 | 4.90 | 0.59 | 5.49 | 87.6 | 12.2 | 0.2 | 0.0 | 0.3 | 37 |
| 13:00 - 16:00 | 14,262. | 14,181. | 99.4 | 4.97 | 0.71 | 5.69 | 86.0 | 13.4 | 0.5 | 0.1 | 0.6 | 51 |
| 16:00 - 19:00 | 14,550. | 14,221. | 97.7 | 4.93 | 0.89 | 5.83 | 85.0 | 14.0 | 0.6 | 0.3 | 1.0 | 76 |
| 19:00 - 22:00 | 14,614. | 14,616. | 100.0 | 4.88 | 0.99 | 5.87 | 83.7 | 15.5 | 0.7 | 0.1 | 0.9 | 59 |
| 22:00 - 24:00 | 9,530. | 9,428. | 98.9 | 5.05 | 0.63 | 5.68 | 85.7 | 14.0 | 0.3 | 0.0 | 0.3 | 32 |
| Locations | 84,073. | 83,191. | 99.0 | 5.08 | 0.75 | 5.83 | 84.8 | 14.6 | 0.5 | 0.1 | 0.6 | 76 |

ALL DAYS

| Time Range | Expected Buses | Observed Buses | Observed Buses (%) | SWT (mins) | EWT (mins) | AWT (mins) | Probability of Waiting < 10 mins (%) | | | Probability of Waiting > 30 mins (%) | Long Gaps (%) | Maximum Gap (mins) |
|---------------|-------------------|-------------------|-----------------------|------------|------------|------------|--|------|-----|--|------------------|-----------------------|
| 05:00 - 07:00 | 41,775. | 40,062. | 95.9 | 4.81 | 0.78 | 5.59 | 86.3 | 13.2 | 0.4 | 0.0 | 0.6 | 56 |
| 07:00 - 10:00 | 111,758. | 109,290. | 97.8 | 3.79 | 1.09 | 4.89 | 89.7 | 9.8 | 0.4 | 0.1 | 2.2 | 69 |
| 10:00 - 13:00 | 109,963. | 108,098. | 98.3 | 3.96 | 0.94 | 4.91 | 90.4 | 9.1 | 0.4 | 0.1 | 1.6 | 59 |
| 13:00 - 16:00 | 106,188. | 104,966. | 98.8 | 4.06 | 0.95 | 5.01 | 89.7 | 9.7 | 0.5 | 0.1 | 1.5 | 60 |
| 16:00 - 19:00 | 108,018. | 104,537. | 96.8 | 4.03 | 1.11 | 5.14 | 88.7 | 10.5 | 0.6 | 0.1 | 2.0 | 76 |
| 19:00 - 22:00 | 98,214. | 97,353. | 99.1 | 4.34 | 1.17 | 5.51 | 85.3 | 13.7 | 0.9 | 0.1 | 2.1 | 70 |
| 22:00 - 24:00 | 57,254. | 55,759. | 97.4 | 5.01 | 1.18 | 6.19 | 80.9 | 17.5 | 1.3 | 0.3 | 1.6 | 54 |
| Locations | 633,170. | 620,065. | 97.9 | 4.09 | 1.04 | 5.13 | 88.6 | 10.7 | 0.6 | 0.1 | 1.8 | 76 |

ROUTE N242 - FULL IBUS RESULTS BY TIME OF DAY QUARTER 4 14/15 TO QUARTER 3 15/16 (03/01/15 - 08/01/16)

MONDAY - FRIDAY

| Time Range | Expected Buses | Observed Buses | Observed Buses (%) | Linked Buses (%) | On Time (%) | Non Arrival / Not Linked (%) | Early (%) | Late (%) |
|------------------|-------------------|-------------------|-----------------------|---------------------|-------------|------------------------------------|-----------|----------|
| 00:00 - 05:00 | 34,633. | 34,275. | 99.0 | 99.2 | 96.9 | 1.0 | 0.6 | 1.5 |
| All Locations | 34,633. | 34,275. | 99.0 | 99.2 | 96.9 | 1.0 | 0.6 | 1.5 |

SATURDAY

| | Expected | Observed | Observed | Linked Buses | | Non Arrival / Not Linked | | |
|------------------|----------|----------|-----------|--------------|-------------|-----------------------------|-----------|----------|
| Time Range | Buses | Buses | Buses (%) | (%) | On Time (%) | (%) | Early (%) | Late (%) |
| 00:00 - 05:00 | 9,351. | 9,179. | 98.2 | 97.7 | 87.7 | 2.6 | 1.0 | 8.8 |
| All Locations | 9,351. | 9,179. | 98.2 | 97.7 | 87.7 | 2.6 | 1.0 | 8.8 |

SUNDAY AND BANK HOLIDAYS

| Time Range | Expected Buses | Observed Buses | Observed Buses (%) | Linked Buses (%) | On Time (%) | Non Arrival / Not Linked (%) | Early (%) | Late (%) |
|------------------|-------------------|-------------------|-----------------------|---------------------|-------------|------------------------------------|-----------|----------|
| 00:00 - 05:00 | 9,985. | 9,765. | 97.8 | 96.7 | 82.4 | 4.1 | 1.1 | 12.4 |
| All Locations | 9,985. | 9,765. | 97.8 | 96.7 | 82.4 | 4.1 | 1.1 | 12.4 |

ALL DAYS

| Time Range | Expected Buses | Observed Buses | Observed Buses (%) | Linked Buses (%) | On Time (%) | Non Arrival / Not Linked (%) | Early (%) | Late (%) |
|------------------|-------------------|-------------------|-----------------------|------------------|-------------|------------------------------------|-----------|----------|
| 00:00 - 05:00 | 53,969. | 53,219. | 98.6 | 98.5 | 91.4 | 2.1 | 0.8 | 5.7 |
| All Locations | 53,969. | 53,219. | 98.6 | 98.5 | 91.4 | 2.1 | 0.8 | 5.7 |

TRANCHE 552

 Route
 242 and N242

 Service change
 33377

 Date
 15/06/2013

Reason for Issue Diversion due to The Narrow Way closure

QSI Points are highlighted.

| iming Point | | OUT DIRECTION | | |
|-------------|--------------|-------------------------------------|--------|-------|
| Code | Stop Number | S top Name | Metres | Miles |
| HMTHWS | BP4166 | Homerton Hospital / Wardle Street | | |
| | BP3801 | Brooksby's Walk / Homerton Station | 290 | 0.18 |
| | BP1819 | Chatsworth Road / Clifden Road | 323 | 0.20 |
| | 34466 | Redwald Road | 397 | 0.25 |
| | 34468 | Mandeville Street / Gilpin Road | 343 | 0.21 |
| | 34470 | Mandeville Community Primary Schoo | 235 | 0.15 |
| CLPKMF | BP1820 | Millfields Road | 292 | 0.18 |
| | BP1822 | Chatsworth Road | 368 | 0.23 |
| | BP1823 | Median Road | 420 | 0.26 |
| | 931 | Lower Clapton Road | 274 | 0.17 |
| | BP3203 | Hackney Baths | 134 | 0.08 |
| | 2271 | C lapton S quare | 163 | 0.10 |
| | BP 5529 | Dalston Lane | 331 | 0.21 |
| HCKCAR | BP4921 | Hackney Central Station | 417 | 0.26 |
| | 308 | Graham Road / Hackney Central | 227 | 0.14 |
| | BP5484 | R oyal Oak R oad | 338 | 0.21 |
| | 1115 | Greenwood Road | 206 | 0.13 |
| | 782 | Queensbridge Road / Dalston Lane | 286 | 0.18 |
| DALSJC | BP5193 | Dalston Junction Station | 340 | 0.21 |
| | 2095 | Kingsland Road / Forest Road | 374 | 0.23 |
| | 1111 | Middleton Road | 341 | 0.21 |
| | BP3454 | Haggerston Station / Downham Road | 346 | 0.21 |
| | 2103 | Laburnum Street | 292 | 0.18 |
| | 2105 | St Leonard's Hospital | 194 | 0.12 |
| | 2107 | Hoxton Station / Geffrye Museum | 269 | 0.17 |
| | BP 1323 | Falkirk Street | 195 | 0.12 |
| | 13454 | S horeditch Church | 196 | 0.12 |
| SHORCH | 33346 | Shoreditch High Street Station | 339 | 0.21 |
| SHOREH | 20803 | Commercial Street / Worship Street | 349 | 0.21 |
| | 2113 | Primrose Street | 249 | 0.15 |
| LVSTBG | 2115 | Liverpool S treet S tation | 229 | 0.13 |
| 243100 | BP1576 | Wormwood Street | 229 | 0.14 |
| | 8608 | Old Broad Street | 326 | 0.18 |
| BANKSNY | 8590 | Poultry / Bank Station | 422 | 0.20 |
| TNICANIAC | 8590 8556 | ** | 269 | 0.26 |
| SPLSSN | BP3442 | Bread Street St Paul's Station | 269 | 0.17 |
| 24F22M | | | | |
| | 1156 | City Thameslink Station | 337 | 0.21 |
| | 8571 | Holborn Circus | 280 | 0.17 |
| | 2019 | Holborn Circus / Fetter Lane | 165 | 0.10 |
| | 8420 | Chancery Lane Station | 252 | 0.16 |
| | 1473 | Brownlow S treet | 188 | 0.12 |
| HOLBSN | 1057 | Holborn Station | 254 | 0.16 |
| | 20394 | High Holborn | 212 | 0.13 |
| | BP1340 | Drury Lane | 222 | 0.14 |
| TCTRSG | BP4925 | St Giles High Street | 241 | 0.15 |
| | | Total Route Mileage - Out Direction | 12495 | 7.76 |

| ning Point Code | Stop Number | S top Name | Metres | Miles |
|--------------------|-------------|---|--------|-------|
| TCTRNO | 14456 | New Oxford S treet | | |
| | 29844 | Museum Street | 264 | 0.16 |
| HOLBSN | 33107 | Procter Street | 491 | 0.31 |
| | 8419 | Brownlow Street | 341 | 0.21 |
| | 1472 | Chancery Lane Station | 209 | 0.13 |
| | 20628 | Holborn Circus / Fetter Lane | 182 | 0.11 |
| | 2018 | Holborn Circus | 250 | 0.16 |
| | 1157 | City Thameslink Station | 182 | 0.11 |
| SPLSSN | 8586 | King Edward Street | 301 | 0.19 |
| | BP5575 | S t P aul's S tation | 464 | 0.29 |
| ANKSNY | 10352 | Bank Station / Poultry | 300 | 0.19 |
| | 8606 | Bank Station /Threadneedle Street | 266 | 0.17 |
| | 8607 | Old Broad Street | 190 | 0.12 |
| | BP1575 | Wormwood Street | 305 | 0.19 |
| VSTBG | 37641 | Liverpool S treet S tation | 292 | 0.18 |
| | 2114 | Primrose Street | 224 | 0.14 |
| | 4816 | S horeditch High S treet S tation | 266 | 0.17 |
| | BP3476 | Shoreditch High St / Bethnal Green Rd | 252 | 0.16 |
| HORCH | BP3475 | S horeditch Church | 188 | 0.12 |
| | 29596 | Kingsland Road / Waterson Street | 293 | 0.18 |
| | 2108 | Hoxton Station / Geffrye Museum | 128 | 0.08 |
| | BP4547 | Pearson Street | 355 | 0.22 |
| | 2104 | St Leonard's Hospital | 130 | 0.08 |
| | 36853 | Laburnum S treet | 176 | 0.11 |
| | 29730 | Haggerston Station / Downham Road | 290 | 0.18 |
| | 4670 | Middleton Road | 359 | 0.22 |
| | 2096 | Dalston Junction Station | 345 | 0.21 |
| DALSJC | 14219 | Dalston Lane / Dalston Junction Station | 325 | 0.20 |
| | 783 | Graham Road / Stannard Road | 414 | 0.26 |
| | 1114 | Greenwood Road | 272 | 0.17 |
| | 2648 | Royal Oak Road | 261 | 0.16 |
| | 20997 | Mare Street | 316 | 0.20 |
| ICKCAR | 37257 | Hackney Central Station | 246 | 0.15 |
| | 129 | Amhurst Road / Hackney Downs Station | 138 | 0.09 |
| | 35675 | Clarence Road / Narrow Way | 365 | 0.23 |
| | 33707 | Hackney Baths | 269 | 0.17 |
| | 29522 | owers croft Road / Lower Clapton Roac | 333 | 0.21 |
| | BP1824 | C hatsworth R oad | 475 | 0.30 |
| CLPKMF | 34838 | Millfields Road / Clapton Park | 256 | 0.16 |
| | 34472 | Oswald Street | 321 | 0.20 |
| | 34469 | Mandeville Street | 265 | 0.16 |
| | 34467 | Daubeney Road | 267 | 0.17 |
| | 34465 | Redwald Road | 295 | 0.18 |
| | BP 1825 | Brooksby's Walk | 387 | 0.24 |
| MTHHG | BP 1818 | Homerton Hospital | 252 | 0.16 |
| | | | | |
| | | Total Route Mileage - Back Direction | 12500 | 7.77 |
| | | | Metres | Miles |

Transport for London -QSI Points and Live Mileage List

v2.0 - Mileage directly imported from Caesar

Metres Miles

TRANCHE 552 Homerton Hospital - St.Paul's

Route 242 and N242 (OPTION 2)

 Service change
 33377

 Date
 15/06/2013

Reason for Issue Diversion due to The Narrow Way closure

QSI Points are highlighted.

| ming Point | | OUT DIRECTION | | |
|------------|-------------|------------------------------------|--------|-------|
| Code | Stop Number | Stop Name | Metres | Miles |
| HMTHWS | BP4166 | Homerton Hospital / Wardle Street | | |
| | BP3801 | Brooksby's Walk / Homerton Station | 290 | 0.18 |
| | BP1819 | Chatsworth Road / Clifden Road | 323 | 0.20 |
| | 34466 | Redwald Road | 397 | 0.25 |
| | 34468 | Mandeville Street / Gilpin Road | 343 | 0.21 |
| | 34470 | Mandeville Community Primary Schoo | 235 | 0.15 |
| CLPKMF | BP1820 | Millfields Road | 292 | 0.18 |
| | BP1822 | C hats worth R oad | 368 | 0.23 |
| | BP1823 | Median Road | 420 | 0.26 |
| | 931 | Lower Clapton Road | 274 | 0.17 |
| | BP3203 | Hackney Baths | 134 | 0.08 |
| | 2271 | C lapton S quare | 163 | 0.10 |
| | BP5529 | Dalston Lane | 331 | 0.21 |
| HCKCAR | BP4921 | Hackney Central Station | 417 | 0.26 |
| | 308 | Graham Road / Hackney Central | 227 | 0.14 |
| | BP5484 | Royal Oak Road | 338 | 0.21 |
| | 1115 | Greenwood Road | 206 | 0.13 |
| | 782 | Queensbridge Road / Dalston Lane | 286 | 0.18 |
| DALSJC | BP5193 | Dalston Junction Station | 340 | 0.21 |
| | 2095 | Kingsland Road / Forest Road | 374 | 0.23 |
| | 1111 | Middleton Road | 341 | 0.21 |
| | BP3454 | Haggerston Station / Downham Road | 346 | 0.21 |
| | 2103 | Laburnum S treet | 292 | 0.18 |
| | 2105 | St Leonard's Hospital | 194 | 0.12 |
| | 2107 | Hoxton Station / Geffrye Museum | 269 | 0.17 |
| | BP1323 | Falkirk Street | 195 | 0.12 |
| | 13454 | S horeditch Church | 196 | 0.12 |
| SHORCH | 33346 | S horeditch High S treet S tation | 339 | 0.21 |
| | 20803 | Commercial Street / Worship Street | 349 | 0.22 |
| | 2113 | Primrose Street | 249 | 0.15 |
| LVSTBG | 2116 | Liverpool S treet S tation | 229 | 0.14 |
| | BP1576 | Wormwood Street | 297 | 0.18 |
| | 8608 | Old Broad Street | 326 | 0.20 |
| BANKSNY | 8590 | Poultry / Bank Station | 422 | 0.26 |
| | 8556 | Bread Street | 269 | 0.17 |
| | 35432 | S t Paul's Station | 232 | 0.14 |
| SPLSKE | BP5593 | King Edward Street | 189 | 0.12 |
| | | | | |

| BACK DIRECTION | | | | | | |
|----------------------|-------------|---|--------|-------|--|--|
| Timing Point Code | Stop Number | S top Name | Metres | Miles | | |
| BARTMS | BP5594 | Little Britain | | | | |
| | BP5575 | St Paul's Station | 543 | 0.34 | | |
| BANKSNY | 10352 | Bank Station / Poultry | 300 | 0.19 | | |
| | 8606 | Bank Station /Threadneedle Street | 266 | 0.17 | | |
| | 8607 | Old Broad Street | 190 | 0.12 | | |
| | BP 1575 | Wormwood S treet | 305 | 0.19 | | |
| LVSTBG | 37641 | Liverpool S treet S tation | 292 | 0.18 | | |
| | 2114 | P rimrose S treet | 224 | 0.14 | | |
| | 4816 | S horeditch High S treet S tation | 266 | 0.17 | | |
| | BP3476 | Shoreditch High St/Bethnal Green Rd | 252 | 0.16 | | |
| SHORCH | BP3475 | S horeditch Church | 188 | 0.12 | | |
| | 29596 | Kingsland Road / Waterson Street | 293 | 0.18 | | |
| | 2108 | Hoxton Station / Geffrye Museum | 128 | 0.08 | | |
| | BP4547 | Pearson Street | 355 | 0.22 | | |
| | 2104 | St Leonard's Hospital | 130 | 0.08 | | |
| | 36853 | Laburnum S treet | 176 | 0.11 | | |
| | 29730 | Haggerston Station / Downham Road | 290 | 0.18 | | |
| | 4670 | Middleton Road | 359 | 0.22 | | |
| | 2096 | Dalston Junction Station | 345 | 0.21 | | |
| DALSJC | 14219 | Dalston Lane / Dalston Junction Station | 325 | 0.20 | | |
| | 783 | Graham Road / Stannard Road | 414 | 0.26 | | |
| | 1114 | Greenwood Road | 272 | 0.17 | | |
| | 2648 | Royal Oak Road | 261 | 0.16 | | |
| | 20997 | Mare S treet | 316 | 0.20 | | |
| HCKCAR | 37257 | Hackney Central Station | 246 | 0.15 | | |
| | 129 | Amhurst Road / Hackney Downs Station | 138 | 0.09 | | |
| | 35675 | Clarence Road / Narrow Way | 365 | 0.23 | | |
| | 33707 | Hackney Baths | 269 | 0.17 | | |
| | 29522 | Powers croft Road / Lower Clapton Roac | 333 | 0.21 | | |
| | BP1824 | C hats worth R oad | 475 | 0.30 | | |
| CLPKMF | 34838 | Millfields Road / Clapton Park | 256 | 0.16 | | |
| | 34472 | Oswald S treet | 321 | 0.20 | | |
| | 34469 | Mandeville S treet | 265 | 0.16 | | |
| | 34467 | Daubeney Road | 267 | 0.17 | | |
| | 34465 | Redwald Road | 295 | 0.18 | | |
| | BP1825 | Brooksby's Walk | 387 | 0.24 | | |
| HMTHHG | BP1818 | Homerton Hospital | 252 | 0.16 | | |
| | | | | | | |
| | | Total Route Mileage - Back Direction | 10359 | 6.44 | | |
| | | | | | | |