## 7. Service Specification

### Route: H17

## Contract Reference: QC61306

This Service Specification forms section 7 of the ITT and should be read in conjunction with the ITT document, Version 1 dated 29 September 2011.

You are formally invited to tender for the provision of the bus service detailed below and in accordance with this Service Specification. Tenderers must ensure that a Compliant Tender is submitted and this will only be considered for evaluation if all parts of the Tender documents, as set out in section 11, have been received by the Corporation by the Date of Tender. The Tender must be fully completed in the required format, in accordance with the Instructions to Tenderers. A Compliant Tender must comply fully with the requirements of the Framework Agreement; adhere to the requirements of the Service Specification; and reflect the price of operating the Services with new vehicles.

Route Number	H17
Terminus Points	Harrow, Bus Station and Wembley Central,
	Montrose Crescent
Contract Basis	Incentivised
Commencement Date	1 <sup>st</sup> September 2018
Vehicle Type	60 capacity, dual door, single deck vehicles,
	minimum 10.8m long, subject to a satisfactory
	route test
Current Maximum Approved	10.2 metres long and 2.44 metres wide
Dimensions	
New Vehicles Mandatory	Yes
Hybrid Price Required	No
Sponsored Route	No
Advertising Rights	Operator
Minimum Performance Standard	Departing on Time - No less than 86%
Extension Threshold	Departing on Time Threshold - 88%
Minimum Operated Mileage	No less than 98%
Standard	

The Date of Tender for this ITT is: No later than 12 Noon on Monday 16<sup>th</sup> October 2017.

Tenderers should refer to section 3 of Part A for the Service Specification Explanatory Notes and Appendix B of section 5 for the Example Service Specification of the ITT document.

## **SERVICE SPECIFICATION**

- 1) SERVICE SPEC ROUTE SPECIFICATION INFORMATION
- 2) NOTES
- 3) SCHEDULE REQUIREMENTS & PINCHPOINTS
- 4) OPERATIONAL CONSIDERATIONS
- 5) ROUTE RECORD, CURRENT PERFORMANCE, QSI BY TIME OF DAY, IBUS MILEAGE & QSI POINTS

### 2) NOTES

#### Proposed Changes:

At this time, the Corporation expects to implement a change to the existing service prior to the commencement of the new Route Agreement for Route No. H17.

• Ex Wembley Central, Montrose Crescent one Mondays to Fridays Schooldays AM peak flow journey is specified to provide a frequency of every 10 minutes between 0725 and 0825 to arrive at Clementine Churchill Hospital between 0745 and 0845.

Tenderers should note that the following alterations (subject to consultation) are proposed as part of this Service Specification for introduction with the new Route Agreement:

- Ex Harrow, Bus Station, one Mondays to Fridays Schooldays AM peak flow journey is specified to provide a frequency of every 10 minutes between 0745 and 0845.
- 60 capacity, dual door, single deck vehicles, minimum 10.8m long are specified, subject to a satisfactory route test.

**Operators should provide the following prices:** 

1. Annual diesel price - based on minimum 5 year contract.

Tenderers are encouraged to offer alternative vehicle options in accordance with Part 9 of their tender, including but not limited to:

- 1. Modifications to reduce emissions and fuel consumption (including energy storage, engine stop/start and/or energy efficient components).
- 2. Zero emission vehicles (e.g. electric or fuel cell).
- 3. Existing vehicles.

### 3) SCHEDULE REQUIREMENTS & PINCHPOINTS

#### 3.1) MONDAY TO FRIDAY SCHEDULE REQUIREMENTS & PINCHPOINTS

Harrow, Bus	Station to Weml	bley Central,	Wembley Central, Montrose Crescent to				
Montrose Cre	scent		Harrow, Bus Station				
First departur	e no later than	0545.	First departure	no later than 0	550.		
0540 - 0705	Every 20 minu	tes	0545 - 0630	Every 20 minu	ites		
0706 - 0720	Every 15 minu	tes	0631 - 0700	Every 15 minu	ites		
0721 - 0910	Every 12 minu	tes	0701 - 0900	Every 12 minutes			
0911 - 1500	Every 15 minu	tes	0901 - 1500	Every 15 minutes			
1501 - 1735	Every 12 minu	tes	1501 - 1730	Every 12 minutes			
1736 - 1905	Every 15 minu	tes	1731 - 1915	Every 15 minutes			
1906 - 0010	Every 20 minu	tes	1916 - 0020	Every 20 minu	ites		
Last departur	e no earlier thar	า 0005.	Last departure no earlier than 0015.				
Pinchpoints							
Sudbury Hill	0730 - 0905	12 minutes	Sudbury Hill	0715 - 0915	12 minutes		
Station	1515 - 1630	15 minutes	Station	1515 - 1630	15 minutes		

## 3.2) MONDAY TO FRIDAY SCHOOLDAYS SCHEDULE REQUIREMENTS & PINCHPOINTS

Harrow, Bus	Station to Weml	bley Central,	Wembley Central, Montrose Crescent to					
Montrose Cre	escent	-	Harrow, Bus Station					
First departur	e no later than	0545.	First departure	e no later than 0	550.			
0540 - 0705	Every 20 minu	tes	0545 - 0630	Every 20 minu	ites			
0706 - 0720	Every 15 minu	tes	0631 - 0700	Every 15 minu	ites			
0721 - 0745	Every 12 minu	tes	0701 - 0725	Every 12 minu	ites			
0746 - 0845	Every 10 minu	ites	0726 - 0825*	Every 10 minu	ites			
0846 - 0910	Every 12 minu	tes	0826 - 0900	Every 12 minutes				
0911 - 1500	Every 15 minu	tes	0901 - 1500	Every 15 minutes				
1501 - 1735	Every 12 minu	tes	1501 - 1730	Every 12 minu	Every 12 minutes			
1736 - 1905	Every 15 minu	tes	1731 - 1915	Every 15 minutes				
1906 - 0010	Every 20 minu	tes	1916 - 0020	Every 20 minu	ites			
Last departur	e no earlier thar	า 0005.	Last departure no earlier than 0015.					
Pinchpoints								
Sudbury Hill	0735 - 0800	12 minutes	Sudbury Hill	0715 - 0740	12 minutes			
Station	0801 - 0900	10 minutes	Station	0741 - 0840	10 minutes			
	1515 - 1630	15 minutes		0841 - 0915 12 minute				
				1515 - 1630	15 minutes			

\* Ex Wembley Central, Montrose Crescent, buses should be scheduled to be no more than every 10 minutes apart at Clementine Churchill Hospital between 0745 and 0845.

### 3) SCHEDULE REQUIREMENTS & PINCHPOINTS - continued

## 3.2) SATURDAY AND GOOD FRIDAY SCHEDULE REQUIREMENTS & PINCHPOINTS

Harrow, Bus	Station to Weml	bley Central,	Wembley Central, Montrose Crescent to				
Montrose Cre	scent	-	Harrow, Bus Station				
First departur	e no later than	0545.	First departure	no later than 0	550.		
0540 - 0745	Every 30 minu	tes	0545 - 0750	Every 30 minu	tes		
0746 - 0905	Every 20 minu	tes	0751 - 0910	Every 20 minutes			
0906 - 1805	Every 15 minu	tes	0911 - 1855	Every 15 minutes			
1806 - 0010	Every 20 minu	tes	1856 - 0020	Every 20 minutes			
Last departur	e no earlier thar	า 0005.	Last departure no earlier than 0015.				
Pinchpoints							
Sudbury Hill	0915 - 1115	15 minutes	Sudbury Hill	0925 - 1110	15 minutes		
Station			Station				

## 3.3) SUNDAY AND PUBLIC HOLIDAY SCHEDULE REQUIREMENTS & PINCHPOINTS

Harrow, Bus	Station to Wem	bley Central,	Wembley Central, Montrose Crescent to					
Montrose Cre	escent		Harrow, Bus Station					
First departur	e no later than	0635.	First departure	e no later than 0	635.			
0630 - 0905	Every 30 minu	tes	0630 - 1005	Every 30 minutes				
0906 - 0010	Every 20 minu	tes	1006 - 0020	Every 20 minutes				
Last departur	e no earlier thai	า 0005.	Last departure no earlier than 0015.					
Pinchpoints								
Sudbury Hill	1015 - 1135	20 minutes	Sudbury Hill	1020 - 1140	20 minutes			
Station			Station					

Tenderers must identify the cost of the Boxing Day element of this service separately.

#### 4) **OPERATIONAL CONSIDERATIONS**

- 4.1) Route No. H17 can suffer unpredictable traffic delays in the Harrow and Wembley areas.
- 4.2) The two town centres of Harrow and Wealdstone, the Station Road corridor linking the two centres and the industrial land and open spaces surrounding Wealdstone, including the Kodak site, Headstone Manor and the Harrow Leisure Centre will be re-generated. This may have an impact on demand on Route No. H17. In addition, there may be changes to road infrastructure and bus priority which may have an impact on Route No. H17.
- 4.3) Construction work on the re-development of Harrow Bus Station is expected to begin in 2018/19. This is expected to have an impact on Route No. H17.
- 4.4) The Harrow and Wealdstone area has been designated as a London Plan Opportunity Area and Harrow is one of the Mayors Housing Zones.

#### 5) ROUTE RECORD, CURRENT PERFORMANCE, QSI BY TIME OF DAY, IBUS MILEAGE & QSI POINTS

- 5.1) ROUTE RECORD As per Busnet printout.
- 5.2) CURRENT PERFORMANCE As per current print out.
- 5.3) QSI BY TIME OF DAY As per current print out.
- 5.4) IBUS MILEAGE & QSI POINTS As per current print out.

## LONDON BUSES - ROUTE DESCRIPTION

## **ROUTE H17: Harrow Bus Station - Wembley Central, Montrose Crescent**

Date of Structural Change: 1 September 2018.Date of Service Change: 1 September 2018.Reason for Issue: New Tender.

## STREETS TRAVERSED

**Towards Wembley Central, Montrose Crescent:** Harrow Bus Station, College Road, Station Road, Peterborough Road, Harrow High Street, London Road, Sudbury Hill, Greenford Road, Whitton Avenue East, Bridgewater Road, Harrow Road, Chaplin Road, Ealing Road, Montrose Crescent.

**Towards Harrow Bus Station:** Montrose Crescent, Station Grove, Union Road, Ealing Road, Chaplin Road, Harrow Road, Bridgewater Road, Whitton Avenue East, Greenford Road, Sudbury Hill, London Road, Harrow High Street, Peterborough Road, Station Road, College Road, Harrow Bus Station.

## AUTHORISED STANDS, CURTAILMENT POINTS, & BLIND DESCRIPTIONS

Please note that only stands, curtailment points, & blind descriptions as detailed in this contractual document may be used.

## HARROW BUS STATION, COLLEGE ROAD

Public stand for 2 buses on north side of College Road outside No. 66 opposite Harrow Bus Station and extending 20 metres east.

Buses proceed from Harrow Bus Station via College Road to stand, departing via College Road to Harrow Bus Station. Set down in Harrow Bus Station, at Stop E (R0839 - Harrow Bus Station, Last Stop on LOR: R0839 - Harrow Bus Station) and pick up in Harrow Bus Station, at Stop C (R0841 - Harrow Bus Station, First Stop on LOR: R0841 - Harrow Bus Station).

AVAILABILITY: OPERATING RESTRICTIONS:	At any time. No more than 1 bus on Route H17 should be scheduled
	to stand at any one time.
MEAL RELIEFS:	No meal relief vehicles to stand at any time.
FERRY VEHICLES:	No ferry vehicles to park on stand at any time.
BLIND DISPLAY:	Harrow.
OTHER INFORMATION:	Toilet facilities available (24 hours).

#### SUDBURY, BRIDGEWATER ROAD (from Harrow Bus Station)

Buses proceed from Bridgewater Road via Harrow Road departing to Bridgewater Road. Set down in Bridgewater Road, at Stop H (CW15 - Colyton Close, Last Stop on LOR: CW15 - Colyton Close) and pick up in Bridgewater Road, at Stop I (CW16 - Colyton Close, First Stop on LOR: CW16 - Colyton Close).

AVAILABILITY: BLIND DISPLAY:

At any time. OPERATING RESTRICTIONS: Turning Point Only - Buses must not stand Sudbury.

#### SUDBURY HILL STATION (from Harrow Bus Station)

Buses proceed from Greenford Road via Oldfield Lane North and Unnamed Road departing to Greenford Road. Set down in Greenford Road, at Stop P (17118 - Sudbury Hill Station <>, Last Stop on LOR: 17118 - Sudbury Hill Station <>) and pick up in Greenford Road, at Stop C (R0123 - Gainsborough Gardens, First Stop on LOR: R0123 -Gainsborough Gardens).

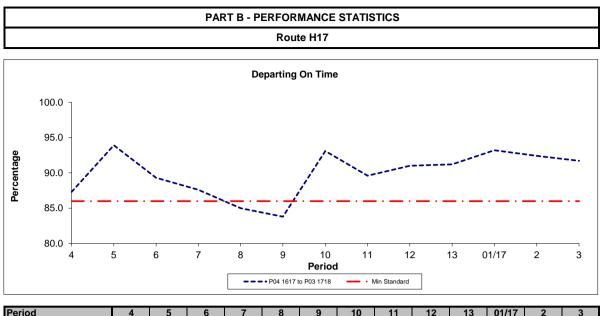
AVAILABILITY:	At any time.
OPERATING RESTRICTIONS:	Turning Point Only - Buses must not stand
BLIND DISPLAY:	Sudbury Hill.

#### WEMBLEY CENTRAL, MONTROSE CRESCENT

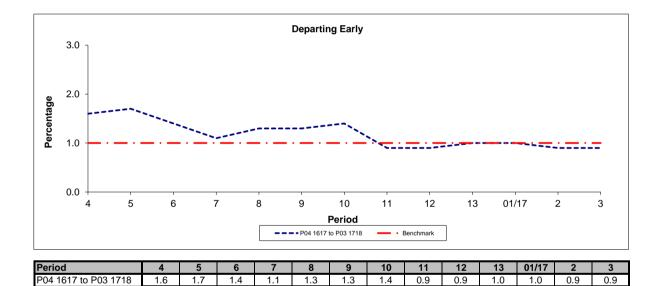
Public stand for two buses in Montrose Crescent commencing at a point 28 metres east of Curtis Lane, extending 25 metres west.

Buses proceed from Montrose Crescent direct to stand, departing to Montrose Crescent. Set down in Montrose Crescent, at Stop CP (BP4911 - Wembley Central Station <> #, Last Stop on LOR: BP4911 - Wembley Central Station <> #) and pick up in Montrose Crescent, at Stop CP (BP4911 - Wembley Central Station <> #, First Stop on LOR: BP4911 -Wembley Central Station <> #).

AVAILABILITY:	At any time.
OPERATING RESTRICTIONS:	No more than 1 bus on Route H17 should be scheduled
	to stand at any one time.
MEAL RELIEFS:	No meal relief vehicles to stand at any time.
FERRY VEHICLES:	No ferry vehicles to park on stand at any time.
BLIND DISPLAY:	Wembley Central.



Period	4	5	6	7	8	9	10	11	12	13	01/17	2	3
P04 1617 to P03 1718	87.3	93.9	89.3	87.6	85.0	83.8	93.1	89.6	91.0	91.2	93.2	92.4	91.7
Min Standard	86.0	86.0	86.0	86.0	86.0	86.0	86.0	86.0	86.0	86.0	86.0	86.0	86.0



Note :

Benchmark

Reliability is actual performance under full iBus (4 weeks data).

1.0

1.0

1.0

1.0

Minimum Standards and Benchmarks are those applicable under the new contract.

1.0

1.0

1.0

1.0

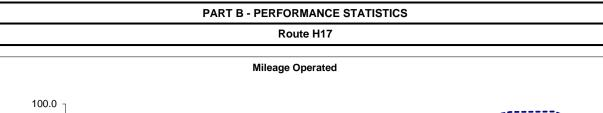
1.0

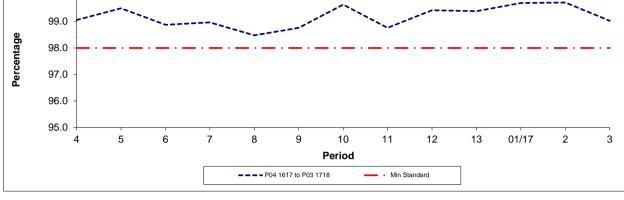
1.0

1.0

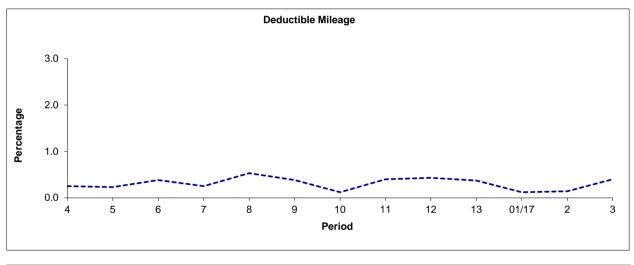
1.0

1.0

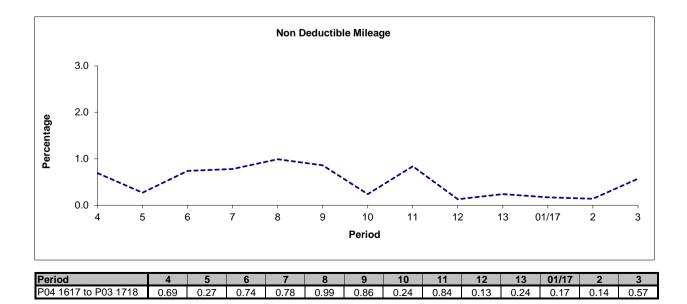




Period	4	5	6	7	8	9	10	11	12	13	01/17	2	3
P04 1617 to P03 1718	99.06	99.50	98.88	98.97	98.48	98.76	99.64	98.76	99.43	99.39	99.70	99.72	99.03
Min Standard	98.00	98.00	98.00	98.00	98.00	98.00	98.00	98.00	98.00	98.00	98.00	98.00	98.00



Period	4	5	6	7	8	9	10	11	12	13	01/17	2	3
P04 1617 to P03 1718	0.25	0.23	0.38	0.25	0.53	0.38	0.12	0.40	0.43	0.37	0.12	0.14	0.40



#### ROUTE H17 - FULL IBUS RESULTS BY TIME OF DAY QUARTER 2 16/17 TO QUARTER 1 17/18 (25/06/16 - 23/06/17)

#### MONDAY - FRIDAY

Time Range	Expected Buses	Observed Buses	Observed Buses (%)	Linked Buses (%)	On Time (%)	Non Arrival / Not Linked (%)	Early (%)	Late (%)
05:00 - 07:00	7,325	7,259	99.1	99.0	96.0	0.9	0.4	2.7
07:00 - 10:00	27,377	27,065	98.9	97.7	89.8	2.5	1.5	6.3
10:00 - 13:00	23,563	23,514	99.8	99.4	94.5	0.6	1.0	3.9
13:00 - 16:00	25,459	25,213	99.0	98.7	91.2	1.3	1.1	6.4
16:00 - 19:00	26,920	26,657	99.0	97.4	85.7	2.7	1.3	10.4
19:00 - 22:00	18,442	18,805	102.0	98.2	88.1	2.1	0.6	9.2
22:00 - 24:00	11,876	11,815	99.5	99.1	95.0	0.9	1.9	2.1
All Locations Summary	140,962	140,328	99.6	98.4	90.1	1.8	1.2	6.9

#### SATURDAY

Time Range	Expected Buses	Observed Buses	Observed Buses (%)	Linked Buses (%)	On Time (%)	Non Arrival / Not Linked (%)	Early (%)	Late (%)
05:00 - 07:00	1,084	1,039	95.8	99.1	97.6	0.9	0.1	1.5
07:00 - 10:00	3,453	3,468	100.4	98.7	94.9	1.3	0.5	3.2
10:00 - 13:00	4,910	4,836	98.5	99.1	90.7	0.9	1.3	7.1
13:00 - 16:00	4,893	4,761	97.3	95.1	77.1	4.9	1.1	17.0
16:00 - 19:00	4,688	4,616	98.5	96.0	82.5	4.3	1.1	12.1
19:00 - 22:00	3,637	3,714	102.1	97.9	85.8	2.1	0.8	11.3
22:00 - 24:00	2,504	2,484	99.2	99.1	94.2	1.0	0.9	3.9
All Locations Summary	25,169	24,918	99.0	97.5	85.8	2.8	1.0	10.4

#### SUNDAYS & BANK HOLIDAYS

Time Range	Expected Buses	Observed Buses	Observed Buses (%)	Linked Buses (%)	On Time (%)	Non Arrival / Not Linked (%)	Early (%)	Late (%)
05:00 - 07:00	467	464	99.4	99.6	97.6	0.4	0.2	1.7
07:00 - 10:00	2,883	2,911	101.0	99.9	98.3	0.1	0.6	1.0
10:00 - 13:00	3,988	4,020	100.8	99.8	95.9	0.2	1.6	2.4
13:00 - 16:00	4,018	4,032	100.3	98.5	87.7	1.5	1.8	9.0
16:00 - 19:00	4,076	4,095	100.5	98.6	92.5	1.5	1.6	4.4
19:00 - 22:00	3,904	3,985	102.1	99.0	92.2	1.0	1.2	5.6
22:00 - 24:00	2,698	2,683	99.4	99.7	95.5	0.5	2.3	1.8
All Locations Summary	22,034	22,190	100.7	99.2	92.8	1.0	1.5	4.8

#### ALL DAYS

Time Range	Expected Buses	Observed Buses	Observed Buses (%)	Linked Buses (%)	On Time (%)	Non Arrival / Not Linked (%)	Early (%)	Late (%)
05:00 - 07:00	8,876	8,762	98.7	99.1	96.2	0.9	0.3	2.6
07:00 - 10:00	33,713	33,444	99.2	98.0	90.6	2.3	1.4	5.8
10:00 - 13:00	32,461	32,370	99.7	99.4	94.0	0.6	1.1	4.2
13:00 - 16:00	34,370	34,006	98.9	98.2	88.8	1.8	1.2	8.2
16:00 - 19:00	35,684	35,368	99.1	97.3	85.9	2.7	1.3	10.0
19:00 - 22:00	25,983	26,504	102.0	98.3	88.2	2.0	0.7	9.1
22:00 - 24:00	17,078	16,982	99.4	99.2	95.0	0.9	1.8	2.4
All Locations Summary	188,165	187,436	99.6	98.4	89.8	1.9	1.2	7.1

# Transport for London - QSI Points and Live Mileage List

H17
16586
30 September 2009

QSI points are highlighted.

		OUT DIRECTION		
Timing Point Code	S top Number	Stop Name	Metres	Miles
HARRBS S	HARRBS S	HARROW BUS STATION		
HARRBS	R 0841 Harrow Bus Station		0	0.00
	37309	Harrow Town Centre	302	0.19
	15015	K enton R oad	235	0.15
	33539	K enton R oad	264	0.16
HARRSC	33538	Harrow S chool	403	0.25
	33536	Harrow Park	416	0.26
	M4	Roxeth Hill	234	0.15
CLCHHP	M2	Clementine Churchill Hospital	656	0.41
	CW13	Harrow Road	412	0.26
SDHLSN	17118	S udbury Hill S tation	429	0.27
	17160	Gainsborough Gardens	351	0.22
	17242	Ridding Lane	378	0.23
	17245	Rosewood Avenue	494	0.31
	17246	Allendale Road	454	0.28
	17248	S udbury Town S tation	267	0.17
SUDYGC	17250	S udbury Golf C lub	340	0.21
S D T N S A	CW15	C olyton C lose	414	0.26
	BP2398	Barham Park	538	0.33
	BP3486	Farm Avenue	286	0.18
	BP2397	Wembley Hospital	331	0.21
	BP3488	Ealing Road	416	0.26
WCENMC	BP4911	Wembley Central Station	192	0.12
WCENMC S	WCENMC S	Wembley Central, Montrose Crescent	0	0.00

TOTAL ROUTE MILEAGE - OUT DIRECTION	7812	4.85
	metres	miles

## **TRANCHE 613**

		BACK DIRECTION		
Timing Point Code	S top Number	Stop Name	Metres	Miles
WCENMC S	WCENMC S	Wembley Central, Montrose Crescent		
WCENMC	BP4911	Wembley Central Station	0	0.00
	BP1651	Ealing Road	324	0.20
	BP3487	S winderby R oad	234	0.15
	BP2396	Wembley Hospital	411	0.26
	BP3485	Fernwood Avenue	325	0.20
	2802	Bridgewater R oad	395	0.25
S D T N S A	CW16	Colyton Close	312	0.19
SUDYGC	17251	S udbury G olf C lub	353	0.22
	17249	S udbury Town S tation	362	0.22
	17247	Whitton Drive	409	0.25
	17244	R osewood Avenue	288	0.18
	17243	R idding Lane	491	0.31
	17241	Greenford Road	193	0.12
	R0123	Gainsborough Gardens	238	0.15
SDHLSN	17119	S udbury Hill S tation	161	0.10
	BP4379	S udbury Hill S tation	149	0.09
	R0189	S outh Vale	213	0.13
	CW14	Harrow Road	244	0.15
CLCHHP	M1	Clementine Churchill Hospital	401	0.25
	M3	R oxeth Hill	603	0.37
	33535	Harrow Park	254	0.16
HARRSC	33537	Harrow School	485	0.30
	15016	Kenton Road	639	0.40
	37310	Harrow Town Centre	174	0.11
HARRBS	R 0839	Harrow Bus Station	418	0.26
HARRBS S	HARRBS S	HARROW BUS STATION	0	0.00
тот	AL ROUTE MI	8076	5.02	
			metres	miles