# 7. Service Specification

Route: E7 Contract Reference: QC51904

This Service Specification forms section 7 of the ITT and should be read in conjunction with the ITT document, Version 1 dated 29 September 2011.

You are formally invited to tender for the provision of the bus service detailed below and in accordance with this Service Specification. Tenderers must ensure that a Compliant Tender is submitted and this will only be considered for evaluation if all parts of the Tender documents, as set out in section 11, have been received by the Corporation by the Date of Tender. The Tender must be fully completed in the required format, in accordance with the Instructions to Tenderers. A Compliant Tender must comply fully with the requirements of the Framework Agreement; adhere to the requirements of the Service Specification; and reflect the price of operating the Services with new vehicles.

Route Number	E7
Terminus Points	Ruislip Station and Ealing Broadway, Haven Green
Contract Basis	Incentivised
Commencement Date	28 <sup>th</sup> May 2016
Vehicle Type	60 capacity, dual door, single deck buses
Current Maximum Approved	10.2 metres long and 2.4 metres wide
Dimensions	
New Vehicles Mandatory	Yes
Hybrid Price Required	Yes
Sponsored Route	No
Advertising Rights	Operator
Minimum Performance Standard	Average Excess Wait Time - No more than 1.10
	minutes
Extension Threshold	Average Excess Wait Time Threshold – 1.00 minutes
Minimum Operated Mileage	No less than 98%
Standard	

The Date of Tender for this ITT is: No later than 12 Noon on Monday 29<sup>th</sup> June 2015

# **SERVICE SPECIFICATION**

- 1) SERVICE SPEC ROUTE SPECIFICATION INFORMATION
- 2) NOTES
- 3) SCHEDULE REQUIREMENTS & PINCHPOINTS
- 4) OPERATIONAL CONSIDERATIONS
- 5) ROUTE RECORD, CURRENT PERFORMANCE, QSI BY TIME OF DAY, IBUS MILEAGE & QSI POINTS

#### 2) NOTES

#### **Proposed Changes:**

At this time, no changes are proposed to the existing service for introduction prior to the commencement of the new Route Agreement for Route No. E7.

Tenderers should note that the following alterations (subject to consultation) are proposed as part of this Service Specification for introduction with the new Route Agreement:

- Mondays to Sundays evening frequencies are increased from every 30 minutes to every 20 minutes.
- 60 capacity, dual door, single deck buses of a minimum of 10.8 metres long buses will be specified, subject to a satisfactory route test.

Tenderers should note that if they are supplying an alternative price based on using existing vehicles, these must be refurbished in line with the revised specification dated 1st March 2014. This applies to all contracts awarded from Tranche 471 onwards.

#### Operators should provide the following prices:

- 1. Annual diesel price based on minimum 5 year contract.
- 2. Annual hybrid price based on minimum 5 year contract.
- 3. Annual hybrid price with upfront payment of capital difference between diesel and hybrid for 5 year contract.

Cash Free Boarding was extended throughout London from 6th July 2014. Submitted tender prices should fully reflect the cost saving accrued from this change. Tenderers should also indicate the approximate additional cost if cash fares were still to be accepted.

#### 3) SCHEDULE REQUIREMENTS & PINCHPOINTS

## 3.1) MONDAY TO FRIDAY SCHEDULE REQUIREMENTS & PINCHPOINTS

Ruislip Station	to Ealing Broad	way, Haven	Ealing Broadway, Haven Green to Ruislip					
Green	-	•	Station					
First departure	no later than C	500.	First departure	no later than 0	450.			
0455 - 0540	Every 20 minu	utes	0445 - 0555	Every 20 minu	utes			
0541 - 0610	Every 15 minu	utes	0556 - 0625	Every 15 minu	utes			
0611 - 2000	Every 12 mini	utes *	0626 – 2000	Every 12 minutes **				
2001 - 0055	Every 20 minu	utes	2001 - 0040 Every 20 minutes					
Last departure	no earlier than	0050.	Last departure no earlier than 0035.					
<b>Pinchpoints</b>								
Ruislip Road	0700 - 0800	12 minutes	Ruislip	0730 - 0830	12 minutes			
East, Argyle	1530 - 1630	12 minutes	Gardens	1530 - 1630	12 minutes			
Road			Station					

<sup>\*</sup>Journeys departing from Ruislip Station between 0950 and 1550 operate via Ruislip High Street and Wood Lane Waitrose.

# 3.2) SATURDAY AND GOOD FRIDAY SCHEDULE REQUIREMENTS & PINCHPOINTS

Ruislip Station Green	to Ealing Broad	lway, Haven	Ealing Broadway, Haven Green to Ruislip Station					
First departure	no later than C	500.	First departure	no later than 0	450.			
0455 - 0700	Every 30 minu	utes	0445 - 0720	Every 30 minu	utes			
0700 - 0800	Every 20 mini	utes	0721 - 0820	Every 20 minu	utes			
0801 - 1855	Every 12 minu	utes *	0821 - 1830	Every 12 minu	utes **			
1856 - 1910	Every 15 minu	utes	1831 - 1900 Every 15 minutes					
1911 - 0055	Every 20 mini	utes	1901 - 0040 Every 20 minutes					
Last departure	no earlier than	0050.	Last departure	no earlier than	0035.			
<b>Pinchpoints</b>								
Ruislip Road	0930 - 1130	12 minutes	Ruislip	0930 - 1130	12 minutes			
East, Argyle			Gardens					
Road			Station					

<sup>\*</sup>Journeys departing Ruislip Station between 0900 and 1810 operate via Ruislip High Street and Wood Lane Waitrose.

<sup>\*\*</sup>Journeys departing from Ealing Broadway, Haven Green between 0900 and 1500 operate via Wood Lane Waitrose and Ruislip High Street.

<sup>\*\*</sup>Journeys departing Ealing Broadway, Haven Green between 0825 and 1725 operate via Wood Lane Waitrose and Ruislip High Street.

#### 3) SCHEDULE REQUIREMENTS & PINCHPOINTS - continued

# 3.3) SUNDAY AND PUBLIC HOLIDAYS (EXCEPT GOOD FRIDAY AND CHRISTMAS DAY) SCHEDULE REQUIREMENTS & PINCHPOINTS

Ruislip Station	to Ealing Broad	lway, Haven	Ealing Broadway, Haven Green to Ruislip						
Green	_	-	Station						
First departure	no later than 0	600.	First departure	no later than 0	615.				
0600 - 0830	Every 30 minu	utes	0610 - 0815	Every 30 minutes					
0831 - 0055	Every 20 mini	utes *	0815 - 0040	Every 20 minu	utes **				
Last departure	no earlier than	0050.	Last departure no earlier than 0035.						
<b>Pinchpoints</b>									
Ruislip Road	1000 - 1200	20 minutes	Ruislip	1015 - 1215	20 minutes				
East, Argyle			Gardens						
Road			Station						

<sup>\*</sup>Journeys departing Ruislip Station between 0930 and 1710 operate via Ruislip High Street and Wood Lane Waitrose.

Tenderers must identify the cost of the Boxing Day element of this service separately.

#### 4) OPERATIONAL CONSIDERATIONS

- 4.1) Route No. E7 should interwork, where possible, with other bus services.
- 4.2) Route No. E7 can suffer from unpredictable traffic delays in the Ealing area
- 5) ROUTE RECORD, CURRENT PERFORMANCE, QSI BY TIME OF DAY, IBUS MILEAGE & QSI POINTS
- 5.1) ROUTE RECORD
  As per Busnet printout.
- 5.2) CURRENT PERFORMANCE As per current print out.
- 5.3) QSI BY TIME OF DAY As per current print out.
- 5.4) IBUS MILEAGE & QSI POINTS As per current print out.

<sup>\*\*</sup>Journeys departing Ealing Broadway, Haven Green between 0840 and 1700 operate via Wood Lane Waitrose and Ruislip High Street.

### **LONDON BUSES - ROUTE DESCRIPTION**

**ROUTE E7: Ruislip Station - Ealing Broadway, Haven Green** 

Date of Structural Change: 28 May 2016.

Date of Service Change: 28 May 2016.

Reason for Issue: New tender.

#### STREETS TRAVERSED

<u>Towards Ealing Broadway, Haven Green:</u> Station Approach, Pembroke Road, West End Road, Ruislip Road, White Hart Roundabout, Ruislip Road, The Broadway, Ruislip Road East, Argyle Road, Drayton Green Road, Uxbridge Road, New Broadway, Spring Bridge Road, Haven Green (West Side), Haven Green (North Side), Haven Green (East Side).

Special Journey towards Ealing Broadway, Haven Green between Pembroke Road and West End Road:

During shopping hours buses serve Wood Lane, Waitrose and operate from Pembroke Road, then via Ruislip High Street, Ickenham Road, Wood Lane rejoining line of route at West End Road.

<u>Towards Ruislip Station:</u> Haven Green (East Side), The Broadway, New Broadway, Uxbridge Road, Drayton Green Road, Argyle Road, Ruislip Road East, The Broadway, Ruislip Road, White Hart Roundabout, Ruislip Road, West End Road, Pembroke Road, Station Approach.

Special Journey towards Ruislip Station between West End Road and Pembroke Road: During shopping hours buses serve Wood Lane, Waitrose and operate from West End Road, then via Wood Lane, Ickenham Road, Ruislip High Street rejoining line of route at Pembroke Road.

### **AUTHORISED STANDS, CURTAILMENT POINTS, & BLIND DESCRIPTIONS**

Please note that only stands, curtailment points, & blind descriptions as detailed in this contractual document may be used.

#### **RUISLIP STATION APPROACH, EAST SIDE**

Private stand for two buses on east side of Ruislip Station Approach, commencing 35 metres south of Pembroke Road and extending 25 metres north.

Buses proceed from Station Approach direct to stand, departing to Station Approach. Set down in Station Approach, at Stop Z1 (27858 - Ruislip Station <>, Last Stop on LOR: 27858 - Ruislip Station <>) and pick up in Station Approach, at Stop B (27862 - Ruislip Station <>, First Stop on LOR: 27862 - Ruislip Station <>).

AVAILABILITY: At any time.

OPERATING RESTRICTIONS: No more than 2 buses on Route E7 should be scheduled

to stand at any one time.

MEAL RELIEFS: No meal relief vehicles to stand at any time. FERRY VEHICLES: No ferry vehicles to park on stand at any time.

BLIND DISPLAY: Ruislip.

OTHER INFORMATION: LUL toilet facilities available 24 hours.

#### **RUISLIP GARDENS (from EALING BROADWAY, HAVEN GREEN)**

Buses proceed from West End Road via Ruislip Gardens Station Forecourt departing to West End Road. Set down in West End Road, at Stop B (20791 - Ruislip Gardens Station <>, Last Stop on LOR: 20791 - Ruislip Gardens Station <>) and pick up in West End Road, at Stop A (20792 - Ruislip Gardens Station <>, First Stop on LOR: 20792 - Ruislip Gardens Station <>).

AVAILABILITY: At any time.

OPERATING RESTRICTIONS: Turning Point Only - Buses must not stand

BLIND DISPLAY: Ruislip Gardens.

#### YEADING, WHITE HART

Public stand for one bus on south west side of Old Ruislip Road, alongside the green, commencing at a point 9 metres west of the centre of Hawtry Avenue and extending 13 metres eastwards.

#### From Ealing Broadway, Haven Green.

Buses proceed from Ruislip Road via Old Ruislip Road to stand, departing via Old Ruislip Road, Ruislip Road and White Hart Roundabout to Ruislip Road. Set down in Hawtrey Avenue, on stand (29601 - Hawtrey Avenue, Last Stop on LOR: 14890 - Wayfarer Road) and pick up in Ruislip Road, at Stop Y (15785 - Church Road, First Stop on LOR: 15785 - Church Road).

#### From Ruislip Station.

Buses proceed from Ruislip Road via Old Ruislip Road to stand, departing via Old Ruislip Road to Ruislip Road. Set down in Ruislip Road, at Stop T (37105 - Old Ruislip Road, Last Stop on LOR: 37105 - Old Ruislip Road) and pick up in Ruislip Road, at Stop M (29289 - Old Ruislip Road, First Stop on LOR: 29289 - Old Ruislip Road).

AVAILABILITY: At any time.

OPERATING RESTRICTIONS: Unscheduled curtailments only.

MEAL RELIEFS: No meal relief vehicles to stand at any time. FERRY VEHICLES: No ferry vehicles to park on stand at any time.

BLIND DISPLAY: Yeading, White Hart.

#### **GREENFORD, RED LION**

Public stand for 5 buses in two sections (11 metres and 49 metres) on east side of Windmill Lane commencing 4 metres south of lamp standard No. D.C 678 and extending overall 66 metres south. Overflow stand for 3 buses in three sections (13 metres, 14 metres and 9 metres) on south side of Otter Road. First two sections commencing 1 metre west of No Entry signpost S4 and extending overall 34.5 metres east; third section commencing level with No Entry signpost S3 and extending 9 metres east.

#### From Ealing Broadway, Haven Green.

Buses proceed from Ruislip Road East via Greenford Road, Otter Road and Windmill Lane to stand, departing via Windmill Lane and The Broadway to Ruislip Road East. Set down in Ruislip Road East, at Stop M (BP095 - Clifton Road, Last Stop on LOR: BP095 - Clifton Road) and pick up in Ruislip Road East, at Stop L (33862 - Clifton Road, First Stop on LOR: 33862 - Clifton Road).

#### From Ruislip Station.

Buses proceed from The Broadway via Greenford Road, Otter Road and Windmill Lane to stand, departing via Windmill Lane to The Broadway. Set down in The Broadway, at Stop J (2031 - Greenford Broadway, Last Stop on LOR: 2031 - Greenford Broadway) and pick up in The Broadway, at Stop N (2032 - Greenford Broadway, First Stop on LOR: 2032 - Greenford Broadway).

AVAILABILITY: At any time.

OPERATING RESTRICTIONS: Unscheduled curtailments only.

MEAL RELIEFS: No meal relief vehicles to stand at any time. FERRY VEHICLES: No ferry vehicles to park on stand at any time.

BLIND DISPLAY: Greenford Broadway.

OTHER INFORMATION: Stand 2 is for use only if stand 1 is full. Engines must be

switched off on stand.

#### **EALING, COURTFIELD GARDENS (from Ruislip Station)**

Buses proceed from Argyle Road via Courtfield Gardens, Drayton Green and Sutherland Road departing to Argyle Road. Set down in Argyle Road, at Stop AD (33860 - Cleveland Road, Last Stop on LOR: 33860 - Cleveland Road) and pick up in Argyle Road, at Stop DU (33859 - Sutherland Avenue, First Stop on LOR: 33859 - Sutherland Avenue).

AVAILABILITY: At any time.

OPERATING RESTRICTIONS: Turning Point Only - Buses must not stand

BLIND DISPLAY: West Ealing, Sutherland Avenue.

#### WEST EALING, MATTOCK LANE (from Ruislip Station)

Public stand on south side of Mattock Lane, commencing at a point opposite Chapel Road, 6 metres east of lamp standard No 46 and extending 11 metres east.

Buses proceed from Drayton Green Road via Uxbridge Road, Culmington Road and Mattock Lane to stand, departing via Mattock Lane and Northfield Avenue to Drayton Green Road. Set down in Drayton Green Road, at Stop F (33854 - Drayton Green Road, at Stop on LOR: 33854 - Drayton Green Road) and pick up in Drayton Green Road, at Stop E (33855 - Drayton Green Road).

AVAILABILITY: At any time.

OPERATING RESTRICTIONS: Unscheduled curtailments only.

MEAL RELIEFS: No meal relief vehicles to stand at any time. FERRY VEHICLES: No ferry vehicles to park on stand at any time.

BLIND DISPLAY: West Ealing Broadway.

#### EALING BROADWAY, HAVEN GREEN, STAND A

Public stand for 1 bus at Stop A on east side of Haven Green outside No. 36 The Parade. Buses proceed from Haven Green (East Side) direct to stand, departing to Haven Green (East Side). Set down in Haven Green (east Side), at Stop A (BP1008 - Ealing Broadway Station <> # / Haven Green, Last Stop on LOR: BP1008 - Ealing Broadway Station <> # / Haven Green) and pick up in Haven Green (east Side), at Stop A (BP1008 - Ealing Broadway Station <> # / Haven Green, First Stop on LOR: BP1008 - Ealing Broadway Station <> # / Haven Green).

AVAILABILITY: At any time.

OPERATING RESTRICTIONS: No more than 1 bus on Route E7 should be scheduled to

stand at any one time.

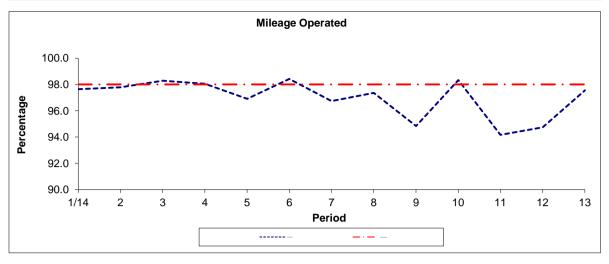
MEAL RELIEFS: No meal relief vehicles to stand at any time. FERRY VEHICLES: No ferry vehicles to park on stand at any time.

BLIND DISPLAY: Ealing Broadway.

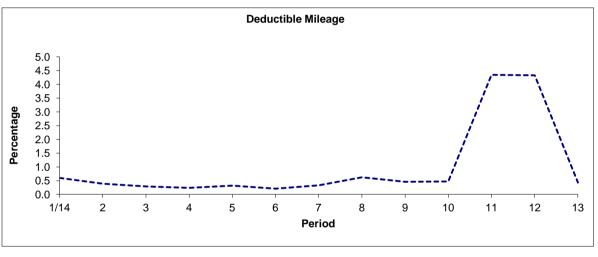
OTHER INFORMATION: Toilets available in LUL station daily, 0600-2200.

#### **PART B - PERFORMANCE STATISTICS**

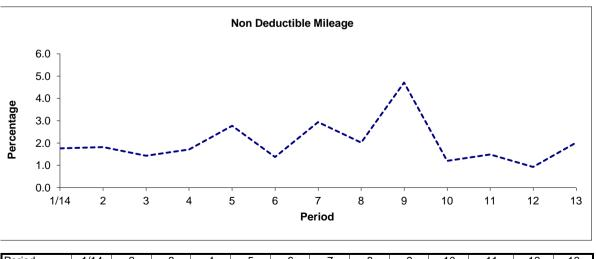
#### **Route E7**



Period	1/14	2	3	4	5	6	7	8	9	10	11	12	13
2014/2015	97.64	97.79	98.28	98.05	96.91	98.42	96.73	97.36	94.83	98.33	94.16	94.74	97.55
Min Standard	98.00	98.00	98.00	98.00	98.00	98.00	98.00	98.00	98.00	98.00	98.00	98.00	98.00



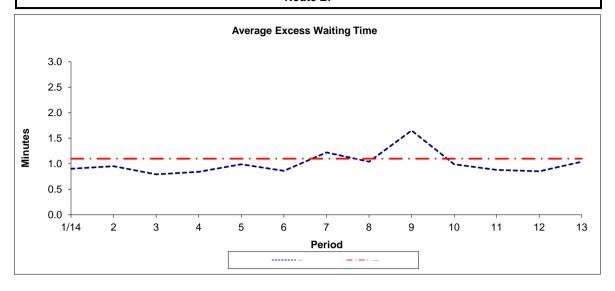
Period	1/14	2	3	4	5	6	7	8	9	10	11	12	13
2014/2015	0.60	0.39	0.29	0.24	0.32	0.21	0.33	0.62	0.46	0.47	4.35	4.33	0.43



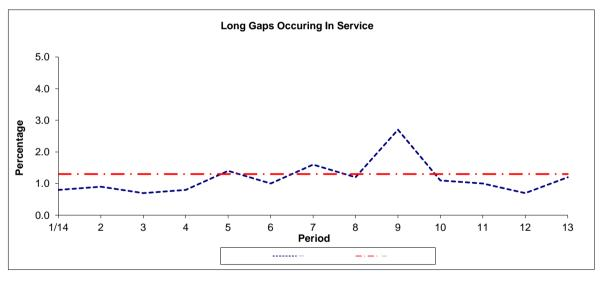
Period	1/14	2	3	4	5	6	7	8	9	10	11	12	13
2014/2015	1.76	1.82	1.43	1.71	2.77	1.37	2.94	2.02	4.71	1.20	1.49	0.93	2.02



#### Route E7



Period	1/14	2	3	4	5	6	7	8	9	10	11	12	13
2014/2015	0.90	0.95	0.79	0.84	0.99	0.86	1.22	1.04	1.65	0.99	0.88	0.85	1.04
Min Standard	1.10	1.10	1.10	1.10	1.10	1.10	1.10	1.10	1.10	1.10	1.10	1.10	1.10



Period	1/14	2	3	4	5	6	7	8	9	10	11	12	13
2014/2015	0.8	0.9	0.7	0.8	1.4	1.0	1.6	1.2	2.7	1.1	1.0	0.7	1.2
Benchmark	1.3	1.3	1.3	1.3	1.3	1.3	1.3	1.3	1.3	1.3	1.3	1.3	1.3

Note: Reliability is actual performance under full iBus (4 weeks data).

Minimum Standards and Benchmarks are those applicable under the new contract.

# ROUTE E7 - FULL IBUS RESULTS BY TIME OF DAY QUARTERS 1 TO 4 14/15 (01/04/14 - 31/03/15)

#### MONDAY - FRIDAY

Time Period	Expected Buses	On AVL (%)		Excess Waiting Time (EWT) (mins)		Probability of Waiting < 10 mins (%)	Probability of Waiting 10-20 mins (%)	Probability of Waiting 20-30 mins (%)	Probability of Waiting > 30 mins (%)	Long Gaps (%)	Maximum Gap (mins)
0500 - 0700	26,551.	96.9	7.62	0.45	8.07	71.7	26.5	1.7	0.1	0.1	44
0700 - 1000	53,121.	94.8	5.82	1.41	7.23	73.0	23.2	3.2	0.7	2.1	62
1000 - 1300	52,154.	97.8	5.94	0.77	6.71	77.3	21.6	1.0	0.1	0.5	56
1300 - 1600	51,390.	98.1	5.94	0.89	6.83	75.7	22.4	1.6	0.3	0.9	53
1600 - 1900	51,886.	96.3	5.96	1.55	7.51	71.9	23.8	3.5	0.8	2.2	65
1900 - 2200	33,567.	99.6	9.21	0.78	9.99	54.6	30.3	12.9	2.2	1.2	101
2200 - 2400	13,270.	100.5	15.00	0.09	15.09	33.5	33.9	29.5	3.1	0.0	91
Summary	281,939.	97.3	6.72	1.08	7.80	70.2	24.3	4.7	0.8	1.4	101

#### SATURDAY

Time Period	Expected Buses	On AVL (%)		Excess Waiting Time (EWT) (mins)		Probability of Waiting < 10 mins (%)	Probability of Waiting 10-20 mins (%)	Probability of Waiting 20-30 mins (%)	Probability of Waiting > 30 mins (%)	Long Gaps (%)	Maximum Gap (mins)
0500 - 0700	2,854.	97.6	15.00	0.68	15.68	34.5	30.7	29.6	5.3	0.0	63
0700 - 1000	8,206.	100.3	8.42	0.34	8.76	68.1	28.1	3.5	0.2	0.0	60
1000 - 1300	10,790.	97.5	6.00	0.64	6.64	77.1	21.9	0.8	0.2	0.5	44
1300 - 1600	10,825.	96.5	6.00	1.24	7.24	73.3	23.7	2.6	0.5	1.5	59
1600 - 1900	11,056.	99.8	5.93	0.79	6.72	77.3	21.3	1.3	0.1	0.6	45
1900 - 2200	5,616.	99.1	11.36	0.35	11.71	43.3	35.3	19.1	2.4	0.2	62
2200 - 2400	2,904.	99.7	15.00	0.10	15.10	33.4	33.7	29.8	3.1	0.0	62
Summary	52,251.	98.5	7.56	0.73	8.29	68.0	25.3	5.9	0.8	0.6	63

#### **SUNDAY AND BANK HOLIDAYS**

Time Period	Expected Buses	On AVL (%)		Excess Waiting Time (EWT) (mins)		Probability of Waiting < 10 mins (%)	Probability of Waiting 10-20 mins (%)	Probability of Waiting 20-30 mins (%)	Probability of Waiting > 30 mins (%)	Long Gaps (%)	Maximum Gap (mins)
0500 - 0700	1,411.	104.3	15.00	-0.03	14.97	47.8	22.9	26.0	3.3	5.2	37
0700 - 1000	6,054.	100.0	12.24	0.13	12.36	44.4	39.9	14.2	1.6	0.0	61
1000 - 1300	7,356.	97.0	9.89	0.69	10.57	49.0	41.7	8.3	1.0	0.3	83
1300 - 1600	7,350.	95.9	9.89	1.63	11.52	47.5	36.9	12.0	3.7	0.9	64
1600 - 1900	7,126.	101.6	9.89	0.91	10.79	49.0	38.2	10.8	2.1	0.4	69
1900 - 2200	4,920.	99.9	14.67	0.25	14.92	33.8	33.7	28.9	3.6	0.0	64
2200 - 2400	3,188.	99.6	15.00	0.09	15.09	33.5	33.6	29.7	3.1	0.0	64
Summary	37,405.	99.0	11.18	0.80	11.99	45.0	37.7	14.9	2.5	0.4	83

#### ALL DAYS

Time Period	Expected Buses	On AVL (%)		Excess Waiting Time (EWT) (mins)		Probability of Waiting < 10 mins (%)	Probability of Waiting 10-20 mins (%)	Probability of Waiting 20-30 mins (%)	Probability of Waiting > 30 mins (%)	Long Gaps (%)	Maximum Gap (mins)
0500 - 0700	30,816.	97.3	8.75	0.46	9.21	66.5	26.9	5.8	0.8	0.3	63
0700 - 1000	67,381.	96.0	6.35	1.26	7.61	71.2	24.4	3.7	0.7	1.9	62
1000 - 1300	70,300.	97.7	6.40	0.74	7.14	74.1	23.9	1.8	0.2	0.5	83
1300 - 1600	69,565.	97.6	6.36	1.02	7.38	72.4	24.1	2.8	0.7	1.0	64
1600 - 1900	70,068.	97.4	6.33	1.40	7.74	70.3	24.9	4.0	0.8	1.9	69
1900 - 2200	44,103.	99.6	10.10	0.67	10.76	50.8	31.3	15.5	2.4	0.9	101
2200 - 2400	19,362.	100.2	15.00	0.09	15.09	33.5	33.8	29.6	3.1	0.0	91
Summary	371,595.	97.6	7.25	1.01	8.26	67.5	25.7	5.8	1.0	1.2	101

#### Transport for London - QSI Points and Live Mileage List

Route E7 via Wood Lane

Service change 19539

Date 25 November 2009

QSI Points are highlighted.

### TRANCHE 519

RUISSNE 27862 Ruislip Station 0 15771 Brickwall Lane 130 19214 Midcroft 225 0 0 0 0 0 0 0 0 0 0 0 0 0 0 0 0 0 0	Number RUISSNE 27862 15771 19214 BP160 8 BP158 15772 20793 2082 20790 20788 15781 15911 29290	Number         Stop Name           RUISSNES         STATION APPROACH, EAS           E         27862         Ruislip Station           15771         Brickwall Lane           19214         Midcroft           BP160         Church Avenue           R         BP158         Chichester Avenue           15772         Grosvenor Vale           20793         Northdown Close           29082         Berkeley Close           I         20792         Ruislip Gardens Station           20790         R.A.F. Northolt           20788         n Approach / South Ruislip \$           15781         Polish War Memorial	T SIDE  0 130 225 561 478 601 309 346 388 389 389	0.00 0.08 0.14 0.35 0.30 0.37 0.19 0.21 0.24 0.24
RUISSNE   27862   Ruislip Station   0   15771   Brickwall Lane   130   0   19214   Midcroft   225   0   0   0   0   0   0   0   0   0	27862 15771 19214 BP160 R BP158 15772 20793 29082 20792 20790 20788 15781 15911 29290	27862   Ruislip Station	0 130 225 561 478 601 309 346 388 389 389	0.08 0.14 0.35 0.30 0.37 0.19 0.21 0.24
15771   Brickwall Lane   130   19214   Midcroft   225   00	15771 19214 BP160 R BP158 15772 20793 29082 20792 20790 20788 15781 15911 29290	15771 Brickwall Lane 19214 Midcroft BP160 Church Avenue  R BP158 Chichester Avenue 15772 Grosvenor Vale 20793 Northdown Close 29082 Berkeley Close R 20792 Ruislip Gardens Station 20790 R.A.F. Northolt 20788 n Approach / South Ruislip \$ 15781 Polish War Memorial	130 225 561 478 601 309 346 388 389 389	0.08 0.14 0.35 0.30 0.37 0.19 0.21 0.24
19214   Midcroft   225   0	19214 BP160 R BP158 15772 20793 29082 20792 20790 20788 15781 15911 29290	19214 Midcroft BP160 Church Avenue  R BP158 Chichester Avenue  15772 Grosvenor Vale 20793 Northdown Close 29082 Berkeley Close  R 20792 Ruislip Gardens Station 20790 R.A.F. Northolt 20788 n Approach / South Ruislip \$ 15781 Polish War Memorial	225 561 478 601 309 346 388 389 389	0.14 0.35 0.30 0.37 0.19 0.21 0.24
BP160 Church Avenue 551 Church Avenue 478 Chichester Avenue 479 Chichester Avenue 470 Chichester Chichester Avenue 470 Chichester Chichester Avenue 470 Chichester Chichester Chichester Chichester Chichester Chichester Chichester Chichester 470 Chichester Chichester Chichester 470 Chichester Chichester Chichester 470 Chichester Chichester 470 Chichester Chichester 470 Chicheste	BP160 R BP158 15772 20793 29082 20792 20790 20788 15781 15911 29290 37105	BP160 Church Avenue  R BP158 Chichester Avenue  15772 Grosvenor Vale 20793 Northdown Close 29082 Berkeley Close  R 20792 Ruislip Gardens Station 20790 R.A.F. Northolt 20788 n Approach / South Ruislip \$ 15781 Polish War Memorial	561 478 601 309 346 388 389 389	0.35 0.30 0.37 0.19 0.21 0.24 0.24
WDLAWR         BP158         Chichester Avenue         478           15772         Grosvenor Vale         601           20793         Northdown Close         309           29082         Berkeley Close         346           29082         Berkeley Close         346           20790         R.A.F. Northolt         389           20788         n Approach / South Ruislip §         389           15781         Polish War Memorial         568           15911         Harvey Road         735           29290         Henson Place         377           29290         Henson Place         377           15785         Church Road         417           15785         Church Road         417           14889         Wayfarer Road         386           20494         Broadmead Road         440           15787         Adrienne Avenue         376           15789         Greenford High School         356           15791         Eastmead Avenue         424           15300         Pembroke Road         341           GNFDBY         2031         Greenford Broadway         380           GNFDRL         33862         Clifton	R BP158 15772 20793 29082 20792 20790 20788 15781 15911 29290	R         BP158         Chichester Avenue           15772         Grosvenor Vale           20793         Northdown Close           29082         Berkeley Close           I         20792           Ruislip Gardens Station           20790         R.A.F. Northolt           20788         n Approach / South Ruislip \$           15781         Polish War Memorial	478 601 309 346 388 389 389	0.30 0.37 0.19 0.21 0.24
15772   Grosvenor Vale   601   00	15772 20793 29082 20792 20790 20788 15781 15911 29290	15772         Grosvenor Vale           20793         Northdown Close           29082         Berkeley Close           20792         Ruislip Gardens Station           20790         R.A.F. Northolt           20788         n Approach / South Ruislip \$           15781         Polish War Memorial	601 309 346 <b>388</b> 389 389	0.37 0.19 0.21 0.24 0.24
20793	20793 29082 20792 20790 20788 15781 15911 29290	20793         Northdown Close           29082         Berkeley Close           20792         Ruislip Gardens Station           20790         R.A.F. Northolt           20788         n Approach / South Ruislip \$           15781         Polish War Memorial	309 346 <b>388</b> 389 389	0.19 0.21 0.24 0.24
29082   Berkeley Close   346   Close   RSGDSN   20792   Ruislip Gardens Station   388   Close   20790   R.A.F. Northolt   389   Close   20788   n Approach / South Ruislip \$\frac{1}{2}\$ 389   Close   377   Close   386   Close	29082 20792 20790 20788 15781 15911 29290	29082 Berkeley Close  20792 Ruislip Gardens Station  20790 R.A.F. Northolt  20788 n Approach / South Ruislip \$ 15781 Polish War Memorial	346 388 389 389	0.21 0.24 0.24
RSGDSN         20792         Ruislip Gardens Station         388           20790         R.A.F. Northolt         389         0           20788         n Approach / South Ruislip \$         389         0           15781         Polish War Memorial         568         0           15911         Harvey Road         735         0           29290         Henson Place         377         0           YEADWH         37105         Old Ruislip Road         474         0           15785         Church Road         417         0           14889         Wayfarer Road         386         0           20494         Broadmead Road         440         0           42494         Broadmead Road         440         0           45787         Adrienne Avenue         376         0           45789         Greenford High School         356         0           6NFDR         2031         Greenford Broadway         380         0           GNFDBY         2031         Greenford Broadway         380         0           GNFDRL         33862         Clifton Road         247         0           17025         Greenford Avenue         619	20792 20790 20788 15781 15911 29290	20792 Ruislip Gardens Station 20790 R.A.F. Northolt 20788 n Approach / South Ruislip \$ 15781 Polish War Memorial	388 389 389	0.24 0.24
20790 R.A.F. Northolt 389 0 20788 n Approach / South Ruislip \$ 389 0 15781 Polish War Memorial 568 0 15911 Harvey Road 735 0 29290 Henson Place 377 0  YEADWH 37105 Old Ruislip Road 474 0 15785 Church Road 417 0 14889 Wayfarer Road 386 0 20494 Broadmead Road 440 0 15787 Adrienne Avenue 376 0 15787 Adrienne Avenue 376 0 15791 Eastmead Avenue 424 0 15791 Eastmead Avenue 424 0 0 0 0 0 0 0 0 0 0 0 0 0 0 0 0 0 0 0	20790 20788 15781 15911 29290 37105	20790 R.A.F. Northolt 20788 n Approach / South Ruislip \$ 15781 Polish War Memorial	389 389	0.24
20788	20788 15781 15911 29290 37105	20788 n Approach / South Ruislip \$ 15781 Polish War Memorial	389	
15781 Polish War Memorial 568 (15911 Harvey Road 735 (17911 Harvey Road 735 (17912) Henson Place 377 (1792) Henson Place 377 (	15781 15911 29290 1 37105	15781 Polish War Memorial		0.24
15911	15911 29290 37105		568	
29290	29290 I 37105	15911 Harvey Road	000	0.35
YEADWH         37105         Old Ruislip Road         474         0           15785         Church Road         417         0           14889         Wayfarer Road         386         0           20494         Broadmead Road         440         0           15787         Adrienne Avenue         376         0           RSRDFM         15789         Greenford High School         356         0           15791         Eastmead Avenue         424         0           GNFDBY         2031         Greenford Broadway         380         0           GNFDRL         33862         Clifton Road         247         0           GNFDRL         33862         Clifton Road         247         0           17025         Greenford Avenue         619         0           25078         Gurnell Leisure Centre         508         0           RSREAR         15678         Ruislip Road East         416         0           15681         Scotch Common         381         0           33860         Cleveland Road         503         0	37105		735	0.46
15785 Church Road 417 C 14889 Wayfarer Road 386 C 20494 Broadmead Road 440 C 15787 Adrienne Avenue 376 C RSRDFM 15789 Greenford High School 356 C 15791 Eastmead Avenue 424 C 15300 Pembroke Road 341 C GNFDBY 2031 Greenford Broadway 380 C GNFDRL 33862 Clifton Road 247 C 17025 Greenford Avenue 619 C 17026 Cuckoo Avenue 232 C 25078 Gurnell Leisure Centre 508 C RSREAR 15678 Ruislip Road East 416 C 15681 Scotch Common 381 C 33860 Cleveland Road 503		29290 Henson Place	377	0.23
14889 Wayfarer Road 386 0 20494 Broadmead Road 440 0 15787 Adrienne Avenue 376 0 RSRDFM 15789 Greenford High School 356 0 15791 Eastmead Avenue 424 0 15300 Pembroke Road 341 0 GNFDBY 2031 Greenford Broadway 380 0 GNFDRL 33862 Clifton Road 247 0 17025 Greenford Avenue 619 0 17026 Cuckoo Avenue 232 0 25078 Gurnell Leisure Centre 508 0 RSREAR 15678 Ruislip Road East 416 0 15681 Scotch Common 381 0 33860 Cleveland Road 503	15795	d 37105 Old Ruislip Road	474	0.29
20494   Broadmead Road   440   00	13703	15785 Church Road	417	0.26
20494   Broadmead Road   440   00	14889	14889 Wayfarer Road	386	0.24
RSRDFM         15789         Greenford High School         356         0           15791         Eastmead Avenue         424         0           15300         Pembroke Road         341         0           GNFDBY         2031         Greenford Broadway         380         0           GNFDRL         33862         Clifton Road         247         0           17025         Greenford Avenue         619         0           17026         Cuckoo Avenue         232         0           25078         Gurnell Leisure Centre         508         0           RSREAR         15678         Ruislip Road East         416         0           15681         Scotch Common         381         0           33860         Cleveland Road         503         0	20494	•	440	0.27
15791   Eastmead Avenue   424   0	15787	15787 Adrienne Avenue	376	0.23
15300   Pembroke Road   341   0	15789	1 15789 Greenford High School	356	0.22
GNFDBY         2031         Greenford Broadway         380         C           GNFDRL         33862         Clifton Road         247         C           17025         Greenford Avenue         619         C           17026         Cuckoo Avenue         232         C           25078         Gurnell Leisure Centre         508         C           RSREAR         15678         Ruislip Road East         416         C           15681         Scotch Common         381         C           33860         Cleveland Road         503         C	15791	15791 Eastmead Avenue	424	0.26
GNFDRL         33862         Clifton Road         247         0           17025         Greenford Avenue         619         0           17026         Cuckoo Avenue         232         0           25078         Gurnell Leisure Centre         508         0           RSREAR         15678         Ruislip Road East         416         0           15681         Scotch Common         381         0           33860         Cleveland Road         503         0	15300	15300 Pembroke Road	341	0.21
17025         Greenford Avenue         619         0           17026         Cuckoo Avenue         232         0           25078         Gurnell Leisure Centre         508         0           RSREAR         15678         Ruislip Road East         416         0           15681         Scotch Common         381         0           33860         Cleveland Road         503         0	2031	2031 Greenford Broadway	380	0.24
17026 Cuckoo Avenue 232 0 25078 Gurnell Leisure Centre 508 0  RSREAR 15678 Ruislip Road East 416 0 15681 Scotch Common 381 0 33860 Cleveland Road 503 0	33862	. 33862 Clifton Road	247	0.15
25078         Gurnell Leisure Centre         508         C           RSREAR         15678         Ruislip Road East         416         C           15681         Scotch Common         381         C           33860         Cleveland Road         503         C	17025	17025 Greenford Avenue	619	0.38
RSREAR         15678         Ruislip Road East         416         C           15681         Scotch Common         381         C           33860         Cleveland Road         503         C	17026	17026 Cuckoo Avenue	232	0.14
15681 Scotch Common 381 C 33860 Cleveland Road 503 C	25078	25078 Gurnell Leisure Centre	508	0.32
33860 Cleveland Road 503 C	15678	15678 Ruislip Road East	416	0.26
	15681	15681 Scotch Common	381	0.24
33858 Sutherland Avenue 539	33860	33860 Cleveland Road	503	0.31
	33858	33858 Sutherland Avenue	539	0.33
33857 West Ealing Station 235 0	33857	33857 West Ealing Station	235	0.15
· · · · · · · · · · · · · · · · · · ·	33854		329	0.20
·	33863		319	0.20
3062 St Leonard's Road 226 0	3062	3062 St Leonard's Road	226	0.14
3058 Longfield Avenue 270 0	3058	3058 Longfield Avenue	270	0.17
BP5620 Ealing Town Hall	BP5620	BP5620 Ealing Town Hall		
EALBHGA BP1008 Ealing Bdy Stn / Haven Green		A BP1008 :aling Bdy Stn / Haven Green		
EALBHGAS EALBHGAS Broadway, Haven Green, S 0 (		S EALBHGAS Broadway, Haven Green, S	0	0.00
	BP1008			
TOTAL ROUTE MILEAGE - OUT DIRECTION	BP1008		14798	9.20
	A BP1008 S EALBHGA	POLITE MILEAGE OUT DIDECTION		miles

BACK DIRECTION						
Timing Point Stop						
Code	Number	Stop Name	Metres	Miles		
EALBHGAS	EALBHGAS	ng Broadway, Haven Green, Stand	d A			
EALBHGA	BP1008	Ealing Bdy Stn / Haven Green	0	0.00		
	18849	Ealing Town Hall	568	0.35		
	BP1361	St Leonards Road	334	0.21		
	33864	Dane Road	289	0.18		
UXRDNA	33855	Drayton Green Road	357	0.22		
	33856	West Ealing Station	314	0.20		
	33859	Sutherland Avenue	278	0.17		
	BP4527	St Stephens Avenue	315	0.20		
	33861	Cleveland Road	278	0.17		
	20388	Scotch Common	410	0.25		
RSREAR	15679	Ruislip Road East	271	0.23		
KOKEAK	25079	Gurnell Leisure Centre	568	0.17		
	17027	Cuckoo Avenue	321	0.33		
	17027	Greenford Avenue	272	0.20		
GNFDRL	BP095	Clifton Road	679	0.17		
GNFDBY	2032	Greenford Broadway	257	0.42		
GINFUBT		Pembroke Road	390	0.16		
	15299					
D000514	15792	Beechwood Avenue	429	0.27		
RSRDFM	15790	Greenford Sports Centre	409	0.25		
	15788	Adrienne Avenue	234	0.15		
	20495	Broadmead Road	496	0.31		
	14890	Wayfarer Road	468	0.29		
YEADWH	15786	Yeading Lane	587	0.36		
	29289	Old Ruislip Road	445	0.28		
	15910	Harvey Road	606	0.38		
	15782	Polish War Memorial	608	0.38		
	20787	Station Approach	464	0.29		
	20789	R.A.F. Northolt	593	0.37		
RSGDSN	20791	Ruislip Gardens Station	366	0.23		
	29081	Berkeley Close	380	0.24		
	15774	Northdown Close	356	0.22		
	15773	Grosvenor Vale	404	0.25		
	BP159	Ruislip R.F.C.	161	0.10		
WDLAWR	BP249	Chichester Avenue	390	0.24		
	16355	Church Avenue	425	0.26		
	15769	Midcroft	575	0.36		
	15770	Brickwall Lane	136	0.08		
RUISSNE	27858	Ruislip Station	196	0.12		
	RUISSNES	IP STATION APPROACH, EAS1	0	0.00		
	14629	9.09				
TOTAL	TOTAL ROUTE MILEAGE - BACK DIRECTION					

#### Transport for London - QSI Points and Live Mileage List

Route E7 not via Wood Lane Waitrose

Service change 19539

Date 25 November 2009

#### QSI Points are highlighted.

OUT DIRECTION							
Timing Point Code	Stop Number	Stop Name	Metres	Miles			
0000		LIP STATION APPROACH, EAST S		IVIIIOS			
RUISSNE	27862	Ruislip Station	0	0.00			
	15772	Grosvenor Vale	738	0.46			
	20793	Northdown Close	309	0.19			
	29082	Berkeley Close	346	0.21			
RSGDSN	20792	Ruislip Gardens Station	388	0.24			
	20790	R.A.F. Northolt	389	0.24			
	20788	ition Approach / South Ruislip Stat	389	0.24			
	15781	Polish War Memorial	568	0.35			
	15911	Harvey Road	735	0.46			
	29290	Henson Place	377	0.23			
YEADWH	37105	Old Ruislip Road	474	0.29			
	15785	Church Road	417	0.26			
	14889	Wayfarer Road	386	0.24			
	20494	Broadmead Road	440	0.27			
	15787	Adrienne Avenue	376	0.23			
RSRDFM	15789	Greenford High School	356	0.22			
	15791	Eastmead Avenue	424	0.26			
	15300	Pembroke Road	341	0.21			
GNFDBY	2031	Greenford Broadway	380	0.24			
GNFDRL	33862	Clifton Road	247	0.15			
	17025	Greenford Avenue	619	0.38			
	17026	Cuckoo Avenue	232	0.14			
	25078	Gurnell Leisure Centre	508	0.32			
RSREAR	15678	Ruislip Road East	416	0.26			
	15681	Scotch Common	381	0.24			
	33860	Cleveland Road	503	0.31			
	33858	Sutherland Avenue	539	0.33			
	33857	West Ealing Station	235	0.15			
UXRDNA	33854	Drayton Green Road	329	0.20			
	33863	Dane Road	319	0.20			
	3062	St Leonard's Road	226	0.14			
	3058	Longfield Avenue	270	0.17			
	BP5620	Ealing Town Hall					
EALBHGA	BP1008	Ealing Bdy Stn / Haven Green					
EALBHGAS	EALBHGAS	ing Broadway, Haven Green, Stan	0	0.00			
TOTAL	L ROUTE MIL	13541	8.41				
IVIA		metres	miles				

BACK DIRECTION								
Timing Point Stop								
Code	Number	Stop Name	Metres	Miles				
EALBHGAS	EALBHGAS	ing Broadway, Haven Green, Stand	d A					
EALBHGA	BP1008	Ealing Bdy Stn / Haven Green	0	0.00				
	18849	Ealing Town Hall	568	0.35				
	BP1361	St Leonards Road	334	0.21				
	33864	Dane Road	289	0.18				
UXRDNA	33855	Drayton Green Road	357	0.22				
	33856	West Ealing Station	314	0.20				
	33859	Sutherland Avenue	278	0.17				
	BP4527	St Stephens Avenue	315	0.20				
	33861	Cleveland Road	278	0.17				
	20388	Scotch Common	410	0.25				
RSREAR	15679	Ruislip Road East	271	0.17				
	25079	Gurnell Leisure Centre	568	0.35				
	17027	Cuckoo Avenue	321	0.20				
	17024	Greenford Avenue	272	0.17				
GNFDRL	BP095	Clifton Road	679	0.42				
GNFDBY	2032	Greenford Broadway	257	0.16				
	15299	Pembroke Road	390	0.24				
	15792	Beechwood Avenue	429	0.27				
RSRDFM	15790	Greenford Sports Centre	409	0.25				
	15788	Adrienne Avenue	234	0.15				
	20495	Broadmead Road	496	0.31				
	14890	Wayfarer Road	468	0.29				
YEADWH	15786	Yeading Lane	587	0.36				
	29289	Old Ruislip Road	445	0.28				
	15910	Harvey Road	606	0.38				
	15782	Polish War Memorial	608	0.38				
	20787	Station Approach	464	0.29				
	20789	R.A.F. Northolt	593	0.37				
RSGDSN	20791	Ruislip Gardens Station	366	0.23				
	29081	Berkeley Close	380	0.24				
	15774	Northdown Close	356	0.22				
	15773	Grosvenor Vale	404	0.25				
	BP159	Ruislip R.F.C.	161	0.10				
RUISSNE	27858	Ruislip Station	467	0.29				
RUISSNES	RUISSNES	LIP STATION APPROACH, EAST	0	0.00				
TOTAL	13374	8.31						
		metres	miles					

miles

metres

TRANCHE 519