7. Service Specification

Route: C1 Contract Reference: QC57202

This Service Specification forms section 7 of the ITT and should be read in conjunction with the ITT document, Version 1 dated 29 September 2011.

You are formally invited to tender for the provision of the bus service detailed below and in accordance with this Service Specification. Tenderers must ensure that a Compliant Tender is submitted and this will only be considered for evaluation if all parts of the Tender documents, as set out in section 11, have been received by the Corporation by the Date of Tender. The Tender must be fully completed in the required format, in accordance with the Instructions to Tenderers. A Compliant Tender must comply fully with the requirements of the Framework Agreement; adhere to the requirements of the Service Specification; and reflect the price of operating the Services with new vehicles.

Route Number	C1
Terminus Points	Victoria Station, Buckingham Palace Road and
	White City Bus Station
Contract Basis	Incentivised
Commencement Date	1 st July 2017
Vehicle Type	60 capacity, dual door, single deck vehicles,
	minimum 10.8m long
Current Maximum Approved	10.1 metres long and 2.4 metres wide
Dimensions	-
New Vehicles Mandatory	Yes
Hybrid Price Required	No
Sponsored Route	No
Advertising Rights	Operator
Minimum Performance Standard	Average Excess Wait Time - No more than 1.30
	minutes
Extension Threshold	Average Excess Wait Time Threshold - 1.20
	minutes
Minimum Operated Mileage	No less than 98.00%
Standard	

The Date of Tender for this ITT is: No later than 12 Noon on Monday 22nd August 2017

Tenderers should refer to section 3 of Part A for the Service Specification Explanatory Notes and Appendix B of section 5 for the Example Service Specification of the ITT document.

SERVICE SPECIFICATION

- 1) SERVICE SPEC ROUTE SPECIFICATION INFORMATION
- 2) NOTES
- 3) SCHEDULE REQUIREMENTS & PINCHPOINTS
- 4) OPERATIONAL CONSIDERATIONS
- 5) ROUTE RECORD, CURRENT PERFORMANCE, QSI BY TIME OF DAY, IBUS MILEAGE & QSI POINTS

2) NOTES

Proposed Changes:

At this time, the Corporation expects to implement a change to the existing service prior to the commencement of the new Route Agreement for Route No. C1.

- As part of the Victoria Station upgrade works, Terminus Place is closed. Temporary routeing and standing arrangements are currently in operation at Victoria. From January 2018, the permanent routeing will resume and there will be new stopping and standing arrangements.
- As part of the White City expansion works, Ariel Way is closed. Temporary routeing and standing arrangements are currently in operation. From late 2017, the permanent routeing will resume and there will be new stopping and standing arrangements.
- Tenderers should refer to the schedules dated 4th July 2015 when compiling schedules.
- Please see Section 5 for a full list of streets traversed and standing arrangements.

Tenderers should note that the following alterations (subject to consultation) are proposed as part of this Service Specification for introduction with the new Route Agreement:

 60 capacity, dual door, single deck, minimum 10.8m long vehicles are specified, subject to a satisfactory route test.

Operators should provide the following prices:

1. Annual diesel price - based on minimum 5 year contract.

Tenderers are encouraged to offer alternative vehicle options in accordance with Part 9 of their tender, including but not limited to:

- 1. Modifications to reduce emissions and fuel consumption (including energy storage, engine stop/start and/or energy efficient components).
- 2. Zero emission vehicles (e.g. electric or fuel cell).
- 3. Existing vehicles.

3) SCHEDULE REQUIREMENTS & PINCHPOINTS

3.1) MONDAY TO FRIDAY SCHEDULE REQUIREMENTS & PINCHPOINTS

Victoria, Buckii	ngham Palace	Road to	White City Bus	Station to Victor	oria,				
White City Bus	Station		Buckingham Palace Road						
First departure	no later than 0	0600.	First departure	no later than 0	555.				
0555 - 0620	Every 20 mini	utes	0550 - 0635	Every 20 mini	utes				
0621 - 0720	Every 12 mini	utes	0636 - 0650	Every 12 mini	utes				
0721 - 1805	Every 10 mini	utes	0651 - 1750	Every 10 mini	utes				
1806 - 0010	Every 12 mini	utes	1751 - 2355 Every 12 minutes						
Last departure	no earlier than	0005.	Last departure no earlier than 2350.						
Pinchpoints									
Earls Court	0750 - 0920	10 minutes	Sloane	0730 - 0900	10 minutes				
Station,	1545 - 1730	10 minutes	Square,	1530 - 1630	10 minutes				
Warwick			Sloane Street						
Road									

3.2) SATURDAY AND GOOD FRIDAY SCHEDULE REQUIREMENTS & PINCHPOINTS

Victoria, Bucki	ngham Palace	Road to	White City Bus	Station to Victor	oria,			
White City Bus	Station		Buckingham Pa	alace Road				
First departure	no later than 0	600.	First departure	no later than 0	555.			
0555 - 0700	Every 20 mini	utes	0550 - 0755	Every 20 mini	utes			
0701 - 0815	Every 15 minu	utes	0756 - 0830	Every 15 minu	utes			
0816 - 1805	Every 10 minu	utes	0831 - 1750	Every 10 minu	utes			
1806 - 0010	Every 12 minu	utes	1751 - 2355 Every 12 minutes					
Last departure	no earlier than	0005.	Last departure no earlier than 2350.					
Pinchpoints								
Earls Court	0900 - 1030	10 minutes	Sloane	0930 - 1100	10 minutes			
Station,			Square,					
Warwick			Sloane Street					
Road								

3.3) SUNDAY AND PUBLIC HOLIDAYS (EXCEPT GOOD FRIDAY AND CHRISTMAS DAY) SCHEDULE REQUIREMENTS & PINCHPOINTS

Victoria, Bucki	ngham Palace	Road to	White City Bus Station to Victoria,					
White City Bus	Station		Buckingham Palace Road					
First departure	no later than 0	700.	First departure	no later than 0	650.			
0655 - 0900	Every 20 mini	utes	0645 - 0830	Every 20 mini	utes			
0901 - 0930	Every 15 mini	utes	0831 - 0845	Every 15 mini	utes			
0931 - 0010	Every 12 mini	utes	0846 - 2355	Every 12 mini	utes			
Last departure	no earlier than	0005.	Last departure no earlier than 2350.					
Pinchpoints								
Earls Court	1020 - 1150	12 minutes	Sloane	1030 - 1200	12 minutes			
Station,			Square,					
Warwick			Sloane Street					
Road								

Tenderers must identify the cost of the Boxing Day element of this service separately.

4) OPERATIONAL CONSIDERATIONS

- 4.1) Route No. C1 can suffer from unpredictable traffic delays along the length of the route.
- 4.2) The Victoria Station Upgrade (VSU) project is a scheme to enhance station capacity and relieve congestion. The project is expected to finish in 2018.
- 4.3) The Earls Court Exhibition Centre and the surrounding area is being redeveloped. The scheme is not expected to be completed until 2020. Route No. C1 will continue to be monitored.
- 4.4) Further development is planned at White City including the expansion of Westfield shopping centre and around 8,000 residential units. Route No. C1 will continue to be monitored.
- 5) ROUTE RECORD, CURRENT PERFORMANCE, QSI BY TIME OF DAY, IBUS MILEAGE & QSI POINTS
- 5.1) ROUTE RECORD
 As per Busnet printout.
- 5.2) CURRENT PERFORMANCE As per current print out.
- 5.3) QSI BY TIME OF DAY As per current print out.
- 5.4) IBUS MILEAGE & QSI POINTS As per current print out.

LONDON BUSES - ROUTE DESCRIPTION

ROUTE C1: Victoria, Lower Grosvenor Place - White City

Date of Structural Change: 1 July 2017. Date of Service Change: 1 July 2017.

Reason for Issue: New Tender.

STREETS TRAVERSED

Towards White City: Buckingham Palace Road, Semley Place, Ebury Street, Elizabeth Street, Eaton Square, Eaton Gate, Cliveden Place, Sloane Square, Sloane Street, Knightsbridge, Brompton Road, Thurloe Place, Cromwell Place, Old Brompton Road, Warwick Road, Pembroke Road, Earl's Court Road, Kensington High Street, Holland Road, Holland Park Roundabout, Uxbridge Road, Shepherds Bush Interchange, Westfield Way, Ariel Way, The Perimeter Road, White City Bus Station, The Perimeter Road, White City Bus Station.

<u>Towards Victoria, Lower Grosvenor Place:</u> White City Bus Station, The Perimeter Road, Ariel Way, Westfield Way, Shepherds Bush Interchange, Uxbridge Road, Holland Park Roundabout, Holland Road, Addison Crescent, Addison Road, Kensington High Street, Earl's Court Road, Old Brompton Road, Cromwell Place, Thurloe Place, Brompton Road, Knightsbridge, Sloane Street, Sloane Square (North Side), Sloane Square, Cliveden Place, Eaton Gate, Eaton Square, Elizabeth Street, Buckingham Palace Road (Contraflow Bus Lane).

AUTHORISED STANDS, CURTAILMENT POINTS, & BLIND DESCRIPTIONS

Please note that only stands, curtailment points, & blind descriptions as detailed in this contractual document may be used.

VICTORIA, LOWER GROSVENOR PLACE

Public off side stand for three buses on south side of Lower Grosvenor Place commencing outside No.13 and extending 30 metres west.

Buses proceed from Buckingham Palace Road via Grosvenor Gardens and Lower Grosvenor Place to stand, departing via Lower Grosvenor Place to Buckingham Palace Road. Set down in Buckingham Palace Road, at Stop S (BP5458 - Victoria Station # <> / Grosvenor Gardens, Last Stop on LOR: BP5458 - Victoria Station # <> / Grosvenor Gardens) and pick up in Buckingham Palace Road, at Stop R (7817 - Grosvenor Gardens / Victoria Street, First Stop on LOR: 7817 - Grosvenor Gardens / Victoria Street).

AVAILABILITY: At any time.

OPERATING RESTRICTIONS: No more than 1 bus on Route C1 should be scheduled to

stand at any one time.

MEAL RELIEFS: No meal relief vehicles to stand at any time. FERRY VEHICLES: No ferry vehicles to park on stand at any time.

BLIND DISPLAY: Victoria.

SLOANE SQUARE, ROYAL COURT THEATRE (from WHITE CITY)

Buses proceed from Sloane Street via Sloane Square departing to Sloane Street. Set down in Sloane Street, at Stop C (3900 - Sloane Square, Last Stop on LOR: 3900 - Sloane Square) and pick up in Sloane Street, at Stop A (899 - Sloane Street / Sloane Square Station <>, First Stop on LOR: 899 - Sloane Street / Sloane Square Station <>).

AVAILABILITY: At any time.

OPERATING RESTRICTIONS: Turning Point Only - Buses must not stand

BLIND DISPLAY: Sloane Square.

EARLS COURT TESCO (from Victoria, Lower Grosvenor Place)

Buses proceed from Warwick Road via Pembroke Road departing to Earl's Court Road. Set down in Warwick Road, at Stop E (BP2068 - West Cromwell Road, Last Stop on LOR: BP2068 - West Cromwell Road) and pick up in Earl's Court Road, at Stop H (1566 - Cromwell Road, First Stop on LOR: 1566 - Cromwell Road).

AVAILABILITY: At any time.

OPERATING RESTRICTIONS: Turning Point Only - Buses must not stand

BLIND DISPLAY: Earl's Court, Tesco.

WHITE CITY BUS STATION, STAND Z7

Private stand for 2 buses for route C1 in two sections at Stands Z7 and Z9 in building of White City Bus Station.

Buses proceed from White City Bus Station direct to stand, departing to White City Bus Station. Set down in White City Bus Station, at alighting point (BP5255 - White City Bus Station <>, Last Stop on LOR: BP5255 - White City Bus Station <>) and pick up in White City Bus Station, at Stop WL (BP5239 - White City Bus Station <>, First Stop on LOR: BP5239 - White City Bus Station <>).

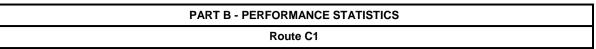
AVAILABILITY: At any time.

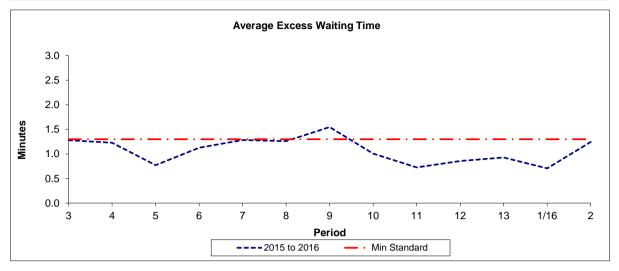
OPERATING RESTRICTIONS: No more than 2 buses on Route C1 should be scheduled

to stand at any one time.

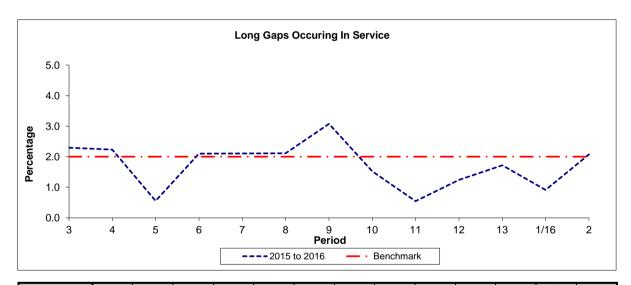
MEAL RELIEFS: No meal relief vehicles to stand at any time. FERRY VEHICLES: No ferry vehicles to park on stand at any time.

BLIND DISPLAY: White City.





Period	3	4	5	6	7	8	9	10	11	12	13	1/16	2
2015 to 2016	1.28	1.23	0.77	1.13	1.28	1.26	1.55	1.01	0.73	0.86	0.93	0.71	1.24
Min Standard	1.30	1.30	1.30	1.30	1.30	1.30	1.30	1.30	1.30	1.30	1.30	1.30	1.30

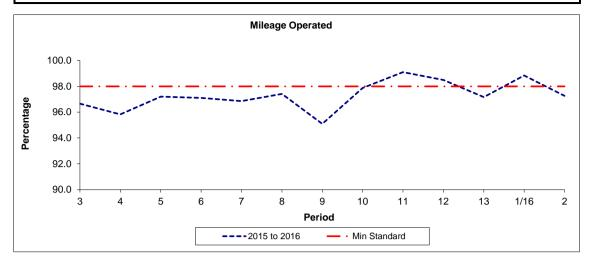


Period	3	4	5	6	7	8	9	10	11	12	13	1/16	2
2015 to 2016	2.3	2.2	0.6	2.1	2.1	2.1	3.1	1.5	0.5	1.2	1.7	0.9	2.1
Benchmark	2.0	2.0	2.0	2.0	2.0	2.0	2.0	2.0	2.0	2.0	2.0	2.0	2.0

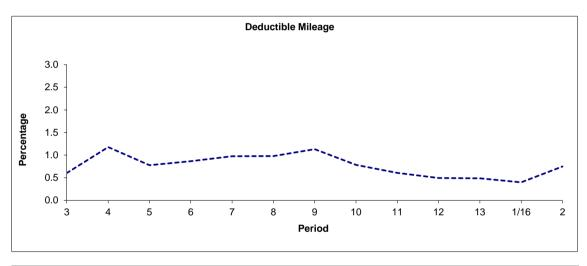
Note: Reliability is actual performance under full iBus (4 weeks data).

Minimum Standards and Benchmarks are those applicable under the new contract.

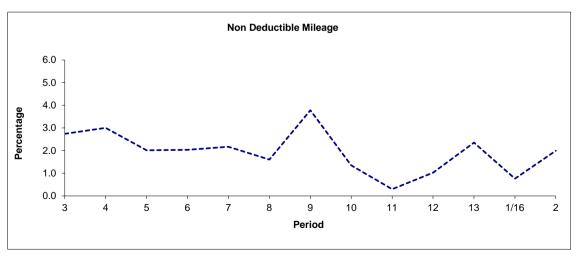
PART B - PERFORMANCE STATISTICS Route C1



Period	3	4	5	6	7	8	9	10	11	12	13	1/16	2
2015 to 2016	96.65	95.82	97.21	97.10	96.86	97.41	95.09	97.87	99.09	98.49	97.16	98.84	97.26
Min Standard	98.00	98.00	98.00	98.00	98.00	98.00	98.00	98.00	98.00	98.00	98.00	98.00	98.00



Period	3	4	5	6	7	8	9	10	11	12	13	1/16	2
2015 to 2016	0.60	1.18	0.78	0.87	0.98	0.98	1.13	0.78	0.61	0.49	0.49	0.40	0.75
2010 10 2010	0.00		00	0.0.	0.00	0.00		00	0.0.	00	00	0.10	00



Period	3	4	5	6	7	8	9	10	11	12	13	1/16	2
2015 to 2016	2.74	3.00	2.02	2.03	2.17	1.61	3.78	1.35	0.30	1.02	2.35	0.76	1.99

Note: Mileage is based on 4 weeks data

ROUTE C1 - FULL IBUS RESULTS BY TIME OF DAY QUARTERS 1 TO 4 2015/16 (01/04/15 - 31/03/16)

MONDAY - FRIDAY

Time Range	Expected Buses	Observed Buses	Observed Buses (%)	SWT (mins)	EWT (mins)				Probability of Waiting 20-30 mins (%)		Long Gaps (%)	Maximum Gap (mins)
05:00 - 07:00	9,888	9,871	99.8	8.72	0.29	9.02	73.6	22.9	3.3	0.2	1.0	41
07:00 - 10:00	56,808	57,945	102.0	5.14	0.64	5.78	85.1	14.1	0.6	0.1	0.6	54
10:00 - 13:00	56,684	56,455	99.6	5.02	1.01	6.03	82.2	16.4	1.2	0.2	1.4	62
13:00 - 16:00	57,165	56,533	98.9	5.00	1.24	6.24	80.4	17.3	1.9	0.4	2.2	60
16:00 - 19:00	55,514	52,734	95.0	5.01	1.87	6.88	76.4	19.3	3.2	1.1	4.3	82
19:00 - 22:00	49,030	47,832	97.6	5.75	1.43	7.18	74.2	22.3	2.8	0.7	2.2	82
22:00 - 24:00	31,692	32,469	102.5	5.95	0.72	6.67	78.2	20.7	1.0	0.1	0.4	69
All Locations Summary	316,781	313,839	99.1	5.26	1.20	6.46	79.7	17.9	2.0	0.5	2.1	82

SATURDAY

Time Range	Expected Buses	Observed Buses	Observed Buses (%)	SWT (mins)	EWT (mins)				Probability of Waiting 20-30 mins (%)		Long Gaps (%)	Maximum Gap (mins)
05:00 - 07:00	1,695	1,744	102.9	10.00	-0.23	9.77	68.5	26.3	4.9	0.3	1.4	43
07:00 - 10:00	8,877	9,098	102.5	6.81	0.45	7.25	75.7	22.9	1.4	0.1	0.1	55
10:00 - 13:00	11,727	11,719	99.9	5.09	0.69	5.77	84.6	14.5	0.8	0.1	0.8	40
13:00 - 16:00	12,035	11,658	96.9	4.96	1.28	6.24	80.7	17.2	1.7	0.3	2.1	58
16:00 - 19:00	11,573	11,381	98.3	5.08	1.23	6.32	80.0	18.0	1.7	0.2	1.8	44
19:00 - 22:00	9,943	9,724	97.8	5.86	1.51	7.37	72.5	23.3	3.3	0.9	2.5	76
22:00 - 24:00	6,608	6,708	101.5	5.95	1.02	6.98	76.3	21.4	1.9	0.4	1.1	55
All Locations Summary	62,458	62,032	99.3	5.49	1.04	6.53	79.1	18.8	1.8	0.3	1.5	76

SUNDAY AND BANK HOLIDAYS

Time Range	Expected Buses	Observed Buses	Observed Buses (%)	SWT (mins)	EWT (mins)			Probability of Waiting 10-20 mins (%)				Maximum Gap (mins)
05:00 - 07:00	284	292	102.8	10.00	-0.25	9.75	89.0	9.1	1.7	0.1	7.7	25
07:00 - 10:00	8,022	8,133	101.4	8.47	0.28	8.75	64.6	31.7	3.5	0.3	0.0	44
10:00 - 13:00	11,516	11,820	102.6	5.99	0.47	6.45	79.0	20.1	0.8	0.1	0.4	40
13:00 - 16:00	11,518	11,625	100.9	5.96	0.77	6.73	76.7	21.7	1.4	0.2	0.6	58
16:00 - 19:00	11,663	11,762	100.8	5.95	0.92	6.87	75.7	22.0	2.0	0.3	1.1	50
19:00 - 22:00	11,746	12,089	102.9	5.92	0.96	6.88	76.4	21.5	1.8	0.3	1.1	60
22:00 - 24:00	7,956	8,235	103.5	5.90	0.42	6.32	80.1	19.4	0.5	0.0	0.1	33
All Locations Summary	62,705	63,956	102.0	6.21	0.70	6.91	76.1	22.1	1.6	0.2	0.8	60

ALL DAYS

Time Range	Expected Buses	Observed Buses	Observed Buses (%)	SWT (mins)	EWT (mins)				Probability of Waiting 20-30 mins (%)		Long Gaps (%)	Maximum Gap (mins)
05:00 - 07:00	11,867	11,907	100.3	8.85	0.24	9.09	73.9	22.5	3.3	0.2	1.4	43
07:00 - 10:00	73,707	75,176	102.0	5.45	0.61	6.05	83.3	15.8	0.9	0.1	0.6	55
10:00 - 13:00	79,927	79,994	100.1	5.16	0.89	6.05	82.2	16.6	1.1	0.2	1.2	62
13:00 - 16:00	80,718	79,816	98.9	5.11	1.19	6.30	80.0	17.9	1.8	0.3	2.0	60
16:00 - 19:00	78,750	75,877	96.4	5.12	1.70	6.81	76.7	19.4	2.9	0.9	3.7	82
19:00 - 22:00	70,719	69,645	98.5	5.79	1.38	7.17	74.2	22.4	2.7	0.7	2.1	82
22:00 - 24:00	46,256	47,412	102.5	5.94	0.73	6.67	78.1	20.6	1.1	0.1	0.5	69
All Locations Summary	441,944	439,827	99.5	5.39	1.13	6.52	79.3	18.4	1.9	0.4	1.9	82

TRANCHE 572

Route: C1

Service change: 42006 Date: 31/10/2015

Reason for Issue

Formalisation of diversion routeing to and from White City Bus Station via temporary new Perimeter Road

QSI Points are highlighted

		OUT DIRECTION		
Timing Point Code	Stop Number	S top Name	Metres	Miles
VCSNBP	7817	Grosvenor Gardens / Victoria		
	7819	Victoria Coach Station	451	0.28
	R 0072	Belgravia Police Station	118	0.07
	BP211	E bury S treet	230	0.14
	37398	E aton S quare	332	0.21
	894	S loane S quare S tation	388	0.24
SLSQSS	899	S loane S treet / S loane S quare S tation	192	0.12
	1150	P ont S treet	381	0.24
	210	K nights bridge S tation	474	0.29
	216	K nights bridge S tation / Harrods	320	0.20
BMTRHD	37396	Harrods	169	0.11
	11175	Brompton S quare	313	0.19
	11179	Victoria and Albert Museum	202	0.13
SKENSN	BP5351	S outh Kensington Station	401	0.25
	35673	Onslow Gardens	442	0.27
	11170	Gloucester Road	131	0.08
	11472	C resswell G ardens	281	0.17
	37445	Bolton Gardens / Brompton Library	168	0.10
	36836	R edcliffe G ardens	327	0.20
	29940	E arls C ourt S quare	257	0.16
ECRTWR	29941	Earls Court Station	232	0.14
	BP 2068	West Cromwell Road	447	0.28
	34760	Pembroke Road	164	0.10
	11165	S carsdale Villas	381	0.24
	1399	Pembroke Place	216	0.13
	126	Kensington High Street / Earls Court Rd	175	0.11
KENSAR	11195	Warwick Gardens	306	0.19
	1059	Holland Road / Kensington Olympia Stn	287	0.18
	11196	Holland Gardens	253	0.16
	1791	R ussell G ardens	268	0.17
	11197	Lower Addison Gardens	210	0.13
	839	Holland Road / Upper Addison Gardens	194	0.12
SHEPSI	BP5232	S hepherd's Bush S tation	375	0.23
WCTYBS	BP5255	White City Bus Station	1289	0.80
		Total Route Mileage - Out Direction	10374	6.45

ming Point Code	Stop Number	S top Name	Metres	Mile
WCTYBS	BP5239	White City Bus Station		
SHEPSI	BP5234	S hepherd's Bush Station	1462	0.9
	34171	Holland Road / Upper Addison Gardens	359	0.2
	34172	Lower Addison Gardens	267	0.1
	34173	R ussell Gardens	260	0.1
	29935	S t B arnabas C hurch	324	0.2
KENSAR	35202	Warwick Gardens	357	0.2
	20591	Kensington High Street / Earls Court Rd	205	0.1
	1400	Earls Court Road / Pembroke Place	209	0.1
	11166	P embroke R oad	254	0.1
	1566	C romwell R oad	169	0.1
	11476	Nevern Place	227	0.1
ECRTEC	11164	E arls C ourt S tation	199	0.1
	11162	Earls Court Road / Old Brompton Road	239	0.1
	11171	Bolton Gardens / Brompton Library	323	0.2
	11471	C resswell G ardens	244	0.1
	11169	G loucester R oad	185	0.1
	35674	Onslow Gardens	168	0.1
SKENSN	16870	S outh K ensington S tation	448	0.2
	11178	Victoria and Albert Museum	435	0.2
	37304	Brompton S quare	281	0.1
BMTRHD	36598	Harrods	316	0.2
	213	K nights bridge S tation	196	0.1
	20821	S loane S treet / K nightsbridge S tation	350	0.2
	1151	P ont S treet	336	0.2
SLSQSS	3900	S loane S quare	527	0.3
	37407	S loane S quare S tation	163	0.1
	37402	E aton S quare	330	0.2
	37408	Victoria Coach Station	279	0.1
	35312	E ccleston Bridge	266	0.1
VCSNBP	BP5458	Victoria Station / Grosvenor Gardens	333	0.2
		Total Route Mileage - Back Direction	9711	6.03