7. Service Specification

Route: 270 Contract Reference QC40903

This Service Specification forms section 7 of the ITT and should be read in conjunction with the ITT document, Version 1 dated 29 September 2011.

You are formally invited to tender for the provision of the bus service detailed below and in accordance with this Service Specification. Tenderers must ensure that a Compliant Tender is submitted and this will only be considered for evaluation if all parts of the Tender documents, as set out in section 11, have been received by the Corporation by the Date of Tender. The Tender must be fully completed in the required format, in accordance with the Instructions to Tenderers. A Compliant Tender must comply fully with the requirements of the Framework Agreement; adhere to the requirements of the Service Specification; and reflect the price of operating the Services with new vehicles.

Terminus Points	Putney Bridge Station to Mitcham, Commonside
	West
Contract Basis	Incentivised
Commencement Date	1 st June 2013
Vehicle Type	87 capacity, dual door, double deck buses
Current Maximum Approved	10.1 metres long and 2.55 metres wide
Dimensions	
New Vehicles Mandatory	Yes
Hybrid Price Required	No
Sponsored Route	No
Minimum Performance Standard	Average Excess Wait Time - No more than 1.20
	minutes
Extension Threshold	Average Excess Wait Time Threshold - 1.05 minutes
Advertising Rights	Operator
Minimum Operated Mileage	No less than 98.00%
Standard	

The Date of Tender for this ITT is: No later than 12 Noon on 30th April 2012

Tenderers should refer to section 3 of Part A for the Service Specification Explanatory Notes and Appendix B of section 5 for the Example Service Specification of the ITT document.

SERVICE SPECIFICATION

- 1) SERVICE SPEC ROUTE SPECIFICATION INFORMATION
- 2) NOTES
- 3) SCHEDULE REQUIREMENTS & PINCHPOINTS
- 4) OPERATIONAL CONSIDERATIONS
- 5) ROUTE RECORD, CURRENT PERFORMANCE, QSI BY TIME OF DAY, IBUS MILEAGE & QSI POINTS

2) NOTES

Proposed Changes:

At this time, no changes are proposed to the existing service for introduction prior to the commencement of the new Route Agreement for Route No. 270.

Tenderers should note that there are no changes proposed as part of this Service Specification for Route No. 270.

3) SCHEDULE REQUIREMENTS & PINCHPOINTS

3.1) MONDAY TO FRIDAY SCHEDULE REQUIREMENTS & PINCHPOINTS

Putney Bridge	Station to Mitc	ham,	Mitcham, Commonside West to Putney				
Commonside V	Vest		Bridge Station				
First departure	no later than C	500.	First departure	no later than 0	510.		
0455 - 0630	Every 15 minu	utes	0505 - 0605	Every 15 min	utes		
0631 - 0655	Every 12 minu	utes	0606 - 1825	Every 10 min	utes		
0656 - 1905	Every 10 minu	utes	1826 - 0010	Every 12 minutes			
1906 - 0020	Every 12 minu	utes					
Last departure	no earlier than	0015.	Last departure no earlier than 0005.				
Pinchpoints							
Tooting	0745 - 0845	10 minutes	Wandsworth,	0730 - 0830	10 minutes		
Broadway,	1530 - 1630	10 minutes	Southside	1530 - 1630	10 minutes		
Mitcham							
Road							

3.2) MONDAY TO FRIDAY SCHOOLDAYS SCHEDULE REQUIREMENTS

Putney Bridge	Station to Mitc	ham,	Mitcham, Commonside West to Putney					
Commonside V	Vest		Bridge Station					
First departure	no later than C	500.	First departure	no later than 0	510.			
0455 - 0630	Every 15 minu	utes	0505 - 0605	Every 15 min	utes			
0631 - 0655	Every 12 minu	utes	0606 - 0710	Every 10 min	utes			
0656 - 1905	Every 10 minu	utes	0711 - 0810	Every 8-9 m	inutes			
				(7 buses per l	hour)			
1906 - 0020	Every 12 minu	utes	0811 - 1825	Every 10 minutes				
			1826 - 0010	Every 12 minutes				
Last departure	no earlier than	0015.	Last departure no earlier than 0005.					
Pinchpoints								
Tooting	0745 - 0845 10 minutes		Wandsworth,	0730 - 0740	10 minutes			
Broadway,	1530 - 1630 10 minutes		Southside	0741 - 0840	9 minutes			
Mitcham				1520 1620	10 minutos			
Road				1530 - 1630	10 minutes			

3.3) SATURDAY AND GOOD FRIDAY SCHEDULE REQUIREMENTS & PINCHPOINTS

Putney Bridge	Station to Mitcl	ham,	Mitcham, Commonside West to Putney				
Commonside \	Vest		Bridge Station				
First departure	no later than C)500.	First departure	no later than 0	510.		
0455 - 0745	Every 20 minu	utes	0505 - 0725	Every 20 minu	utes		
0746 - 0800	Every 15 minu	utes	0726 - 0755	Every 15 minu	utes		
0801 - 0835	Every 12 minu	utes	0756 - 0820	Every 12 minutes			
0836 - 1905	Every 10 minu	utes	0821 - 1800	Every 10 minutes			
1906 - 0020	Every 12 minu	utes	1801 - 0010	Every 12 minutes			
Last departure	no earlier than	0015.	Last departure no earlier than 0005.				
Pinchpoints							
Tooting	0930 - 1030	10 minutes	Wandsworth,	0930 - 1030	10 minutes		
Broadway,			Southside				
Mitcham							
Road							

3.4) SUNDAY AND PUBLIC HOLIDAY SCHEDULE REQUIREMENTS & PINCHPOINTS

Putney Bridge	Station to Mitc	ham,	Mitcham, Commonside West to Putney						
Commonside \	Nest		Bridge Station						
First departure	no later than C)500.	First departure	no later than 0	510.				
0455 - 0735	Every 30 minu	utes	0505 - 0710	Every 30 min	utes				
0736 - 0815	Every 20 minu	utes	0711 - 0810	Every 20 min	utes				
0816 - 0915	Every 15 minu	utes	0811 - 0910	Every 15 minutes					
0916 - 0020	Every 12 minu	utes	0911 - 0010	Every 12 min	Every 12 minutes				
Last departure	no earlier than	0015.	Last departure no earlier than 0005.						
Pinchpoints			· · · ·						
Tooting	1050 - 1150	12 minutes	Wandsworth,	1000 - 1100	12 minutes				
Broadway,			Southside						
Mitcham									
Road									

Putney Bridge	Station to Mitcl	ham,	Mitcham, Commonside West to Putney					
Commonside \	Nest		Bridge Station		-			
First departure	no later than C	815.	First departure	no later than 0	810.			
0810 - 0915	Every 15 minu	utes	0805 - 0910	Every 15 minu	utes			
0916 - 0020	Every 12 minu	utes	0911 - 0010	Every 12 minutes				
Last departure no earlier than 0015.			Last departure no earlier than 0005.					
Pinchpoints								
Tooting	1050 - 1150	12 minutes	Wandsworth,	1000 - 1100	12 minutes			
Broadway,			Southside					
Mitcham								
Road								

3.4) BOXING DAY SCHEDULE REQUIREMENTS & PINCHPOINTS

4) OPERATIONAL CONSIDERATIONS

- 4.1) Route No. 270 should interwork with Route No. 44 between Tooting Broadway, Mitcham Road and Wandsworth, Southside when both services are operating at a frequency of every 10 minutes. Please note, Route No. 44 is being retendered as part of Tranche 408, and options have been specified.
- 4.2 When compiling schedules Tenderers are asked to consider passengers making connections to other services at the following locations: Putney Bridge LUL Station, Earlsfield Station, Tooting Broadway LUL Station, and Tooting Station.
- 4.3) Route No. 270 can suffer unpredictable traffic delays in the Putney, Wandsworth and Tooting areas, particularly during peak periods.

5) ROUTE RECORD, CURRENT PERFORMANCE, QSI BY TIME OF DAY, IBUS MILEAGE & QSI POINTS

- 5.1) ROUTE RECORD As per Busnet Printout.
- 5.2) CURRENT PERFORMANCE As per current print out.
- 5.3) QSI BY TIME OF DAY As per current print out
- 5.4) IBUS MILEAGE & QSI POINTS As per current print out.

LONDON BUSES - ROUTE DESCRIPTION

ROUTE 270: Putney Bridge Station - Mitcham, Commonside West

Date of Structural Change: 1 June 2013.Date of Service Change: 1 June 2013.Reason for Issue: New contract, not yet awarded.

STREETS TRAVERSED

Towards Mitcham, Commonside West: Station Approach, Ranelagh Gardens, Fulham High Street, Gonville Street, Putney Bridge Approach, Putney Bridge, Putney High Street, Putney Bridge Road, Armoury Way, Ram Street, Garratt Lane, Tooting Broadway, Mitcham Road, London Road, Holborn Way, Upper Green West, Upper Green East, Commonside West, Turning Circle, Commonside West.

Towards Putney Bridge Station: Commonside West, Upper Green East, London Road, Raleigh Gardens, Holborn Way, London Road, Mitcham Road, Tooting Broadway, Garratt Lane, Wandsworth High Street, Putney Bridge Road, Putney High Street, Putney Bridge, Putney Bridge Approach, Gonville Street.

AUTHORISED STANDS, CURTAILMENT POINTS, & BLIND DESCRIPTIONS

Please note that only stands, curtailment points, & blind descriptions as detailed in this contractual document may be used.

PUTNEY BRIDGE STATION

Private stand for 8 buses in two sections of Station Approach - on north side of northern arm (5 buses) and extending 59 metres west and off-side on eastern arm (3 buses) and extending 38 metres north.

Buses proceed from Gonville Street via Station Approach to stand, departing to Station Approach. Set down in Gonville Street, at Alighting Point (20797 - Putney Bridge Station <>, Last Stop on LOR: 20797 - Putney Bridge Station <>) and pick up in Station Approach, at Stop FC (411 - Putney Bridge Station <>, First Stop on LOR: 411 - Putney Bridge Station <>).

AVAILABILITY:	At any time.
OPERATING RESTRICTIONS:	No more than 1 bus on Route 270 should be scheduled
	to stand at any one time.
MEAL RELIEFS:	No meal relief vehicles to stand at any time.
FERRY VEHICLES:	No ferry vehicles to park on stand at any time.
BLIND DISPLAY:	Putney Bridge.
OTHER INFORMATION:	Toilets available Mon-Sat 0600 - 0030, Sun 0700 - 0030.

WANDSWORTH, RAM STREET (from MITCHAM, COMMONSIDE WEST)

Public stand for two buses on east side of Ram Street, commencing at a point 36 metres south of Shoreham Close extending 20 metres north.

Buses proceed from Garratt Lane via Wandsworth High Street, Wandsworth Plain, Armoury Way and Ram Street to stand, departing to Ram Street. Set down in Garratt Lane, at Stop V (36729 - Garratt Lane / Southside Shopping Centre, Last Stop on LOR: 36729 - Garratt Lane / Southside Shopping Centre) and pick up in Ram Street, at Stop R (8927 - Ram Street, First Stop on LOR: 8927 - Ram Street).

AVAILABILITY: OPERATING RESTRICTIONS: Unscheduled curtailments only. MEAL RELIEFS: FERRY VEHICLES: BLIND DISPLAY:

At any time. No meal relief vehicles to stand at any time. No ferry vehicles to park on stand at any time. Wandsworth.

GARRATT LANE, WIMBLEDON ROAD (from Putney Bridge Station)

Public stand for one bus on south side of Wimbledon Road, commencing opposite the party wall of 10/12 and extending 12 metres east.

Buses proceed from Garratt Lane via Wimbledon Road to stand, departing via Wimbledon Road and Summerstown to Garratt Lane. Set down in Garratt Lane, at stop SH (8833 - Summerstown, Last Stop on LOR: 8833 - Summerstown) and pick up in Garratt Lane, at stop SD (8832 - Burntwood Lane, First Stop on LOR: 8832 - Burntwood Lane).

AVAILABILITY:	At any time.
OPERATING RESTRICTIONS:	Unscheduled curtailments only.
MEAL RELIEFS:	No meal relief vehicles to stand at any time.
FERRY VEHICLES:	No ferry vehicles to park on stand at any time.
BLIND DISPLAY:	Garratt Lane, Wimbledon Road.
OTHER INFORMATION:	Buses must not use Keeble Street, and must not stand
	for longer than 10 minutes.

TOOTING STATION, LONGLEY ROAD (from Putney Bridge Station)

Public stand for two buses on south side of Longley Road commencing 6.5 metres west of lamp standard 5E18 and extending 29 metres west.

Buses proceed from Mitcham Road via Longley Road to stand, departing via Longley Road, Bickersteth Road and Renmuir Street to Mitcham Road. Set down in Mitcham Road, at Stop TT (435 - Tooting Station #, Last Stop on LOR: 435 - Tooting Station #) and pick up in Mitcham Road, at Stop TD (434 - Mitcham Road / Tooting Station #, First Stop on LOR: 434 - Mitcham Road / Tooting Station #).

AVAILABILITY:	At any time.
OPERATING RESTRICTIONS:	Unscheduled curtailments only.
MEAL RELIEFS:	No meal relief vehicles to stand at any time.
FERRY VEHICLES:	No ferry vehicles to park on stand at any time.
BLIND DISPLAY:	Tooting Station.

MITCHAM, FAIR GREEN (from Putney Bridge Station)

Public stand for two buses standing abreast on the offside of Raleigh Gardens (west arm) in the buses only bay.

Buses proceed from Upper Green West via London Road and Raleigh Gardens to stand, departing to Raleigh Gardens. Set down in Upper Green West, at Stop H (BP637 - Mitcham Fair Green, Last Stop on LOR: 8803 - Downe Road) and pick up in Raleigh Gardens, at Stop C (R0676 - Raleigh Gardens, First Stop on LOR: R0676 - Raleigh Gardens).

AVAILABILITY:At any time.OPERATING RESTRICTIONS:Unscheduled curtailments onlyMEAL RELIEFS:No meal relief vehicles to stand at any time.FERRY VEHICLES:No ferry vehicles to park on stand at any time.BLIND DISPLAY:Mitcham.

MITCHAM, COMMONSIDE WEST

Public stand for four buses in 2 portions on the west side of Commonside West. 1- Stand for one bus commencing 26 metres north of lamp standard CO98/11 extending 10 metres south.

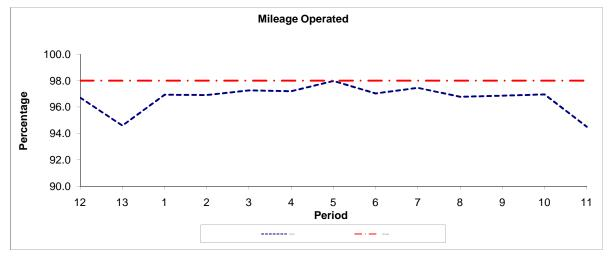
2- Stand for three buses commencing 19 metres north of lamp standard CO98/09 extending 33 metres south.

Buses proceed from Commonside West direct to stand, departing to Commonside West. Set down in Commonside West, at Stop M (8794 - Madeira Road, Last Stop on LOR: 8794 - Madeira Road) and pick up in Commonside West, at stop N (8798 - Three Kings Pond, First Stop on LOR: 8798 - Three Kings Pond).

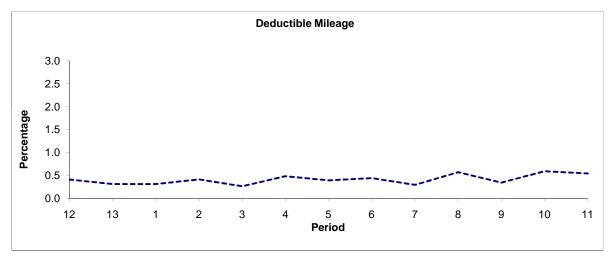
AVAILABILITY:	At any time.
OPERATING RESTRICTIONS:	No more than 2 buses on Route 270 should be
	scheduled to stand at any one time.
MEAL RELIEFS:	No meal relief vehicles to stand at any time.
FERRY VEHICLES:	No ferry vehicles to park on stand at any time.
BLIND DISPLAY:	Mitcham.

PART B - PERFORMANCE STATISTICS

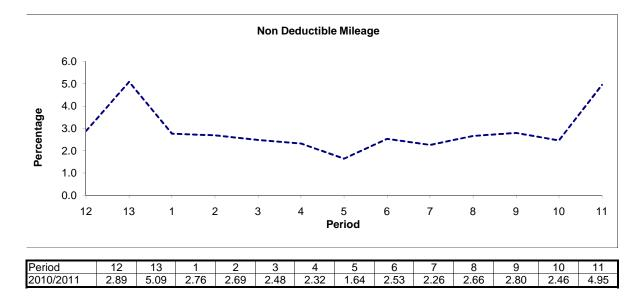
Route 270

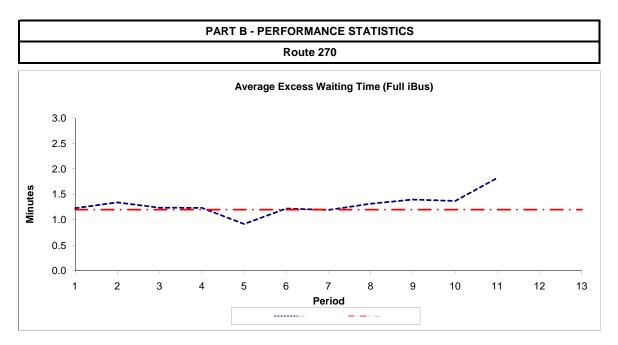


Period	12	13	1	2	3	4	5	6	7	8	9	10	11
2010/2011	96.71	94.60	96.93	96.90	97.26	97.20	97.97	97.03	97.45	96.77	96.86	96.95	94.51
Min Standard	98.00	98.00	98.00	98.00	98.00	98.00	98.00	98.00	98.00	98.00	98.00	98.00	98.00

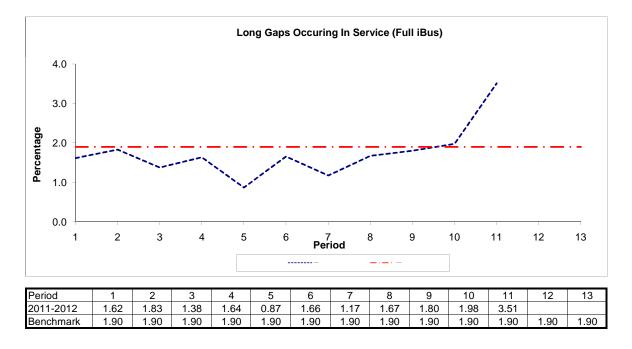


Period	12	13	1	2	3	4	5	6	7	8	9	10	11
2010/2011	0.41	0.31	0.31	0.41	0.26	0.48	0.39	0.44	0.29	0.57	0.34	0.59	0.54





Period	1	2	3	4	5	6	7	8	9	10	11	12	13
2011-2012	1.23	1.34	1.24	1.23	0.92	1.22	1.19	1.32	1.40	1.37	1.82		
Min Standard	1.20	1.20	1.20	1.20	1.20	1.20	1.20	1.20	1.20	1.20	1.20	1.20	1.20



Note : Reliability is actual performance under full iBus (4 weeks data). Minimum Standards and Benchmarks are those applicable under the new contract.

ROUTE 270 - FULL IBUS RESULTS BY TIME OF DAY QUARTERS 1 to 3 2011/12 (01/04/11 - 09/12/11)

MONDAY - FRIDAY

Time Period	Expected Buses	On AVL (%)	Scheduled Waiting Time (SWT) (mins)	Excess Waiting Time (EWT) (mins)	Actual Waiting Time (AWT) (mins)	Probability of Waiting < 10 mins (%)	Probability of Waiting 10-20 mins (%)	Probability of Waiting 20-30 mins (%)	Probability of Waiting > 30 mins (%)	Long Gaps (%)	Maximum Gap (mins)
0500 - 0700	10,420.	95.8	7.05	0.50	7.54	72.0	26.5	1.4	0.1	0.1	44.9
0700 - 1000	25,008.	98.1	4.89	1.04	5.93	84.1	14.8	1.1	0.1	1.3	51.6
1000 - 1300	24,384.	96.8	5.00	1.09	6.09	81.5	17.2	1.1	0.2	1.3	55.6
1300 - 1600	24,931.	94.2	4.92	1.54	6.46	78.7	19.2	1.9	0.2	2.3	74.5
1600 - 1900	24,057.	99.8	4.97	1.28	6.25	81.1	17.3	1.4	0.2	1.7	53.8
1900 - 2200	20,692.	97.1	5.74	1.13	6.87	74.9	22.8	1.9	0.4	1.1	54.0
2200 - 2400	13,175.	100.1	6.00	1.56	7.56	71.2	25.1	3.4	0.3	1.3	61.8
Summary	142,667.	97.3	5.15	1.22	6.37	79.9	18.4	1.5	0.2	1.5	74.5

SATURDAY

Time Period	Expected Buses	On AVL (%)	Scheduled Waiting Time (SWT) (mins)	Excess Waiting Time (EWT) (mins)	Actual Waiting Time (AWT) (mins)	Probability of Waiting < 10 mins (%)	Probability of Waiting 10-20 mins (%)	Probability of Waiting 20-30 mins (%)	Probability of Waiting > 30 mins (%)	Long Gaps (%)	Maximum Gap (mins)
0500 - 0700	1,315.	98.3	9.89	0.19	10.08	54.2	40.2	5.3	0.2	0.0	41.4
0700 - 1000	3,903.	95.2	6.35	0.98	7.33	75.0	23.3	1.6	0.1	0.5	42.6
1000 - 1300	4,962.	96.2	5.00	1.15	6.15	80.8	17.7	1.3	0.2	1.5	36.8
1300 - 1600	5,004.	95.2	5.00	1.78	6.78	76.0	20.6	3.0	0.4	3.4	46.9
1600 - 1900	4,891.	99.8	5.06	1.14	6.20	81.4	17.3	1.2	0.1	1.2	35.7
1900 - 2200	4,308.	98.6	5.74	1.09	6.83	75.6	22.6	1.7	0.1	0.7	40.2
2200 - 2400	2,710.	97.4	6.00	1.98	7.98	67.0	27.7	4.9	0.4	2.1	41.1
Summary	27,093.	97.1	5.42	1.30	6.72	77.1	20.6	2.1	0.2	1.7	46.9

SUNDAY AND BANK HOLIDAYS

Time Period	Expected Buses	On AVL (%)	Scheduled Waiting Time (SWT) (mins)	Excess Waiting Time (EWT) (mins)	Actual Waiting Time (AWT) (mins)	Probability of Waiting < 10 mins (%)	Probability of Waiting 10-20 mins (%)	Probability of Waiting 20-30 mins (%)	Probability of Waiting > 30 mins (%)	Long Gaps (%)	Maximum Gap (mins)
0500 - 0700	1,155.	96.5	14.61	0.48	15.09	39.7	29.8	25.8	4.8	0.9	88.1
0700 - 1000	3,349.	97.2	8.84	0.69	9.53	62.5	31.8	5.0	0.7	0.2	62.9
1000 - 1300	4,964.	97.4	5.81	0.90	6.71	77.1	21.2	1.4	0.3	0.8	59.7
1300 - 1600	4,773.	97.6	5.91	1.25	7.16	74.1	23.2	2.4	0.3	1.0	45.9
1600 - 1900	4,852.	99.9	5.94	0.91	6.85	76.2	22.1	1.6	0.1	0.7	41.3
1900 - 2200	4,825.	99.7	5.84	1.08	6.92	75.1	23.0	1.8	0.1	0.8	46.3
2200 - 2400	3,060.	101.9	6.00	1.18	7.18	74.6	23.2	1.9	0.3	1.0	59.9
Summary	26,978.	98.7	6.33	1.00	7.33	73.7	23.4	2.6	0.4	0.8	88.1

ALL DAYS

Time Period	Expected Buses	On AVL (%)	Scheduled Waiting Time (SWT) (mins)	Excess Waiting Time (EWT) (mins)	Actual Waiting Time (AWT) (mins)	Probability of Waiting < 10 mins (%)	Probability of Waiting 10-20 mins (%)	Probability of Waiting 20-30 mins (%)	Probability of Waiting > 30 mins (%)	Long Gaps (%)	Maximum Gap (mins)
0500 - 0700	12,890.	96.1	7.77	0.47	8.24	68.4	28.0	3.3	0.4	0.1	88.1
0700 - 1000	32,260.	97.6	5.22	1.02	6.23	82.2	16.4	1.3	0.1	1.2	62.9
1000 - 1300	34,310.	96.8	5.09	1.08	6.17	80.9	17.8	1.2	0.2	1.2	59.7
1300 - 1600	34,708.	94.8	5.04	1.54	6.58	77.8	19.9	2.1	0.2	2.3	74.5
1600 - 1900	33,800.	99.8	5.08	1.23	6.30	80.6	17.8	1.4	0.2	1.5	53.8
1900 - 2200	29,825.	97.7	5.75	1.12	6.87	75.0	22.8	1.9	0.3	1.1	54.0
2200 - 2400	18,945.	100.0	6.00	1.56	7.56	71.2	25.2	3.3	0.3	1.4	61.8
Summary	196,738.	97.5	5.30	1.21	6.50	78.9	19.2	1.7	0.2	1.5	88.1

Transport for London - QSI Points and Mileage

Route

270 Service change 22719

Date 2 November 2009 Locations shaded in blue denote QSI points under Full iBus out DIRECTION

		OUT DIRECTION				
Timing Point Code	Stop Number	Stop Name	Metres	Miles	Timing Point Code	Stop Number
PUTBSN S	PUTBSN S	PUTNEY BRIDGE STATION			MTCHCW S	MTCHCW S
PUTBSN	411	Putney Bridge Station	0	0.00	MTCHCW	8798
	31090	Putney Bridge Station / Gonville Street	241	0.15		17574
	29620	Putney / St Mary's Church	382	0.24		R0676
	8871	Brewhouse Lane	187	0.12		20599
	8867	Deodar Road	435	0.27		8806
	8865	Skelgill Road / Wandsworth Park	179	0.11		8810
	8863	Fawe Park Road / Wandsworth Park	291	0.18		8812
	8861	Frogmore	319	0.20		16
	29584	Armoury Way	241	0.15		434
	8927	Ram Street	511	0.32		3197
WANDSS	13362	Garratt Lane / Southside Shopping Centre	170	0.11		R0275
	8853	Mapleton Road	224	0.14		8817
	8851	The Old Sergeant	287	0.18	TTBYMR	25286
	8847	Swaffield Road	370	0.23	TTBYGL	BP3481
	8845	Henry Prince Estate	245	0.15		8822
ESFDSN	8841	Earlsfield Road	377	0.23		8824
	8839	Earlsfield Station	262	0.16		8827
	8837	Isis Street	258	0.16		8828
	8834	Waldron Road	190	0.12		8832
	BP3480	Burntwood Lane	164	0.10		8835
	8833	Summerstown	305	0.19		8836
	8826	Wimbledon Road	349	0.22		8838
	8825	Streatham Cemetery	274	0.17	ESFDSN	8840
	8823	Fairlight Road	303	0.19		8844
TTBYGL	8919	Tooting Broadway Station	348	0.22		8846
TTBYMR	25655	Mitcham Road / Tooting Broadway Station	246	0.15		8850
	8816	Tooting / The Mitre	241	0.15		8852
	29679	Amen Corner	219	0.14	WANDSS	36729
	435	Tooting Station	421	0.26		20651
	8813	Gorringe Park Avenue	407	0.25		20433
	8811	London Road / Figge's Marsh	217	0.13		8862
	8807	Eveline Road	377	0.23		8864
	8803	Downe Road	491	0.31		8866
	BP683	Mitcham Fair Green	442	0.27		8870
	8797	Three Kings Pond	415	0.26		35157
MTCHCW	8794	Madeira Road	242	0.15	PUTBSN	20797
MTCHCW S	MTCHCW S	Mitcham, Commonside West	0	0.00	PUTBSN S	PUTBSN S
	anchew 3	initeriarii, commonaide west	U	0.00	. 0105145	10105145
			10630	6.61		
	TOTAL ROUTE	E MILEAGE - OUT DIRECTION	metres	miles		TOTAL ROUTE
			menes	THICS		

		BACK DIRECTION		
Timing Point				
Code	Stop Number	Stop Name	Metres	Miles
MTCHCW S	MTCHCW S	Mitcham, Commonside West		
MTCHCW	8798	Three Kings Pond	0	0.00
	17574	Mitcham Fair Green	267	0.17
	R0676	Raleigh Gardens	293	0.18
	20599	Downe Road	327	0.20
	8806	Eveline Road	279	0.17
	8810	London Road / Figge's Marsh	521	0.32
	8812	Gorringe Park Avenue	257	0.16
	16	Tooting Station	233	0.14
	434	Mitcham Road / Tooting Station	187	0.12
	3197	Amen Corner	169	0.11
	R0275	Tooting / The Mitre	332	0.21
	8817	Bickley Street	239	0.15
TTBYMR	25286	Tooting Broadway Station	149	0.09
TTBYGL	BP3481	Garratt Lane / Tooting Broadway	209	0.13
	8822	Fairlight Road	438	0.27
	8824	Streatham Cemetery	257	0.16
	8827	Wimbledon Road	210	0.13
	8828	Huntspill Street	243	0.15
	8832	Burntwood Lane	337	0.21
	8835	Waldron Road	133	0.08
	8836	Isis Street	404	0.25
	8838	Earlsfield Station	173	0.11
ESFDSN	8840	Earlsfield Road	288	0.18
	8844	Henry Prince Estate	301	0.19
	8846	Swaffield Road	385	0.24
	8850	The Old Sergeant	349	0.22
	8852	Mapleton Road	216	0.13
WANDSS	36729	Garratt Lane / Southside Shopping Centre	271	0.17
	20651	Wandsworth High Street	292	0.18
	20433	Frogmore	308	0.19
	8862	Fawe Park Road / Wandsworth Park	462	0.29
	8864	Skelgill Road / Wandsworth Park	236	0.15
	8866	Deodar Road	186	0.12
	8870	Brewhouse Lane	411	0.26
	35157	Putney / St Mary's Church	296	0.18
PUTBSN	20797	Putney Bridge Station	310	0.19
PUTBSN S	PUTBSN S	PUTNEY BRIDGE STATION	0	0.00
		MILEAGE - BACK DIRECTION	9968	6.19
	TOTAL ROUTE	WILLEAGE - BACK DIKECTION	metres	miles