7. Service Specification

Route: 234 QC46702

This Service Specification forms section 7 of the ITT and should be read in conjunction with the ITT document, Version 1 dated 29 September 2011.

You are formally invited to tender for the provision of the bus service detailed below and in accordance with this Service Specification. Tenderers must ensure that a Compliant Tender is submitted and this will only be considered for evaluation if all parts of the Tender documents, as set out in section 11, have been received by the Corporation by the Date of Tender. The Tender must be fully completed in the required format, in accordance with the Instructions to Tenderers. A Compliant Tender must comply fully with the requirements of the Framework Agreement; adhere to the requirements of the Service Specification; and reflect the price of operating the Services with new vehicles.

| Terminus Points | Barnet, The Spires and Highgate Wood, Sussex |
|------------------------------|---|
| | Gardens |
| Contract Basis | Incentivised |
| Commencement Date | 31 st January 2015 |
| Vehicle Type | 60 capacity, dual door, single deck buses |
| Current Maximum Approved | 9.6 metres long and 2.45 metres wide |
| Dimensions | |
| New Vehicles Mandatory | Yes |
| Hybrid Price Required | Yes |
| Sponsored Route | No |
| Advertising Rights | Operator |
| Minimum Performance Standard | Average Excess Wait Time - No more than 0.90 |
| | minutes |
| Extension Threshold | Average Excess Wait Time Threshold - 0.80 minutes |
| Minimum Operated Mileage | No less than 98.00% |
| Standard | |

The Date of Tender for this ITT is: No later than 12 Noon on Monday 10th March 2014

Tenderers should refer to section 3 of Part A for the Service Specification Explanatory Notes and Appendix B of section 5 for the Example Service Specification of the ITT document.

SERVICE SPECIFICATION

- 1) SERVICE SPEC ROUTE SPECIFICATION INFORMATION
- 2) NOTES
- 3) SCHEDULE REQUIREMENTS & PINCHPOINTS
- 4) OPERATIONAL CONSIDERATIONS
- 5) ROUTE RECORD, CURRENT PERFORMANCE, QSI BY TIME OF DAY, IBUS MILEAGE & QSI POINTS

2) NOTES

Proposed Changes:

At this time, no changes are proposed to the existing service for introduction prior to the commencement of the new Route Agreement for Route No. 234.

Tenderers should note that the following alterations (subject to consultation) are proposed as part of this Service Specification for introduction with the new Route Agreement:

- Monday to Saturday daytimes frequency is reduced from every 10 minutes to every 12 minutes.
- 60 capacity, dual door, single deck buses will be specified, subject to a satisfactory route test

Hail & ride operation and/or limited stop/express sections:

Hail and ride operation, with buses stopping wherever it is safe to set down and pick up passengers, applies on the following sections of Route No. 234:

Towards Highgate Wood, Sussex Gardens - (Muswell Hill) Trott Road, Coppetts Road, Pages Lane

Towards Barnet, The Spires - (Muswell Hill) Pages Lane, Creighton Avenue, Coppetts Road, Trott Road

Operators should provide the following prices:

- 1. Annual diesel price based on minimum 5 year contract.
- 2. Annual hybrid price based on minimum 5 year contract.
- 3. Annual hybrid price with upfront payment of capital difference between diesel and hybrid for 5 year contract.

All tender prices should be based on the gross fuel cost exclusive of BSOG payments which will not be claimable from DfT after 1st October 2013.

It is anticipated that Cashless Boarding will be extended throughout London at some stage during the lifetime of this contract. Tenderers are required to identify and submit the level of saving that could be achieved if the scheme is introduced.

3) SCHEDULE REQUIREMENTS & PINCHPOINTS

3.1) MONDAY TO FRIDAY SCHEDULE REQUIREMENTS & PINCHPOINTS

| Barnet, The Sp | ires to Highgate | e Wood | Highgate Woo | od Sussex | Gardens to | | |
|--------------------------------------|------------------|--------------------------------------|--|------------------|------------|--|--|
| Sussex Gardens | | | Highgate Wood, Sussex Gardens to Barnet, The Spires | | | | |
| First departure | | 1455 | First departure no later than 0530 | | | | |
| | | | | | | | |
| 0450 - 0535 | Every 20 minu | utes | 0525 - 0630 | Every 20 minu | utes | | |
| 0536 - 0620 | Every 15 minu | utes | 0631 - 0700 | Every 15 minutes | | | |
| 0621 - 1910 | Every 12 minu | utes | 0701 - 2010 | Every 12 minutes | | | |
| 1911 - 2355 | Every 20 minu | utes | 2011 - 0035 | Every 20 minutes | | | |
| Last departure no earlier than 2350. | | Last departure no earlier than 0030. | | | | | |
| Pinchpoints | | | | | | | |
| Colney Hatch | 0730 - 0900 | 12 minutes | Friern Barnet, | 0735 - 0905 | 12 minutes | | |
| Lane, Tesco | 1500 - 1630 | 12 minutes | Town Hall | 1505 - 1635 | 12 minutes | | |

3.2) SATURDAY AND GOOD FRIDAY SCHEDULE REQUIREMENTS & PINCHPOINTS

| Barnet, The Sp | ires to Highgate | e Wood, | Highgate Woo | od, Sussex | Gardens to | 0 | |
|--------------------------------------|------------------|------------|--------------------------------------|------------------|------------|---|--|
| Sussex Garder | าร | | Barnet, The Spires | | | | |
| First departure | no later than 0 |)455. | First departure no later than 0530 | | | | |
| 0450 - 0710 | Every 20 minu | ites | 0525 - 0730 | Every 20 minutes | | | |
| 0711 - 0740 | Every 15 minu | ites | 0731 - 0830 | Every 15 minutes | | | |
| 0741 - 1800 | Every 12 minu | ites | 0831 - 1900 | Every 12 minutes | | | |
| 1801 - 1830 | Every 15 minu | ites | 1901 - 1930 | Every 15 minutes | | | |
| 1831 - 2355 | Every 20 minu | ites | 1931 - 0035 | Every 20 minutes | | | |
| Last departure no earlier than 2350. | | | Last departure no earlier than 0030. | | | | |
| Pinchpoints | | | | | | | |
| Colney | 0905 - 1035 | 12 minutes | Friern | 0900 - 1030 | 12 minutes | 5 | |
| Hatch Lane, | | | Barnet, Town | | | | |
| Tesco | | | Hall | | | | |

3.3) SUNDAY AND PUBLIC HOLIDAYS (EXCEPT GOOD FRIDAY AND CHRISTMAS DAY) SCHEDULE REQUIREMENTS & PINCHPOINTS

| Barnet, The Sp | ires to Highgate | e Wood, | Highgate Woo | od, Sussex | Gardens to | | | | |
|--------------------------------------|------------------|------------|--------------------------------------|------------------|------------|--|--|--|--|
| Sussex Garder | าร | | Barnet, The Spires | | | | | | |
| First departure | no later than C | 645. | First departure no later than 0730 | | | | | | |
| 0640 - 0815 | Every 30 minu | ites | 0725 - 0900 | Every 30 minutes | | | | | |
| 0816 - 2355 | Every 20 minu | ites | 0901 - 0035 | Every 20 minutes | | | | | |
| Last departure no earlier than 2350. | | | Last departure no earlier than 0030. | | | | | | |
| Pinchpoints | Pinchpoints | | | | | | | | |
| Colney | 1005 - 1205 | 20 minutes | Friern | 1000 - 1200 | 20 minutes | | | | |
| Hatch Lane, | | | Barnet, Town | | | | | | |
| Tesco | | | Hall | | | | | | |

Tenderers must identify the cost of the Boxing Day element of this service separately.

4) **OPERATIONAL CONSIDERATIONS**

4.1) Route No. 234 can suffer from unpredictable traffic delays in the High Barnet and East Finchley areas.

5) ROUTE RECORD, CURRENT PERFORMANCE, QSI BY TIME OF DAY, IBUS MILEAGE & QSI POINTS

- 5.1) ROUTE RECORD As per Busnet Printout.
- 5.2) CURRENT PERFORMANCE As per current print out.
- 5.3) QSI BY TIME OF DAY As per current print out.
- 5.4) IBUS MILEAGE & QSI POINTS As per current print out.

LONDON BUSES - ROUTE DESCRIPTION

ROUTE 234: Barnet, The Spires - Highgate Wood, Sussex Gardens

Date of Structural Change: 31 January 2015.Date of Service Change: 31 January 2015.Reason for Issue: New Tender.

STREETS TRAVERSED

Towards Highgate Wood, Sussex Gardens: Stapylton Road, Salisbury Road, Barnet High Street, Barnet Hill, Great North Road, Pricklers Hill, Great North Road, Whetstone High Road, Friern Barnet Lane, Colney Hatch Lane, Trott Road, Coppetts Road, Page's Lane, Colney Hatch Lane, Muswell Hill Broadway, Fortis Green Road, Fortis Green, East Finchley High Road, Great North Road, Archway Road.

Towards Barnet, The Spires: Archway Road, Bakers Lane, North Hill, Great North Road, High Road East Finchley, Fortis Green, Fortis Green Road, Muswell Hill Broadway, Colney Hatch Lane, Page's Lane, Creighton Avenue, Coppetts Road, Trott Road, Colney Hatch Lane, Friern Barnet Lane, Whetstone High Road, Great North Road, Barnet Hill, Barnet High Street, St Albans Road, Stapylton Road.

AUTHORISED STANDS, CURTAILMENT POINTS, & BLIND DESCRIPTIONS

Please note that only stands, curtailment points, & blind descriptions as detailed in this contractual document may be used.

BARNET, THE SPIRES

Public stand for 4 buses in marked bays on east side of Stapylton Road commencing opposite and 9 metres north of Lamp Standard No. 14 and extending 49 metres north. Buses proceed from Stapylton Road direct to stand, departing to Stapylton Road. Set down in Stapylton Road, at Stop S (BP1612 - The Spires, Last Stop on LOR: BP1612 - The Spires) and pick up in Stapylton Road, at Stop S (BP1612 - The Spires, First Stop on LOR: BP1612 - The Spires).

| _ABILITY: | At any time. |
|----------------|---|
| ATING RESTRICT | IS: No more than 2 buses on Route 234 should be |
| | scheduled to stand at any one time. |
| RELIEFS: | No meal relief vehicles to stand at any time. |
| RY VEHICLES: | No ferry vehicles to park on stand at any time. |
| D DISPLAY: | Barnet, The Spires. |
| RELIEFS: | scheduled to stand at any one time. No meal relief vehicles to stand at any time. No ferry vehicles to park on stand at any time. |

BARNET, HIGH STREET (from HIGHGATE WOOD, SUSSEX GARDENS)

Public stand for 3 buses on west side of Barnet High Street commencing 15 metres south of Fitzjohn Avenue and extending 36.2 metres south.

Buses proceed from Barnet High Street direct to stand, departing via Barnet High Street, Wood Street and Wood Street Slip Road to Barnet High Street. Set down in Barnet High Street, at Stop M (9926 - Fitzjohn Avenue, Last Stop on LOR: 35632 - High Barnet Station <>) and pick up in Barnet High Street, at Stop G (4127 - Barnet High Street / Barnet Church, First Stop on LOR: 4127 - Barnet High Street / Barnet Church).

| AVAILABILITY: | At any time. |
|-------------------------|---|
| OPERATING RESTRICTIONS: | Unscheduled curtailments only. |
| MEAL RELIEFS: | No meal relief vehicles to stand at any time. |
| FERRY VEHICLES: | No ferry vehicles to park on stand at any time. |
| BLIND DISPLAY: | Barnet Church. |

BARNET, ODEON (from HIGHGATE WOOD, SUSSEX GARDENS)

Buses proceed from Great North Road via Slip Road Opposite B P Petrol Station and Western Road departing to Great North Road. Set down in Great North Road, at stop R (1334 - Barnet Odeon, Last Stop on LOR: 1334 - Barnet Odeon) and pick up in Great North Road, at stop D (1333 - Barnet Odeon, First Stop on LOR: 1333 - Barnet Odeon).

AVAILABILITY: At OPERATING RESTRICTIONS: **Tu** BLIND DISPLAY: Ba

At any time. **Turning Point Only - Buses must not stand** Barnet, Odeon.

TOTTERIDGE & WHETSTONE STATION

Private stand for 1 bus in Allum Way on east side of marked turning circle at entrance to main car park area of Totteridge & Whetstone Station.

From Barnet, The Spires.

Buses proceed from Whetstone High Road via Totteridge Lane, Allum Way and Totteridge Station Car Park to stand, departing via Totteridge Station Car Park, Allum Way and Totteridge Lane to Whetstone High Road. Set down in Whetstone High Road, at Stop M (4653 - Athenaeum Road, Last Stop on LOR: 4653 - Athenaeum Road) and pick up in Whetstone High Road, at Stop J (3295 - Athenaeum Road, First Stop on LOR: 3295 - Athenaeum Road).

From Highgate Wood, Sussex Gardens.

Buses proceed from Whetstone High Road via Totteridge Lane, Allum Way and Totteridge Station Car Park to stand, departing via Totteridge Station Car Park, Allum Way and Totteridge Lane to Whetstone High Road. Set down in Whetstone High Road, at Stop I (9909 - Whetstone High Road / Friern Barnet Lane, Last Stop on LOR: 9909 - Whetstone High Road / Friern Barnet Lane) and pick up in Whetstone High Road, at Stop E (9910 - Whetstone High Road / Friern Barnet Lane, First Stop on LOR: 9910 - Whetstone High Road / Friern Barnet Lane).

| AVAILABILITY: | At any time. |
|-----------------------|---|
| OPERATING RESTRICTION | IS: Unscheduled curtailments only. |
| MEAL RELIEFS: | No meal relief vehicles to stand at any time. |
| FERRY VEHICLES: | No ferry vehicles to park on stand at any time. |
| BLIND DISPLAY: | Whetstone. |
| | |

FRIERN BARNET, WOODHOUSE ROAD

Public stand for 2 buses on south side of Woodhouse Road, commencing at rear of bus stop 9945 and extending 24 metres east.

From Barnet, The Spires.

Buses proceed from Friern Barnet Lane via Woodhouse Road, Lyndhurst Avenue and Woodhouse Road to stand, departing via Woodhouse Road to Friern Barnet Lane. Set down in Friern Barnet Lane, at Stop FT (1309 - Constable Close, Last Stop on LOR: 1309 - Constable Close) and pick up in Friern Barnet Lane, at Stop FS (1308 - Constable Close, First Stop on LOR: 1308 - Constable Close).

From Highgate Wood, Sussex Gardens.

Buses proceed from Colney Hatch Lane via Woodhouse Road, Lyndhurst Avenue and Woodhouse Road to stand, departing via Woodhouse Road to Colney Hatch Lane. Set down in Colney Hatch Lane, at Stop FK (19609 - Friern Barnet Road, Last Stop on LOR: 19609 - Friern Barnet Road) and pick up in Colney Hatch Lane, at Stop FD (19610 - Friern Barnet Road, First Stop on LOR: 19610 - Friern Barnet Road).

| AVAILABILITY: | At any time. |
|-------------------------|---|
| OPERATING RESTRICTIONS: | Unscheduled curtailments only. |
| MEAL RELIEFS: | No meal relief vehicles to stand at any time. |
| FERRY VEHICLES: | No ferry vehicles to park on stand at any time. |
| BLIND DISPLAY: | Friern Barnet. |

MUSWELL HILL BROADWAY

From Barnet, The Spires.

Buses proceed from Muswell Hill Broadway departing to Muswell Hill Broadway. Set down in Muswell Hill Broadway, at Stop B (1145 - Muswell Hill, Last Stop on LOR: 1145 - Muswell Hill) and pick up in Muswell Hill Broadway, at Stop A (1146 - Queens Avenue, First Stop on LOR: 1146 - Queens Avenue).

From Highgate Wood, Sussex Gardens.

Buses proceed from Muswell Hill Broadway departing to Muswell Hill Broadway. Set down in Muswell Hill Broadway, at Stop F (1147 - Muswell Hill, Last Stop on LOR: 1147 - Muswell Hill) and pick up in Muswell Hill Broadway, at Stop H (25366 - Princes Avenue, First Stop on LOR: 25366 - Princes Avenue).

| AVAILABILITY: | At any time. |
|-------------------------|---|
| OPERATING RESTRICTIONS: | Turning Point Only - Buses must not stand |
| BLIND DISPLAY: | Muswell Hill. |

EAST FINCHLEY STATION FORECOURT (from Barnet, The Spires)

Private stand for one bus on east side of station forecourt, commencing outside the entrance of the Underground Station and extending 12 metres. Buses proceed from East Finchley High Road via East Finchley Station Forecourt to stand, departing via East Finchley Station Forecourt and East Finchley High Road to Fortis Green. Set down in East Finchley High Road, at Stop J (10242 - Fairlawn Avenue, Last Stop on LOR: 10242 - Fairlawn Avenue) and pick up in Fortis Green, at Stop K (12912 - Fairlawn Avenue, First Stop on LOR: 12912 - Fairlawn Avenue).

| At any time. |
|---|
| Unscheduled curtailments only |
| No meal relief vehicles to stand at any time. |
| No ferry vehicles to park on stand at any time. |
| East Finchley. |
| |

HIGHGATE WOOD, SUSSEX GARDENS

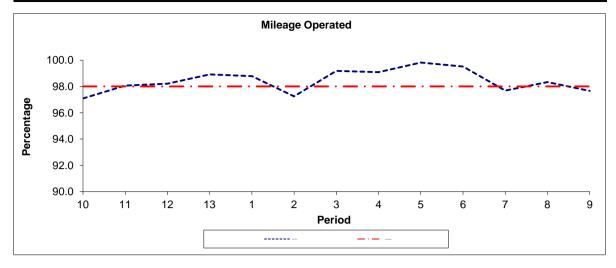
Public stand for 2 buses on north side of Archway Road commencing 68 metres west of junction with Baker's Lane and extending 19.1 metres west.

Buses proceed from Archway Road direct to stand, departing to Archway Road. Set down in Archway Road, at Stop L (BP3537 - Highgate Wood, Last Stop on LOR: BP3537 - Highgate Wood) and pick up in Archway Road, at Stop L (BP3537 - Highgate Wood, First Stop on LOR: BP3537 - Highgate Wood).

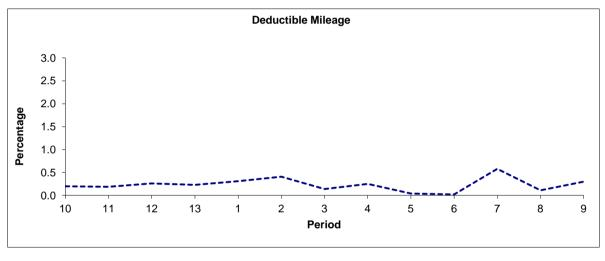
| es on Route 234 should be |
|----------------------------|
| at any one time. |
| es to stand at any time. |
| park on stand at any time. |
| - |
| |

PART B - PERFORMANCE STATISTICS

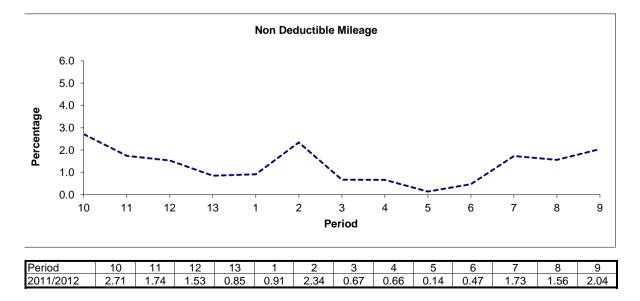
Route 234

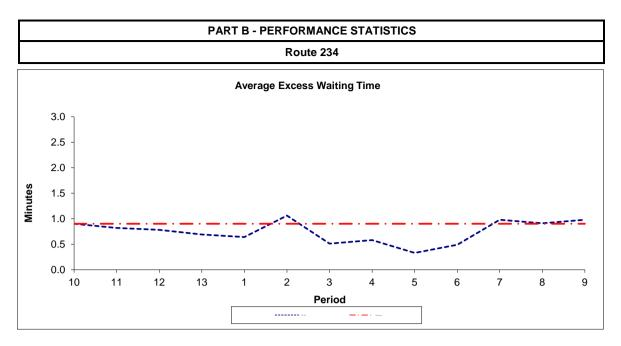


| Period | 10 | 11 | 12 | 13 | 1 | 2 | 3 | 4 | 5 | 6 | 7 | 8 | 9 |
|--------------|-------|-------|-------|-------|-------|-------|-------|-------|-------|-------|-------|-------|-------|
| 2011/2012 | 97.09 | 98.07 | 98.21 | 98.92 | 98.78 | 97.25 | 99.19 | 99.09 | 99.82 | 99.51 | 97.69 | 98.33 | 97.66 |
| Min Standard | 98.00 | 98.00 | 98.00 | 98.00 | 98.00 | 98.00 | 98.00 | 98.00 | 98.00 | 98.00 | 98.00 | 98.00 | 98.00 |

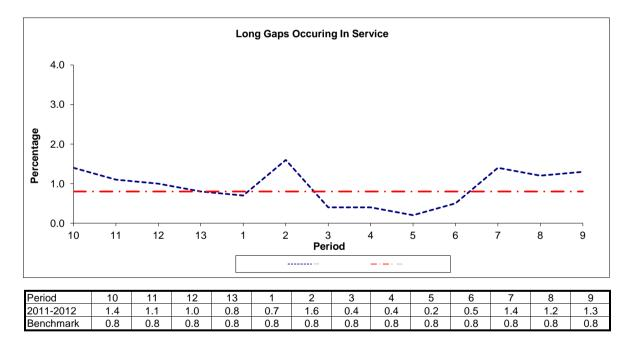


| Period | 10 | 11 | 12 | 13 | 1 | 2 | 3 | 4 | 5 | 6 | 7 | 8 | 9 |
|-----------|------|------|------|------|------|------|------|------|------|------|------|------|------|
| 2011/2012 | 0.20 | 0.19 | 0.26 | 0.23 | 0.31 | 0.41 | 0.14 | 0.25 | 0.04 | 0.02 | 0.58 | 0.11 | 0.30 |





| Period | 10 | 11 | 12 | 13 | 1 | 2 | 3 | 4 | 5 | 6 | 7 | 8 | 9 |
|--------------|------|------|------|------|------|------|------|------|------|------|------|------|------|
| 2011-2012 | 0.90 | 0.82 | 0.78 | 0.69 | 0.64 | 1.06 | 0.51 | 0.58 | 0.33 | 0.49 | 0.98 | 0.91 | 0.98 |
| Min Standard | 0.90 | 0.90 | 0.90 | 0.90 | 0.90 | 0.90 | 0.90 | 0.90 | 0.90 | 0.90 | 0.90 | 0.90 | 0.90 |



Note : Reliability is actual performance under full iBus (4 weeks data). Minimum Standards and Benchmarks are those applicable under the new contract.

Transport for London - QSI Points and Live Mileage List

Reason for Issue

v2.0 - Mileage directly imported from Caesar

| Route | 234 |
|----------------|------------|
| Service change | 27677 |
| Date | 25/06/2011 |
| | |

Version Detail QSI Points are highlighted.

| QOITOINS | are nigniign | OUT DIRECTION | | |
|---------------|----------------|--|------------|--------------|
| Timing | 0 1 | | | |
| Point Code | Stop Number | Stop Name | Metres | Miles |
| BRNTSP | BP1612 | The Spires | | |
| | 80002 | Salisbury Road | 208 | 0.13 |
| | 80003 | Barnet High Street | 247 | 0.15 |
| BRNTHS | 4127 | Barnet High Street / Barnet Church | 261 | 0.16 |
| | 1478 | High Barnet Station / Meadway | 225 | 0.14 |
| | 9923 | High Barnet Station | 340 | 0.21 |
| | 9921 | Potters Lane | 422 | 0.26 |
| BRNTOD | 1333 | Barnet Odeon | 192 | 0.12 |
| | 9919 | Dinsdale Gardens | 334 | 0.21 |
| | 3778 | Lyonsdown Road | 421 | 0.26 |
| | 9917 | Walfield Avenue | 191 | 0.12 |
| | 9915 | Friern Mount Drive Chandos Avenue | 344 | 0.21 |
| MUETOE | 9913 | Athenaeum Road | 315 338 | 0.20 |
| WHETGF | 4653 9910 | Whetstone High Road / Friern Barnet Lane | 254 | 0.21 0.16 |
| | 19616 | Whetstone Police Station | 200 | 0.18 |
| | 19614 | Lawrence Campe Close | 327 | 0.12 |
| | 20910 | Golfside Close | 422 | 0.26 |
| | 1311 | Friary Road | 316 | 0.20 |
| | 19612 | The Ridgeway | 457 | 0.28 |
| FBARTH | 1309 | Constable Close | 512 | 0.32 |
| | 19610 | Friern Barnet Road | 163 | 0.10 |
| | 20146 | Hillside Avenue | 196 | 0.12 |
| CHLNTS | 19541 | North Circular Road | 485 | 0.30 |
| | H0760 | Hail and Ride Coppetts Road | 892 | 0.55 |
| MHILCR | H0847 | Hail and Ride Coppettts Road | 396 | 0.25 |
| MHILBYN | 1145 | Muswell Hill | 1267 | 0.79 |
| | 25366 | Princes Avenue | 297 | 0.18 |
| | 16022 | Muswell Hill Road | 159 | 0.10 |
| | 16024 | Birchwood Avenue | 223 | 0.14 |
| | 16026 | Midhurst Avenue | 383 | 0.24 |
| | 16028 | Twyford Avenue | 454 | 0.28 |
| | 10242 | Fairlawn Avenue | 343 | 0.21 |
| EFLYSN | 27477 | East Finchley Station | 254 | 0.16 |
| | 9877 | The Bishops Avenue | 215 | 0.13 |
| | 9873 | Woodside Avenue | 314 | 0.20 |
| HGWDSG | BP3537 | Highgate Wood | 355 | 0.22 |
| | | | | |
| | | | | |
| | | | | |
| | | Total Route Mileage - Out Direction | 12722 | 7.91 |
| | | | 12722 | 7.91 |

| | | BACK DIRECTION | | |
|-------------------------|----------------|-------------------------------------|--------|-------|
| Timing Point Code | Stop Number | Stop Name | Metres | Miles |
| HGWDSG | BP3537 | Highgate Wood | | |
| | 9874 | Woodside Avenue | 440 | 0.27 |
| | 9878 | The Bishops Avenue | 488 | 0.30 |
| EFLYSN | 14632 | East Finchley Station | 146 | 0.09 |
| | 12912 | Fairlawn Avenue | 375 | 0.23 |
| | 16027 | Twyford Avenue | 274 | 0.17 |
| | 16025 | Midhurst Avenue | 443 | 0.28 |
| | 16023 | Fortismere Avenue | 215 | 0.13 |
| | 16021 | Muswell Hill Road | 338 | 0.21 |
| MHILBYN | 1147 | Muswell Hill | 285 | 0.18 |
| | 1146 | Queens Avenue | 136 | 0.08 |
| | 80010 | Meadow Drive | 278 | 0.17 |
| MHILCR | H0761 | Hail and Ride Coppetts Road | 874 | 0.54 |
| | H0769 | Hail and Ride Coppetts Road | 516 | 0.32 |
| CHLNTS | 19608 | North Circular Road | 848 | 0.53 |
| | 29919 | Firs Avenue | 180 | 0.11 |
| | 20145 | Hillside Avenue | 377 | 0.23 |
| | 19609 | Friern Barnet Road | 181 | 0.11 |
| FBARTH | 1308 | Constable Close | 176 | 0.11 |
| | 19611 | The Ridgeway | 547 | 0.34 |
| | 1310 | Friary Road | 290 | 0.18 |
| | 20909 | Golfside Close | 404 | 0.25 |
| | 19613 | Myddelton Park | 158 | 0.10 |
| | BP173 | Lawrence Campe Close | 207 | 0.13 |
| | 19615 | Whetstone Police Station | 333 | 0.21 |
| | 9909 | ststone High Road / Friern Barnet I | 155 | 0.10 |
| WHETGF | 3295 | Athenaeum Road | 353 | 0.22 |
| | 9912 | Chandos Avenue | 240 | 0.15 |
| | 9914 | Buckingham Avenue | 265 | 0.16 |
| | 9916 | Friern Mount Drive | 190 | 0.12 |
| | 9918 | Walfield Avenue | 200 | 0.12 |
| | 1184 | Lyonsdown Road | 391 | 0.24 |
| | 9920 | Dinsdale Gardens | 261 | 0.16 |
| BRNTOD | 1334 | Barnet Odeon | 322 | 0.20 |
| | 9922 | Underhill | 405 | 0.25 |
| | 35632 | High Barnet Station | 379 | 0.24 |
| BRNTHS | 9927 | Barnet Church | 342 | 0.21 |
| | BP1265 | Barnet High Street | 224 | 0.14 |
| | 18102 | St Albans Road | 251 | 0.16 |
| BRNTSP | BP1612 | The Spires | 246 | 0.15 |
| | | | | |
| | | otal Route Mileage - Back Directio | 12733 | 7.91 |
| | | | 12733 | 7.91 |

TRANCHE 467 Mileage Update