## **CONTRACT SPECIFICATION**

Tenders are requested for the following contract to operate a bus service.

Contract Reference	QC38901
Route Number	214 / N214
Terminus Points	Highgate Village, North Road to Liverpool Street
	Station, Bus Station
Contract Basis	Incentivised
Commencement Date	18 August 2012
Vehicle Type	55 capacity, dual door, single deck buses.
Option 1	
Vehicle Type	87 capacity, dual door, double deck buses will be
Option 2	specified, subject to a satisfactory route test.
Current Maximum Approved	10.1 metres long and 2.4 metres wide
Dimensions	
Advertising Rights	Operator
Sponsored Route	No
Minimum Performance Std	Average Excess Wait Time - No more than 1.20
	minutes
Extension Threshold	Average Excess Wait Time Threshold - 1.05 minutes
Minimum Operated Mileage	No less than 98.00%

Tender Return Date: No later than 12 Noon on 22 August 2011

## SERVICE SPECIFICATION

## CONTENTS

- 1) NOTES
- 2) SCHEDULE REQUIREMENTS & PINCHPOINTS
- 3) QSI POINTS & MILEAGE
- 4) OPERATIONAL CONSIDERATIONS
- 5) CURRENT PERFORMANCE, ROUTE RECORD & IBUS MILEAGE

## 1) NOTES

## Proposed Changes:

At this time, the Corporation expects to implement a change to the existing service prior to the commencement of the new Route Agreement for Route No. 214 & N214.

- From 16<sup>th</sup> April 2011, the stand on the east side of North Road at Highgate has been temporarily closed during building works at Highgate School. This is expected to last 18 months after which the stand will re-open. A temporary stand will be provided on the same side as the North Road stop.
- From June 2011, the section of Liverpool Street, between Old Broad Street and Eldon Street, will close for 5 years as part of the Crossrail construction works. Both the day and night routes will be diverted via London Wall and Old Broad Street westbound and via Eldon Street, Blomfield Street, London Wall and Old Broad Street eastbound.
- A reliability scheme will be introduced incorporating an additional bus and 2 additional duties into the schedules during Monday to Friday interpeaks and early evening and Saturday and Sunday shopping hours and early evening.

Tenderers should note that the following alterations (subject to consultation) are proposed as part of this Service Specification for introduction with the new Route Agreement:

## Option 1

• 55 capacity, dual door, single deck buses will be specified.

## Option 2

 87 capacity, dual door, double deck buses will be specified, subject to a satisfactory route test.

## Option 1 & 2

- Weekend night frequencies are increased from every 12 minutes to every 10 minutes.
- The designation Route No. N214 is used for contractual purposes only. This service will be marketed as Route No. 214. This includes all publicity, including destination blind displays.
- Tenderers must identify the cost of the Nightly element of this service separately.

## 2) SCHEDULE REQUIREMENTS & PINCHPOINTS

## 2.1) MONDAY TO FRIDAY SCHEDULE REQUIREMENTS & PINCHPOINTS

Lighasts Villeg	o North Dood	to Livernool	Liverneel Stre	et Station Rue	Station to		
Highgate Villag		lo Liverpool		et Station, Bus	Station to		
Street Station,	Bus Station		Highgate Village				
First departure	no later than 0	)510.	First departur	e no later than	0550.		
0505 - 0540	Every 15 minu	utes	0545 - 0615	Every 15 minu	utes		
0541 - 0605	Every 12 minu	utes	0616 - 0640	Every 12 minu	utes		
0606 - 0635	Every 10 minu	utes	0641 - 0700	Every 10 minu	utes		
0636 - 1830	Every 7-8 mi	nutes	0701 - 1930	Every 7-8 minutes			
	(8 buses per h	nour)		(8 buses per h	nour)		
1831 - 2030	Every 10 minu	utes	1931 - 2100	Every 10 minutes			
2031 - 2345	Every 12 minu	utes	2101 - 0025	Every 12 minu	utes		
Last departure	no earlier than	2340.	Last departur	e no earlier tha	an 0020.		
Pinchpoints							
Islington,	0730 - 0830	8 minutes	Camden	0730 - 0830	8 minutes		
Angel	1530 - 1630	8 minutes	Town	1530 - 1630	8 minutes		
			Station				

# 2.2) SATURDAY AND GOOD FRIDAY SCHEDULE REQUIREMENTS & PINCHPOINTS

Highgate Villag	e, North Road t	o Liverpool	Liverpool Stre	et Station, Bus	Station to		
Street Station,	Bus Station	-	Highgate Village				
First departure	no later than 0	510.	First departur	e no later than	0550.		
0505 - 0805	Every 15 minu	ites	0545 - 0900	Every 15 minu	utes		
0806 - 0905	Every 10 minu	ites	0901 - 1000	Every 10 minu	ites		
0906 - 1700	Every 7-8 mi	nutes	1001 - 1730	Every 7-8 minutes			
	(8 buses per h	nour)		(8 buses per hour)			
1701 - 1800	Every 10 minu	ites	1731 - 1830	Every 10 minutes			
1801 - 2345	Every 12 minu	ites	1831 - 0025	Every 12 minutes			
Last departure	no earlier than	2340.	Last departur	e no earlier tha	ın 0020.		
Pinchpoints							
Islington,	0830 - 0930	10 minutes	Camden	0930 - 1030	10 minutes		
Angel	0931 - 1100	8 minutes	Town Station	1031 - 1130	8 minutes		

## 2) SCHEDULE REQUIREMENTS & PINCHPOINTS - continued

## 2.3) SUNDAY AND PUBLIC HOLIDAY SCHEDULE REQUIREMENTS & PINCHPOINTS

Highgate Villag	e, North Road	to Liverpool	Liverpool Stre	et Station, Bus	Station to		
Street Station,	Bus Station	-	Highgate Village				
First departure	no later than 0	)510.	First departur	e no later than	0550.		
0505 - 0835	Every 15 minu	ites	0545 - 0910	Every 15 minutes			
0836 - 2345	Every 12 minu	ites	0911 - 0025	Every 12 minutes			
Last departure	no earlier than	2340.	Last departure no earlier than 0020.				
Pinchpoints							
Islington,	1030 - 1200	12 minutes	Camden	1030 - 1200	12 minutes		
Angel			Town				
			Station				

### 2.4) BOXING DAY SCHEDULE REQUIREMENTS & PINCHPOINTS

Highgate Villag Street Station,		to Liverpool	Liverpool Street Station, Bus Station to Highgate Village				
First departure	no later than C	)755.	First departur	e no later than	0820.		
0750 - 0835	Every 15 minu	ites	0815 - 0910	Every 15 minu	ıtes		
0836 - 2345	Every 12 minu	ites	0911 - 0025	Every 12 minutes			
Last departure	no earlier than	2340.	Last departure no earlier than 0020.				
Pinchpoints							
Islington,	1030 - 1200	12 minutes	Camden	1030 - 1200	12 minutes		
Angel							
			Station				

### 2.5) SUNDAY NIGHTS/MONDAY MORNINGS TO THURSDAY NIGHTS/FRIDAY MORNINGS

Highgate Village, North Road to Liverpool	Liverpool Street Station, Bus Station to					
Street Station, Bus Station	Highgate Village					
First departure no later than 2355.	First departure no later than 0035.					
2350 - 0500 Every 20 minutes	0030 - 0540 Every 20 minutes					
Last departure no earlier than 0455.	Last departure no earlier than 0535.					

Tenderers must identify the cost of the Nightly element of this service separately.

# 2.6) FRIDAY NIGHTS/SATURDAYS MORNINGS TO SATURDAYS NIGHTS/SUNDAYS MORNINGS

Highgate Village, North Road to Liverpool	Liverpool Street Station, Bus Station to						
Street Station, Bus Station	Highgate Village						
First departure no later than 2355.	First departure no later than 0035.						
2350 - 0500 Every 10 minutes	0030 - 0540 Every 10 minutes						
Last departure no earlier than 0455.	Last departure no earlier than 0535.						

Tenderers must identify the cost of the Nightly element of this service separately.

## 3) QSI POINTS & MILEAGE

It is intended Route No. 214 will have 96 surveys per quarter at the following locations:

QSI POINTS	
Towards Highgate Village	Towards Liverpool Street Station,
	Bus Station
Liverpool Street \$	Parliament Hill Fields
Kings Cross	Camden Town
Camden Town	Islington Angel
MILEAGE: See Attached iBus Sheet	S

\$ This location is recorded simultaneously in both directions - counted as two surveys.

## 4) OPERATIONAL CONSIDERATIONS

- 4.1) Route No. 214 should interwork with Route No. N214 between Highgate Village, North Road and Liverpool Street Station, Bus Station to form a seamless 24 hour service.
- 4.2) When compiling schedules Tenderers are asked to consider passengers making connections to other services at the following locations: Kentish Town Station, Camden Town Station, St Pancras International Station, Kings Cross Station, Angel Station, Old Street Station and Liverpool Street Station, Bus Station.
- 4.3) Route Nos. 214 & N214 can suffer unpredictable traffic delays in the Kentish Town and Camden Town (particularly on Sundays due to Camden Market).
- 4.4) Buses are restricted to 10.1 metres in length due to highway constraints at the roundabout of North Hill/Castle Yard at Highgate Village, North Road
- 4.5) Bidders should note that if double deck vehicles are operated on the route issues with overhanging trees at Highgate West Hill would need to be resolved.
- 4.6) Crossrail will connect the City, Canary Wharf, the West End and Heathrow Airport to commuter areas east and west of the capital. Major construction of the railway began in 2010, with services expected to commence in 2018. The construction impacts of Crossrail could affect Route Nos. 214 & N214 and it is anticipated that some passenger demand for Route Nos. 214 & N214 would shift to this line when it opens. Route Nos. 214 & N214 will be reviewed closer to the opening date.

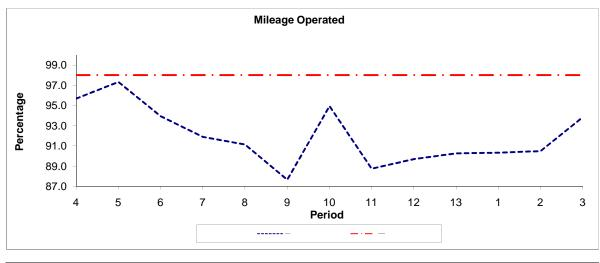
4.7) The 2012 Olympic Games open on Friday 27<sup>th</sup> July and close on Sunday 12<sup>th</sup> August. The 2012 Paralympic Games start on Wednesday 29<sup>th</sup> August and close on Sunday 9<sup>th</sup> September. The Games will result in additional passenger demand across the network, requiring additional capacity on some routes. There will also be a number of road closures in the event areas resulting in route diversions. Operators should be aware there will be implications to them during this time.

## 5) CURRENT PERFORMANCE, ROUTE RECORD & IBUS MILEAGE

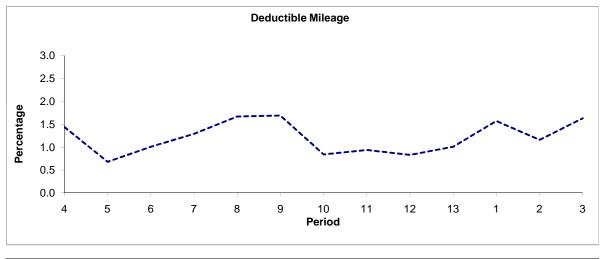
- 5.1) CURRENT PERFORMANCE As per current print out.
- 5.2) ROUTE RECORD As per Busnet Printout.
- 5.3) IBUS MILEAGE As per current print out.

#### **PART B - PERFORMANCE STATISTICS**

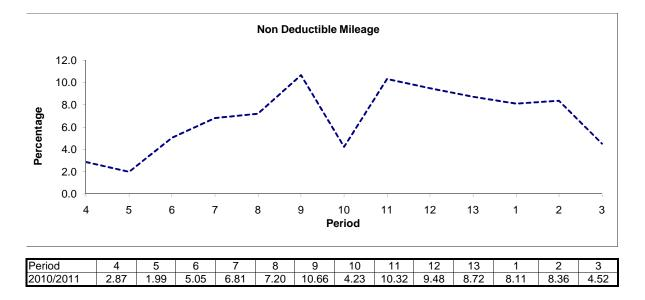
Route 214



Period	4	5	6	7	8	9	10	11	12	13	1	2	3
2010/2011	95.69	97.33	93.94	91.90	91.13	87.65	94.93	88.74	89.69	90.27	90.32	90.48	93.85
Min Standard	98.00	98.00	98.00	98.00	98.00	98.00	98.00	98.00	98.00	98.00	98.00	98.00	98.00

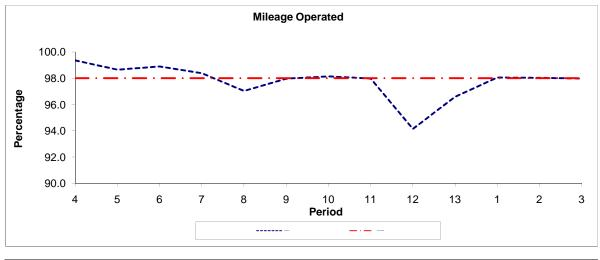


Period	4	5	6	7	8	9	10	11	12	13	1	2	3
2010/2011	1.44	0.68	1.01	1.29	1.67	1.69	0.84	0.94	0.83	1.01	1.57	1.16	1.63

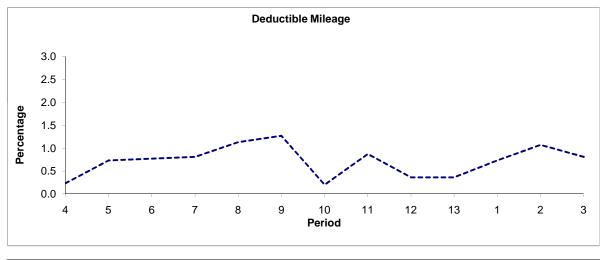


#### PART B - PERFORMANCE STATISTICS

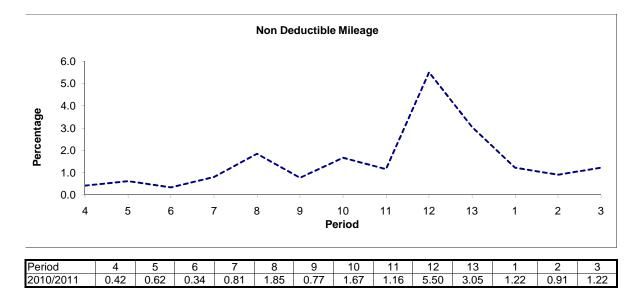
Route N214

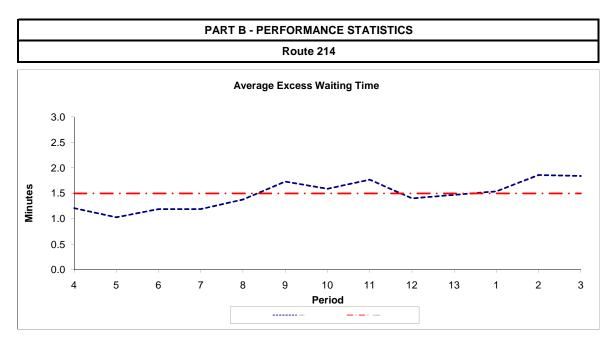


Period	4	5	6	7	8	9	10	11	12	13	1	2	3
2010/2011	99.35	98.65	98.89	98.38	97.02	97.96	98.13	97.97	94.14	96.59	98.05	98.02	97.97
Min Standard	98.00	98.00	98.00	98.00	98.00	98.00	98.00	98.00	98.00	98.00	98.00	98.00	98.00

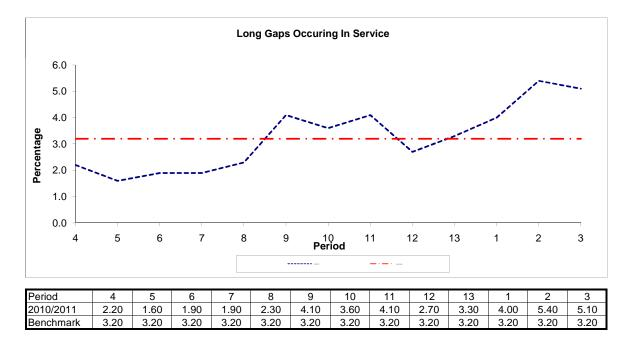


Period	4	5	6	7	8	9	10	11	12	13	1	2	3
2010/2011	0.23	0.73	0.77	0.81	1.13	1.27	0.20	0.87	0.36	0.36	0.73	1.07	0.81

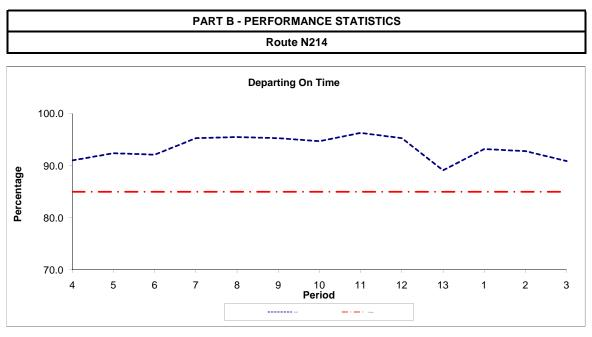




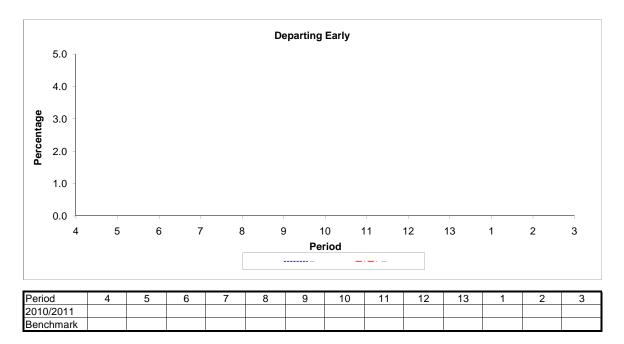
Period	4	5	6	7	8	9	10	11	12	13	1	2	3
2010/2011	1.21	1.03	1.19	1.19	1.38	1.73	1.59	1.77	1.40	1.47	1.54	1.86	1.84
Min Standard	1.50	1.50	1.50	1.50	1.50	1.50	1.50	1.50	1.50	1.50	1.50	1.50	1.50



Note : Reliability is based on 12 weeks rolling data



Period	4	5	6	7	8	9	10	11	12	13	1	2	3
2010/2011	91.00	92.40	92.10	95.30	95.50	95.30	94.70	96.30	95.30	89.10	93.20	92.80	90.90
Min Standard	85.00	85.00	85.00	85.00	85.00	85.00	85.00	85.00	85.00	85.00	85.00	85.00	85.00



Note : Reliability is based on 12 weeks rolling data

## LONDON BUSES - ROUTE DESCRIPTION

# ROUTE 214: Highgate Village, North Road - Liverpool Street Station (24 hour service)

Date of Structural Change: 18 August 2012.Date of Service Change: 18 August 2012.Reason for Issue: New Tender.

## STREETS TRAVERSED

**Towards Liverpool Street Station:** North Road, Highgate High Street, Highgate West Hill, Roundabout At Junction With Swains Lane, Highgate Road, Kentish Town Road, Camden Street, Camden Road, Bayham Street, Crowndale Road, Pancras Road, Midland Road, Euston Road, Pentonville Road, City Road, Old Street Roundabout, City Road, Finsbury Square (West Side), Finsbury Pavement, South Place, Eldon Street, Blomfield Street, London Wall, Old Broad Street, Sun Street Passage.

Towards Highgate Village, North Road: Sun Street Passage, Old Broad Street, London Wall, Moorgate, Finsbury Pavement, Finsbury Square (West Side), City Road, Old Street Roundabout, City Road, City Road Bus Lane Slip Road, City Road, Pentonville Road, King's Cross Bridge, Gray's Inn Road, Euston Road, Pancras Road, Goods Way, Pancras Road, Crowndale Road, Camden High Street, Kentish Town Road, Highgate Road, Highgate West Hill, Highgate High Street, North Road.

## STANDING AND TURNING POINTS

## HIGHGATE VILLAGE, NORTH ROAD

Public stand for 2 buses on east side of North Road commencing 48.4 metres north of lamp standard No. NT13B and extending 19.1 metres north. Buses proceed from North Road direct to stand, departing to North Road. Set down in North Road, at Stop L and pick up in North Road, at Stop B.

At any time.
No more than 2 buses on Route 214 should be
scheduled to stand at any one time.
No meal relief vehicles to stand at any time.
No ferry vehicles to park on stand at any time.
Highgate Village.

## PARLIAMENT HILL FIELDS, WEST SIDE (from LIVERPOOL STREET STATION)

Public stand for three buses on west side of Highgate Road, between the junctions with Swains Lane and St Albans Road.

Buses proceed from Highgate Road direct to stand, departing via Highgate Road and Roundabout At Junction With Swains Lane to Highgate Road. Set down in Highgate Road, at Stop GH and pick up in Highgate Road, at Stop GK.

AVAILABILITY: MEAL RELIEFS: FERRY VEHICLES: DISPLAY:

At any time. OPERATING RESTRICTIONS: Unscheduled curtailments only. No meal relief vehicles to stand at any time. No ferry vehicles to park on stand at any time. Parliament Hill Fields.

## KENTISH TOWN STATION (from LIVERPOOL STREET STATION)

Buses proceed from Kentish Town Road via Fortess Road, Fortess Walk and Highgate Road departing to Kentish Town Road. Set down in Kentish Town Road, at Stop KF and pick up in Kentish Town Road, at Stop KB.

AVAILABILITY:	At any time.
OPERATING RESTRICTIONS:	Turning Point Only - Buses must not stand
DISPLAY:	Kentish Town.

## CAMDEN TOWN, CAMDEN GARDENS (from LIVERPOOL STREET STATION)

Public stand for three buses on north side of Camden Gardens, commencing 3 metres west of Camden Street and extending 31 metres west to a point 3 metres east of Kentish Town Road.

Buses proceed from Kentish Town Road via Camden Gardens to stand, departing via Camden Gardens and Camden Street to Camden Road. Set down in Kentish Town Road, at Stop L and pick up in Camden Road, at Stop R.

AVAILABILITY: OPERATING RESTRICTIONS: Unscheduled curtailments only. MEAL RELIEFS: FERRY VEHICLES: DISPLAY:

At any time. No meal relief vehicles to stand at any time. No ferry vehicles to park on stand at any time. Camden Town.

## CAMDEN TOWN, BAYHAM STREET (from Highgate Village, North Road)

Public stand on east side of Bayham Street, commencing opposite the party wall of "The Laurel Tree"/AFCO 95-111 and extending 26 metres south.

Buses proceed from Bayham Street direct to stand, departing via Bayham Street and Pratt Street to Camden High Street. Set down in Bayham Street, at Stop T and pick up in Camden High Street, at Stop Y.

AVAILABILITY:At any time.OPERATING RESTRICTIONS:Unscheduled curtailments only.MEAL RELIEFS:No meal relief vehicles to stand at any time.FERRY VEHICLES:No ferry vehicles to park on stand at any time.DISPLAY:Camden Town.

## KINGS CROSS, YORK WAY (from LIVERPOOL STREET STATION)

Public stand for 10 buses on west side of York Way commencing opposite and 31 metres south of Wharfdale Road extending 112 metres south.

Buses proceed from Pentonville Road via King's Cross Bridge, Gray's Inn Road and York Way to stand, departing via York Way and Goods Way to Midland Road. Set down in Pentonville Road, at Stop X and pick up in Midland Road, at Stop S.

AVAILABILITY:	At any time.
OPERATING RESTRICTIONS:	Unscheduled curtailments only.
MEAL RELIEFS:	No meal relief vehicles to stand at any time.
FERRY VEHICLES:	No ferry vehicles to park on stand at any time.
DISPLAY:	King's Cross.

## KINGS CROSS, SWINTON STREET (from Highgate Village, North Road)

Public stand for two buses on the north side of Swinton Street commencing outside the Audiology Centre and extending 25 metres east.

Buses proceed from Euston Road via Pentonville Road, King's Cross Road and Swinton Street to stand, departing via Swinton Street, Gray's Inn Road and Euston Road to Pancras Road. Set down in Euston Road, at Stop E and pick up in Pancras Road, at Stop T.

AVAILABILITY:	At any time.
OPERATING RESTRICTIONS:	Unscheduled curtailments only.
MEAL RELIEFS:	No meal relief vehicles to stand at any time.
FERRY VEHICLES:	No ferry vehicles to park on stand at any time.
DISPLAY:	King's Cross.

## ISLINGTON, ANGEL (GOSWELL ROAD) (from Highgate Village, North Road)

Public stand on north west side of Goswell Road in two portions:

1 - for three buses, commencing opposite the part wall of no.332 and extending 30 metres north west.

2 - for two buses, commencing opposite no.356 and extending 21 metres north west. Buses proceed from City Road via Wakley Street and Goswell Road to stand, departing via Goswell Road to City Road Bus Lane Slip Road. Set down in City Road, at Stop H and pick up in City Road Bus Lane Slip Road, at Stop J.

AVAILABILITY:	At any time.
OPERATING RESTRICTIONS:	Unscheduled curtailments only.
MEAL RELIEFS:	No meal relief vehicles to stand at any time.
FERRY VEHICLES:	No ferry vehicles to park on stand at any time.
DISPLAY:	Islington Angel.

## OLD STREET STATION (from Highgate Village, North Road)

Buses proceed from departing to . Set down {Not Specified} and pick up {Not Specified}.

AVAILABILITY:	At any time.
OPERATING RESTRICTIONS:	Turning Point Only - Buses must not stand
DISPLAY:	Old Street Station.

## MOORGATE, FINSBURY SQUARE, EAST SIDE (from Highgate Village, North Road)

Public stand for three buses on east side of Finsbury Square, commencing 75 metres south of Christopher Street and extending 30 metres north. Buses must not obstruct the entrance to Finsbury Square House.

Buses proceed from City Road via Finsbury Square (North Side) to stand, departing via Finsbury Square (North Side), Finsbury Square (East Side) and Finsbury Square (South Side) to Finsbury Square (West Side). Set down in City Road, at Stop E and pick up in Finsbury Square (west Side), at Stop C.

AVAILABILITY:	At any time.
OPERATING RESTRICTIONS:	Unscheduled curtailments only.
MEAL RELIEFS:	No meal relief vehicles to stand at any time.
FERRY VEHICLES:	No ferry vehicles to park on stand at any time.
DISPLAY:	Moorgate, Finsbury Square.

## LIVERPOOL STREET BUS STATION

Private stand in Liverpool Street Bus Station in Sun Street Passage. Six buses can stand in the enclosed section and five in Sun Street Passage. Routes are allocated to specific stands.

Buses proceed from Sun Street Passage via Liverpool Street Bus Station to stand, departing via Liverpool Street Bus Station to Sun Street Passage. Set down in Sun Street Passage, at Setdown Point and pick up in Sun Street Passage, at Stop C.

AVAILABILITY: OPERATING RESTRICTIONS: MEAL RELIEFS: FERRY VEHICLES:

At any time. Unscheduled curtailments only No meal relief vehicles to stand at any time. No ferry vehicles to park on stand at any time.

## Transport for London - Live Mileage List

Route Service change Date Version Detail 214 27606 16 April 2011

**Reason for Issue** 

		OUT DIRECTION		
Timing Point		<b>a</b>		
Code	Stop Number	Stop Name	Metres	Miles
HVILNR	BP653	lighgate School / Hampstead Lan		
	BP685	St Michael's Church	340	0.21
	BP3186	Holly Lodge Gardens	339	0.21
	BP644	Oakeshott Avenue	237	0.15
PARLHF	11407	Parliament Hill Fields	468	0.29
	11405	William Ellis School	187	0.12
	11401	Dartmouth Park Road	283	0.18
	11399	Lady Somerset Road	266	0.17
	11396	Kentish Town Fire Station	242	0.15
	11394	Fortess Road	204	0.13
KENTSN	1078	Kentish Town Station	223	0.14
	11392	Kentish Town Post Office	223	0.14
	669	ish Town Road / St. Andrew's Ch	260	0.16
	2675	Royal College Street	193	0.12
	33096	Camden Gardens	272	0.17
CDTNSN	3517	Camden Street	226	0.14
	33288	Camden Town Station	241	0.15
	36859	Pratt Street	220	0.14
	36647	Plender Street	165	0.10
	11373	Royal College Street	366	0.23
	11371	St Pancras Hospital	121	0.08
PANCOC	11366	Chenies Place	124	0.08
	BP5050	St Pancras International Station	436	0.27
KGSXER	R0058	King's Cross Station	557	0.35
	185	King's Cross Road	311	0.19
	8363	Penton Rise	204	0.13
	1073	Penton Street	273	0.17
	360	Angel Station	284	0.18
ISLNCR	363	Angel Islington / City Road	213	0.13
	8369	Central Street	411	0.26
	8371	Windsor Terrace	441	0.27
	8375	Moorfields Eye Hospital	188	0.12
	33263	Old Street Station	210	0.13
	187	City Road / Leonard Street	378	0.23
	2460	Epworth Street	175	0.11
FINSSQ	2462	Finsbury Square	284	0.18
	BP969	Eldon St. / Liverpool St. Station	314	0.20
LVSTSN	OC509	Liverpool Street Station	240	0.15
тот		AGE - OUT DIRECTION	10119	6.29
1017			metres	miles

## Change of stop

		BACK DIRECTION		
Timing Point	Cton Number	Citor Nomo	Matura	Miles
Code	Stop Number	Stop Name	Metres	willes
LVSTSN	R0815	Liverpool Street Station	101	0.10
	BP1133	Liverpool Street	161	0.10
FINICCO	1160	Moorgate Station	534	0.33
FINSSQ	20726 29071	Finsbury Square Old Street Station	270 330	0.17 0.21
	188	Old Street Scation	330 310	0.21
		Moorfields Eye Hospital	250	0.19
	29930 8372	, ,	250	0.16
		Windsor Terrace		0121
	8368	Central Street	456	0.28
ISLNCR	BP1079	Angel Islington	445	0.28
	361	Pentonville Road / Baron Street	186	0.12
	1074	Penton Street / Chapel Market	188	0.12
	BP134	Penton Rise	332	0.21
	34940	King's Cross / Caledonian Road	377	0.23
KGSXPR	181	St Pancras Int'L & King's X Stns	385	0.24
PANCOC	11363	Chenies Place	688	0.43
	11367	St Pancras Old Church	105	0.07
	29444	Royal College Street	263	0.16
	4805	Mornington Crescent Station	219	0.14
	BP765	Camden High Street	331	0.21
	34182	Camden Town Station	234	0.15
CDTNSN	20407	Camden Town / Kentish Town Road	231	0.14
	2674	Hawley Road	244	0.15
	668	Prince Of Wales Road	443	0.28
	11391	Kentish Town Post Office	306	0.19
KENTSN	1077	Kentish Town Station	301	0.19
	11393	Kentish Town Fire Station	209	0.13
	11395	Lady Somerset Road	143	0.09
	11400	Gordon House Road	298	0.19
	20592	Glenhurst Avenue / Lissenden Gardens	181	0.11
	11404	William Ellis School	172	0.11
PARLHF	11406	Parliament Hill Fields	288	0.18
	BP643	Oakeshott Avenue	474	0.29
	BP2490	Merton Lane	326	0.20
	BP4325	Pond Square	429	0.27
HVILNR	33141	Highgate School	186	0.12
			10513	6.53
т	OTAL ROUTE MI	LEAGE - BACK DIRECTION	metres	miles