## 7. Service Specification

## Route: 56

## **Contract Reference: QC46902**

This Service Specification forms section 7 of the ITT and should be read in conjunction with the ITT document, Version 1 dated 29 September 2011.

You are formally invited to tender for the provision of the bus service detailed below and in accordance with this Service Specification. Tenderers must ensure that a Compliant Tender is submitted and this will only be considered for evaluation if all parts of the Tender documents, as set out in section 11, have been received by the Corporation by the Date of Tender. The Tender must be fully completed in the required format, in accordance with the Instructions to Tenderers. A Compliant Tender must comply fully with the requirements of the Framework Agreement; adhere to the requirements of the Service Specification; and reflect the price of operating the Services with new vehicles.

Terminus Points	Whipps Cross Roundabout and St. Bartholomew's
	Hospital
Contract Basis	Incentivised
Commencement Date	28 <sup>th</sup> February 2015
Vehicle Type	87 capacity, dual door, double deck buses
Current Maximum Approved	10.1 metres long and 2.5 metres wide
Dimensions	
New Vehicles Mandatory	Yes
Hybrid Price Required	Yes
Sponsored Route	No
Advertising Rights	Operator
Minimum Performance Standard	Average Excess Wait Time
	- No more than 1.30 minutes
Extension Threshold	Average Excess Wait Time Threshold
	- 1.15 minutes
Minimum Operated Mileage	No less than 98.00%
Standard	

The Date of Tender for this ITT is: No later than 12 Noon on Monday 7<sup>th</sup> April 2014

Tenderers should refer to section 3 of Part A for the Service Specification Explanatory Notes and Appendix B of section 5 for the Example Service Specification of the ITT document.

## **SERVICE SPECIFICATION**

- 1) SERVICE SPEC ROUTE SPECIFICATION INFORMATION
- 2) NOTES
- 3) SCHEDULE REQUIREMENTS & PINCHPOINTS
- 4) OPERATIONAL CONSIDERATIONS
- 5) ROUTE RECORD, CURRENT PERFORMANCE, QSI BY TIME OF DAY, IBUS MILEAGE & QSI POINTS

### 2) NOTES

#### Proposed Changes:

At this time, no changes are proposed to the existing service for introduction prior to the commencement of the new Route Agreement for Route No. 56.

Tenderers should note that there are no changes proposed as part of this Service Specification for Route No. 56.

Operators should provide the following prices:

- 1. Annual diesel price based on minimum 5 year contract.
- 2. Annual hybrid price based on minimum 5 year contract.
- 3. Annual hybrid price with upfront payment of capital difference between diesel and hybrid for 5 year contract.

All tender prices should be based on the gross fuel cost exclusive of BSOG payments which will not be claimable from DfT after 1<sup>st</sup> October 2013.

It is anticipated that Cashless Boarding will be extended throughout London at some stage during the lifetime of this contract. Tenderers are required to identify and submit the level of saving that could be achieved if the scheme is introduced.

## 3) SCHEDULE REQUIREMENTS & PINCHPOINTS

3.1) MONDAY TO FRIDAY SCHEDULE REQUIREMENTS & PINCHPOINTS										
Whipps Cross	s Roundabout to	o St.	St. Bartholomew's Hospital to Whipps							
Bartholomew's Hospital			Cross Rounda	Cross Roundabout						
First departur	e no later than	0405.	First departur	e no later than	0450.					
0400 - 0505	Every 20 min	utes	0445 - 0550	Every 20 minutes						
0506 - 0535	Every 15 min	utes	0551 - 0620	Every 15 min	utes					
0536 - 0555	Every 10 min	utes	0621 - 0640	Every 10 min	utes					
0556 - 0615	Every 8 min	utes	0641 - 0655	Every 8 min	utes					
0616 - 1830	Every 6-7 minutes		0656 - 1930	Every 6-7 minutes						
	(9 buses per hour)			(9 buses per hour)						
1831 - 1900	Every 7 minutes		1931 - 2000	Every 7 minutes						
1901 - 2400	Every 8 minutes		2001 - 0035	Every 8 min	utes					
First departure no earlier than 2355.		First departur	e no earlier tha	an 0030.						
Pinchpoints										
Islington,	0740 - 0910	7 minutes	Leyton, Lea	0735 - 0905	7 minutes					
Angel, High	1510 - 1640	7 minutes	Bridge	1505 - 1635	7 minutes					
Street			Road/							
			Markhouse							
			Road							

#### 3.1) MONDAY TO FRIDAY SCHEDULE REQUIREMENTS & PINCHPOINTS

# 3.2) SATURDAY AND GOOD FRIDAY SCHEDULE REQUIREMENTS & PINCHPOINTS

Whipps Cross	Roundabout to	o St.	St. Bartholomew's Hospital to Whipps				
Bartholomew'	s Hospital		Cross Roundabout				
First departur	e no later than	0405.	First departur	e no later than	0450.		
0400 - 0545	Every 20 min	utes	0445 - 0630	Every 20 minutes			
0546 - 0615	Every 15 min	utes	0631 - 0700	Every 15 min	utes		
0616 - 0650	Every 12 min	utes	0701 - 0735	Every 12 min	utes		
0651 - 0800	Every 10 min	utes	0736 - 0835	Every 10 min	utes		
0801 - 0825	Every 8 min	utes	0836 - 0900	Every 8 minutes			
0826 - 1830	Every 6-7 minutes		0901 - 1930	Every 6-7 minutes			
	(9 buses per hour)			(9 buses per hour)			
1831 - 1900	Every 7 min	utes	1931 - 2000	Every 7 minutes			
1901 - 2400	Every 8 min	utes	2001 - 0035	Every 8 min	utes		
First departure no earlier than 2355.		First departur	e no earlier tha	an 0030.			
Pinchpoints							
Islington,	0840 - 1010	7 minutes	Leyton, Lea	0835 - 1005	7 minutes		
Angel, High			Bridge				
Street			Road/				
			Markhouse				
			Road				

#### 3) SCHEDULE REQUIREMENTS & PINCHPOINTS - continued

## 3.3) SUNDAY AND PUBLIC HOLIDAY SCHEDULE REQUIREMENTS & PINCHPOINTS

Whipps Cross	Roundabout to	o St.	St. Bartholomew's Hospital to Whipps				
Bartholomew'	s Hospital		Cross Roundabout				
First departur	e no later than	0405.	First departur	First departure no later than 0450.			
0400 - 0605	Every 20 min	utes	0445 - 0650	Every 20 minutes			
0606 - 0650	Every 15 min	utes	0651 - 0735	Every 15 min	utes		
0651 - 0800	Every 12 min	utes	0736 - 0810	Every 12 minutes			
0801 - 0900	Every 10 min	utes	0811 - 0900	Every 10 minutes			
0901 - 2400	Every 8 min	utes	0901 - 0035	Every 8 minutes			
First departure no earlier than 2355.		First departure no earlier than 0030.					
Pinchpoints							
Islington, Angel, High Street	0840 - 1010	8 minutes	Leyton, Lea Bridge Road/ Markhouse Road	0835 - 1005	8 minutes		

#### 4) OPERATIONAL CONSIDERATIONS

- 4.1) Route No. 56 should be separated from Route No. 4 between Islington Angel, High Street and Barbican Station during all periods, where possible
- 4.2) Route No. 56 can suffer from unpredictable traffic delays in the Angel and Barbican areas.

#### 5) ROUTE RECORD, CURRENT PERFORMANCE, QSI BY TIME OF DAY, IBUS MILEAGE & QSI POINTS

- 5.1) ROUTE RECORD As per Busnet print out.
- 5.2) CURRENT PERFORMANCE As per current print out.
- 5.3) QSI BY TIME OF DAY As per current print out.
- 5.4) IBUS MILEAGE & QSI POINTS As per current print out.

## LONDON BUSES - ROUTE DESCRIPTION

### **ROUTE 56: Whipps Cross Roundabout - St Bartholomew'S Hospital**

Date of Structural Change: 28 February 2015.Date of Service Change: 28 February 2015.Reason for Issue: New Tender.

### STREETS TRAVERSED

**Towards St Bartholomew's Hospital:** Whipps Cross Road, Whipps Cross Roundabout, Whipps Cross, Lea Bridge Road, Lower Clapton Road, Downs Road, Cricketfield Road, Pembury Road, Dalston Lane, Balls Pond Road, Essex Road, Islington Green, Upper Street, Islington High Street, City Road, Wakley Street, Goswell Road, Aldersgate Street, Museum Of London Roundabout, St Martin's Le Grand, Newgate Street, Old Bailey, Giltspur Street, West Smithfield.

Towards Whipps Cross Roundabout: West Smithfield, Giltspur Street, Newgate Street, King Edward Street, Little Britain, Montague Street, Museum Of London Roundabout, Aldersgate Street, Goswell Road, City Road Bus Lane Slip Road, City Road, Islington High Street, Upper Street, Islington Green, Essex Road, Balls Pond Road, Dalston Lane, Pembury Road, Cricketfield Road, Downs Road, Lower Clapton Road, Lea Bridge Road, Whipps Cross, Whipps Cross Roundabout, Whipps Cross Road.

## AUTHORISED STANDS, CURTAILMENT POINTS, & BLIND DESCRIPTIONS

Please note that only stands, curtailment points, & blind descriptions as detailed in this contractual document may be used.

#### WHIPPS CROSS ROUNDABOUT

Public stand for four buses in layby on south west side of roundabout. Buses proceed from Whipps Cross Road direct to stand, departing to Whipps Cross Road. Set down in Whipps Cross Road, at Stop D (33943 - Whipps Cross Roundabout, Last Stop on LOR: 33943 - Whipps Cross Roundabout) and pick up in Whipps Cross Road, at Stop D (33943 - Whipps Cross Roundabout, First Stop on LOR: 33943 - Whipps Cross Roundabout).

AVAILABILITY:	At any time.
OPERATING RESTRICTIONS:	No more than 2 vehicles on Route No. 56 should be
	scheduled to stand at any time
MEAL RELIEFS:	No meal relief vehicles to stand at any time.
FERRY VEHICLES:	No ferry vehicles to park on stand at any time.
BLIND DISPLAY:	Whipps Cross.
OTHER INFORMATION:	London Buses automated toilet facilities available 24
	hours a day.

#### LEYTON, BAKERS ARMS (from ST BARTHOLOMEW'S HOSPITAL)

Buses proceed from Lea Bridge Road via Bromley Road, Capworth Street and High Road Leyton departing to Lea Bridge Road. Set down in Lea Bridge Road, at Stop EC (20932 -High Road Leyton / Bakers Arms, Last Stop on LOR: 20932 - High Road Leyton / Bakers Arms) and pick up in Lea Bridge Road, at Stop WH (4759 - High Road Leyton / Bakers Arms, First Stop on LOR: 4759 - High Road Leyton / Bakers Arms).

AVAILABILITY:	At any time.
OPERATING RESTRICTIONS:	Turning Point Only - Buses must not stand
BLIND DISPLAY:	Leyton, Bakers Arms.

### CLAPTON POND, LOWER CLAPTON ROAD (from ST BARTHOLOMEW'S HOSPITAL)

Public stand for one bus on west side of Lower Clapton Road, commencing 20 metres south of the roundabout at Kenninghall Road and extending 10 metres south. Buses proceed from Lower Clapton Road direct to stand, departing via Lower Clapton Road and Lower Clapton Road (northbound) to Lower Clapton Road. Set down in Lower Clapton Road, at Stop L (192 - Lea Bridge Roundabout, Last Stop on LOR: 192 - Lea Bridge Roundabout) and pick up in Lower Clapton Road, at Stop E (1011 - Clapton Pond, First Stop on LOR: 1011 - Clapton Pond).

AVAILABILITY:	Available from 19:00 until 07:00 only. Buses on Route
	56 must not use this stand outside these times.
OPERATING RESTRICTIONS:	Unscheduled curtailments only.
MEAL RELIEFS:	No meal relief vehicles to stand at any time.
FERRY VEHICLES:	No ferry vehicles to park on stand at any time.
BLIND DISPLAY:	Clapton Pond.
OTHER INFORMATION:	To be used before 0700 and after 1900 Mondays to
	Saturdays and at any time on Sundays.

## CLAPTON POND, EAST SIDE (from ST BARTHOLOMEW'S HOSPITAL)

Public stand in 2 portions on north and east sides of Clapton Pond.

1. For 4 buses on the west side of Lower Clapton Road (eastern arm) commencing at a point 10 metres south of Newick Road and extending 48 metres south.

2. For 1 bus on the south side of Newick Road, between the two arms of Lower Clapton Road, commencing at a point 12 metres east of Lower Clapton Road and extending 19 metres east.

Buses proceed from Lower Clapton Road direct to stand, departing via Lower Clapton Road and Downs Road to Cricketfield Road. Set down in Lower Clapton Road, at Stop L (192 - Lea Bridge Roundabout, Last Stop on LOR: 192 - Lea Bridge Roundabout) and pick up in Cricketfield Road, at Stop J (17900 - Cricketfield Road, First Stop on LOR: 17900 -Cricketfield Road).

AVAILABILITY:	Available from 05:00 until 19:00 only. Buses on Route 56 must not use this stand outside these times.
OPERATING RESTRICTIONS:	Unscheduled curtailments only.
MEAL RELIEFS:	No meal relief vehicles to stand at any time.
FERRY VEHICLES:	No ferry vehicles to park on stand at any time.
BLIND DISPLAY:	Clapton Pond.

#### MILDMAY PARK

Public stand for three buses on south side of Dove Road, commencing at a point 52.4 metres east of Essex Road and extending 38.8 metres east.

#### From St Bartholomew's Hospital.

Buses proceed from Balls Pond Road via Southgate Road and Dove Road to stand, departing via Dove Road to Essex Road. Set down in Balls Pond Road, at Stop CC (2638 - Mildmay Park / Southgate Road, Last Stop on LOR: 2638 - Mildmay Park / Southgate Road) and pick up in Essex Road, at Stop CG (2636 - Essex Road / Marquess Road, First Stop on LOR: 2636 - Essex Road / Marquess Road).

#### From Whipps Cross Roundabout.

Buses proceed from Balls Pond Road via Southgate Road and Dove Road to stand, departing via Dove Road and Essex Road to Balls Pond Road. Set down in Balls Pond Road, BH (913 - Southgate Road, Last Stop on LOR: 913 - Southgate Road) and pick up in Balls Pond Road, at Stop CC (2638 - Mildmay Park / Southgate Road, First Stop on LOR: 2638 - Mildmay Park / Southgate Road).

AVAILABILITY:	At any time.
OPERATING RESTRICTIONS:	Unscheduled curtailments only.
MEAL RELIEFS:	No meal relief vehicles to stand at any time.
FERRY VEHICLES:	No ferry vehicles to park on stand at any time.
BLIND DISPLAY:	Mildmay Park.

#### ISLINGTON GREEN, ESSEX ROAD (from ST BARTHOLOMEW'S HOSPITAL)

Public stand north west of Essex Road commencing 50m north of junction with Upper Street.

Buses proceed from Upper Street via Islington Green to stand, departing via Islington Green, Essex Road and Cross Street to Upper Street. Set down in Upper Street, at stop X (4716 - Angel Station <>, Last Stop on LOR: 4716 - Angel Station <>) and pick up in Upper Street, at stop G (36601 - Angel Station <>, First Stop on LOR: 36601 - Angel Station <>).

AVAILABILITY: OPERATING RESTRICTIONS: MEAL RELIEFS: FERRY VEHICLES: BLIND DISPLAY:

At any time. Unscheduled curtailments only No meal relief vehicles to stand at any time. No ferry vehicles to park on stand at any time. Islington Green.

#### ISLINGTON, ANGEL (GOSWELL ROAD) (from Whipps Cross Roundabout)

Public stand on north west side of Goswell Road in two portions:

1 - for three buses, commencing opposite the part wall of no.332 and extending 30 metres north west.

2 - for two buses, commencing opposite no.356 and extending 21 metres north west. Buses proceed from City Road via Wakley Street and Goswell Road to stand, departing to Goswell Road. Set down in City Road, at Stop H (363 - Angel Islington / City Road, Last Stop on LOR: 363 - Angel Islington / City Road) and pick up in Goswell Road, at Stop UT (37646 - Angel Islington, First Stop on LOR: 37646 - Angel Islington).

AVAILABILITY:	At any time.
OPERATING RESTRICTIONS:	Unscheduled curtailments only.
MEAL RELIEFS:	No meal relief vehicles to stand at any time.
FERRY VEHICLES:	No ferry vehicles to park on stand at any time.
BLIND DISPLAY:	Islington Angel.

### BARBICAN, MUSEUM OF LONDON (from Whipps Cross Roundabout)

Buses proceed from Aldersgate Street via Museum Of London Roundabout departing to Aldersgate Street. Set down in Aldersgate Street, at stop BD (8548 - Museum Of London, Last Stop on LOR: 8548 - Museum Of London) and pick up in Aldersgate Street, at stop BC (8547 - Museum Of London, First Stop on LOR: 8547 - Museum Of London).

AVAILABILITY:At any time.OPERATING RESTRICTIONS:Turning Point Only - Buses must not standBLIND DISPLAY:Barbican.

#### ST BARTHOLEMEWS HOSPITAL

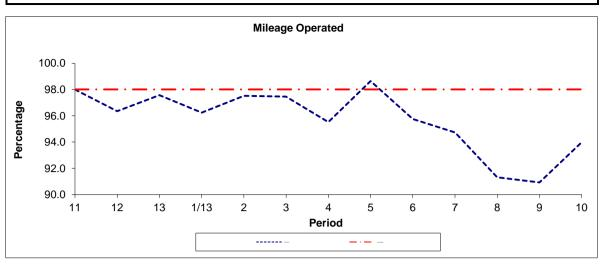
Public stand for two buses on south east side of West Smithfield, commencing opposite Hosier Lane and extending 24 metres north east.

Buses proceed from West Smithfield direct to stand, departing to West Smithfield. Set down in West Smithfield, at Stop HQ (37644 - St Bartholomew's Hospital, Last Stop on LOR: 37644 - St Bartholomew's Hospital) and pick up in West Smithfield, at Stop HQ (37644 - St Bartholomew's Hospital, First Stop on LOR: 37644 - St Bartholomew's Hospital, First Stop on LOR: 37644 - St Bartholomew's Hospital, First Stop on LOR: 37644 - St Bartholomew's Hospital, First Stop on LOR: 37644 - St Bartholomew's Hospital, First Stop on LOR: 37644 - St Bartholomew's Hospital, First Stop on LOR: 37644 - St Bartholomew's Hospital, First Stop on LOR: 37644 - St Bartholomew's Hospital, First Stop on LOR: 37644 - St Bartholomew's Hospital).

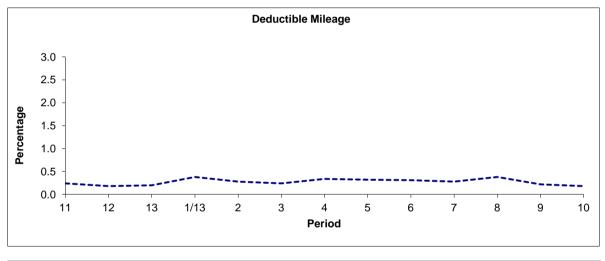
AVAILABILITY:	At any time.
OPERATING RESTRICTIONS:	No more than 2 buses on Route 56 should be scheduled
	to stand at any one time.
MEAL RELIEFS:	No meal relief vehicles to stand at any time.
FERRY VEHICLES:	No ferry vehicles to park on stand at any time.
BLIND DISPLAY:	St Bartholomew's Hospital.
OTHER INFORMATION:	Toilets facilities available (Corporation of London).

#### PART B - PERFORMANCE STATISTICS

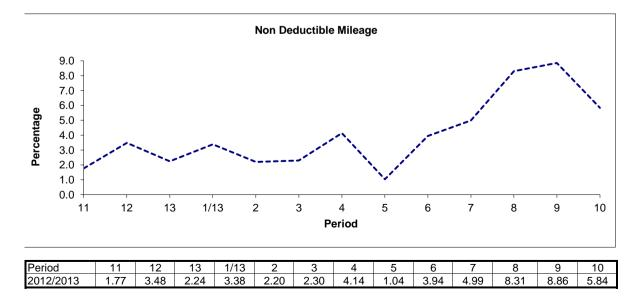
#### Route 56

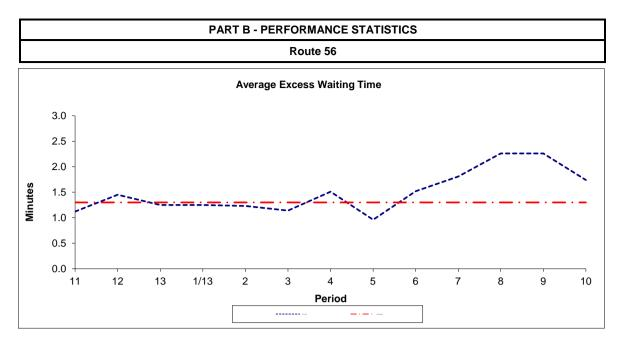


Period	11	12	13	1/13	2	3	4	5	6	7	8	9	10
2012/2013	97.99	96.34	97.56	96.24	97.52	97.46	95.52	98.64	95.75	94.73	91.31	90.92	93.98
Min Standard	98.00	98.00	98.00	98.00	98.00	98.00	98.00	98.00	98.00	98.00	98.00	98.00	98.00

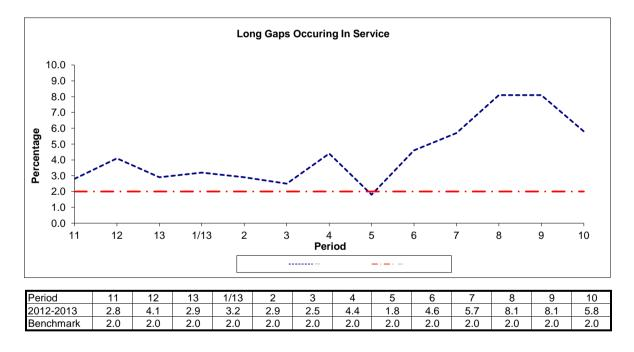


Period	11	12	13	1/13	2	3	4	5	6	7	8	9	10
2012/2013	0.24	0.18	0.20	0.38	0.28	0.24	0.34	0.32	0.31	0.28	0.38	0.22	0.18





Period	11	12	13	1/13	2	3	4	5	6	7	8	9	10
2012-2013	1.12	1.45	1.25	1.25	1.23	1.14	1.51	0.96	1.52	1.81	2.26	2.26	1.74
Min Standard	1.30	1.30	1.30	1.30	1.30	1.30	1.30	1.30	1.30	1.30	1.30	1.30	1.30



Note : Reliability is actual performance under full iBus (4 weeks data). Minimum Standards and Benchmarks are those applicable under the new contract.

#### ROUTE 56 - FULL IBUS RESULTS BY TIME OF DAY QUARTER 4 12/13 TO QUARTER 3 13/14 (05/01/13 - 03/01/14)

#### MONDAY - FRIDAY

Time Period	Expected Buses	On AVL (%)		Excess Waiting Time (EWT) (mins)		Probability of Waiting < 10 mins (%)	Probability of Waiting 10-20 mins (%)	Probability of Waiting 20-30 mins (%)	Probability of Waiting > 30 mins (%)	Long Gaps (%)	Maximum Gap (mins)
0500 - 0700	33,900.	95.8	6.23	0.56	6.79	80.0	18.7	1.3	0.1	0.1	45
0700 - 1000	92,046.	95.2	3.42	1.19	4.60	90.6	8.8	0.5	0.0	3.2	42
1000 - 1300	93,735.	94.1	3.34	1.47	4.81	89.3	9.9	0.7	0.1	4.3	43
1300 - 1600	94,435.	94.1	3.32	1.54	4.86	88.6	10.5	0.8	0.1	4.8	52
1600 - 1900	93,058.	92.6	3.36	1.77	5.13	86.8	11.8	1.2	0.1	5.9	42
1900 - 2200	80,382.	95.0	3.81	1.66	5.47	85.3	13.2	1.2	0.2	4.4	71
2200 - 2400	51,758.	99.4	4.02	1.17	5.19	89.1	10.3	0.6	0.0	2.0	39
Summary	539,314.	94.8	3.53	1.48	5.01	88.1	11.0	0.9	0.1	4.4	71

#### SATURDAY

Time Period	Expected Buses	On AVL (%)	Scheduled Waiting Time (SWT) (mins)	Excess Waiting Time (EWT) (mins)		Probability of Waiting < 10 mins (%)	Probability of Waiting 10-20 mins (%)	Probability of Waiting 20-30 mins (%)	Probability of Waiting > 30 mins (%)	Long Gaps (%)	Maximum Gap (mins)
0500 - 0700	4,822.	97.4	8.81	0.46	9.27	61.0	35.4	3.3	0.3	0.1	64
0700 - 1000	15,224.	96.7	4.37	0.84	5.21	89.0	10.6	0.4	0.0	0.9	62
1000 - 1300	19,404.	96.6	3.34	1.03	4.38	92.4	7.2	0.4	0.0	2.5	35
1300 - 1600	19,278.	90.3	3.35	1.87	5.22	85.4	13.2	1.2	0.2	6.5	48
1600 - 1900	19,123.	88.6	3.38	2.00	5.38	84.9	13.1	1.7	0.3	7.3	61
1900 - 2200	16,891.	87.6	3.77	2.59	6.36	77.4	19.1	2.9	0.6	9.1	50
2200 - 2400	10,682.	94.2	4.02	1.88	5.91	83.1	15.2	1.5	0.2	4.2	47
Summary	105,424.	92.4	3.70	1.63	5.33	85.7	12.9	1.3	0.2	5.1	64

#### SUNDAY AND BANK HOLIDAYS

Time Period	Expected Buses	On AVL (%)		Excess Waiting Time (EWT) (mins)	Actual Waiting Time (AWT) (mins)	Probability of Waiting < 10 mins (%)	Probability of Waiting 10-20 mins (%)	Probability of Waiting 20-30 mins (%)	Probability of Waiting > 30 mins (%)	Long Gaps (%)	Maximum Gap (mins)
0500 - 0700	4,913.	100.8	9.50	0.27	9.77	55.9	39.9	4.1	0.0	0.0	40
0700 - 1000	14,038.	97.1	5.33	0.57	5.90	85.0	14.6	0.4	0.0	0.2	32
1000 - 1300	18,654.	96.5	3.92	1.03	4.95	89.6	9.6	0.7	0.1	2.0	38
1300 - 1600	17,446.	91.8	4.00	1.94	5.93	81.5	16.3	1.9	0.3	5.1	50
1600 - 1900	17,976.	88.3	3.98	2.14	6.13	80.4	17.0	2.3	0.3	6.0	46
1900 - 2200	17,905.	93.8	3.99	2.04	6.03	81.6	16.5	1.8	0.1	5.1	41
2200 - 2400	12,122.	101.2	4.02	0.69	4.71	93.3	6.6	0.1	0.0	0.7	29
Summary	103,054.	94.6	4.21	1.57	5.78	83.6	14.7	1.5	0.2	3.8	50

#### ALL DAYS

Time Period	Expected Buses	On AVL (%)		Excess Waiting Time (EWT) (mins)		Probability of Waiting < 10 mins (%)	Probability of Waiting 10-20 mins (%)	Probability of Waiting 20-30 mins (%)	Probability of Waiting > 30 mins (%)	Long Gaps (%)	Maximum Gap (mins)
0500 - 0700	43,635.	96.6	6.71	0.53	7.24	76.5	21.8	1.7	0.1	0.1	64
0700 - 1000	121,308.	95.6	3.59	1.13	4.72	90.2	9.2	0.5	0.0	2.9	62
1000 - 1300	131,793.	94.8	3.40	1.35	4.75	89.9	9.4	0.6	0.1	3.7	43
1300 - 1600	131,159.	93.2	3.39	1.63	5.03	87.4	11.5	1.0	0.1	5.1	52
1600 - 1900	130,157.	91.4	3.42	1.83	5.25	86.0	12.5	1.4	0.2	6.1	61
1900 - 2200	115,178.	93.7	3.82	1.82	5.64	83.9	14.3	1.5	0.2	5.1	71
2200 - 2400	74,562.	99.0	4.02	1.19	5.21	88.9	10.4	0.7	0.1	2.1	47
Summary	747,792.	94.4	3.61	1.51	5.12	87.3	11.5	1.0	0.1	4.4	71

#### Transport for London - QSI Points and Live Mileage List

v2.0 - Mileage directly imported from Caesar

**56** 32845 15/06/2013 Route Service change Date

QSI Points are highlighted.

Reason for Issue

**TRANCHE 469** 

Mileage Update

		OUT DIRECTION		
Timing	_			
Point	Stop	<b>.</b>		
Code	Number	Stop Name	Metres	Miles
WHPCRA	33943	Whipps Cross Roundabout	000	0.44
	14272	Whipps Cross / Wood Street	230	0.14
	14270	Peterborough Road	269	0.17
	14266	Essex Road	217	0.13
	14264	Fraser Road	213	0.13
LEYTBAW	10469	Lea Bridge Road / Bakers Arms	272	0.17
LETIBAW	4759	High Road Leyton / Bakers Arms	125	0.08
	14262	Shortlands Road	290	0.18
	14258	Manor Road	270	0.17
LEYTLM	4760	Markhouse Road	343	0.21
	14252 14245	Emmanuel Parish Church Perth Road	391 277	0.24
				0.17
	3219	Argall Way	195	0.12
	20668 14242	Lea Valley Riding Centre	528	0.33
		Lee Valley Ice Centre	216	0.13
	3217	Chatsworth Road	289	0.18
	14241	Wattisfield Road	303	0.19
CLTNKR	20727	Lea Bridge Roundabout	294	0.18
CLINKR	1011	Clapton Pond	260	0.16
	17900	Cricketfield Road	296	0.18
	17899	Pembury Road / Downs Park Road	342	0.21
	17896	ackney Downs Station / Dalston Lar	350	0.22
	2725	Cecilia Road / Greenacre Court	459	0.29
DALSJC	779 320	Graham Road	267 416	0.17
DALSJC		Dalston Junction		
	2640 913	Balls Pond Road / Burder Road	229 363	0.14 0.23
		Southgate Road		
	905	Essex Road / Newington Green Road	220 187	0.14
	2636	Essex Road / Marquess Road		0.12
	2632	Northchurch Road	303	0.19
	14920	Essex Road Station	409	0.25
	793	Cross Street	441	0.27
	2626	Packington Street	197	0.12
	791	Islington Green	188	0.12
ISLNHS	36601 363	Angel Station	332 287	0.21 0.18
	363 8385	Angel Islington / City Road Hall Street	287 423	0.18
	8385		423 128	0.26
	8387 8389	Spencer Street Percival Street	128 132	0.08
	8389 8391	Percival Street Pear Tree Street	256	0.08
	8391 8392	Clerkenwell Road	256 135	0.16
			135 184	0.08
BARBSN	8394 2286	Baltic Street West Barbican Station	184	0.11
DARBSN	8548	Museum Of London	160 294	0.10
	8548 BP3442	St Paul's Station	294 453	0.18
BARTHP	37644	St Paul's Station St Bartholomew's Hospital	453 419	0.28
DARIMP	37644	St Bartholomew's Hospital	419	0.26
		Total Route Mileage - Out Direction	12852	7.99
		Total Route Mileage - Out Direction	12852	7.99
			12002	1.55

		BACK DIRECTION		
Timing	Oten			
Point Code	Stop Number	Stop Name	Metres	Miles
BARTHP	37644	St Bartholomew's Hospital	Motros	WIII63
D/ a c i i i	8586	King Edward Street	307	0.19
	BP5594	Little Britain	311	0.19
	8547	Museum Of London	183	0.11
BARBSN	2287	Barbican Station	186	0.12
	8393	Clerkenwell Road / Old Street	277	0.17
	8390	Goswell Road / Great Sutton Street	160	0.10
	8388	Percival Street	229	0.14
	8386	Spencer Street	229	0.14
	37646	Angel Islington	396	0.25
ISLNHS	4716	Angel Station	450	0.28
	790	Islington Green	341	0.21
	2627	Packington Street	219	0.14
	792	Cross Street	206	0.13
	26591	Essex Road Station	151	0.09
	2633	Northchurch Road	425	0.26
	2637	Ockendon Road	308	0.19
	2638	Mildmay Park / Southgate Road	473	0.29
	2639	Culford Road	228	0.14
	13506	Kingsland High Street	346	0.21
DALSJC	14219	alston Lane / Dalston Junction Static	176	0.11
	780	Graham Road	339	0.21
	2724	Cecilia Road / Greenacre Court	306	0.19
	17897	Hackney Downs Station	373	0.23
	17898	Pembury Road / Downs Park Road	457	0.28
	1010	Clapton Pond	458	0.28
CLTNKR	192	Lea Bridge Roundabout	188	0.12
	195	ea Bridge Road / Upper Clapton Roa	354	0.22
	14240	Wattisfield Road	200	0.12
	3218	Chatsworth Road	280	0.17
	4750	Lee Valley Ice Centre	392	0.24
	20669	Lee Valley Riding Centre	319	0.20
	3220	Argall Way	242	0.15
	25133	Perth Road	358	0.22
	R0474	Emmanuel Parish Church	236	0.15
LEYTLM	R0473	Markhouse Road	264	0.16
	14257	Rochdale Road	406	0.25
	14261	Shortlands Road	370	0.23
LEYTBAW	20932	High Road Leyton / Bakers Arms	255	0.16
	10468	Lea Bridge Road / Bakers Arms	219	0.14
	14265	Leyton Green Road	286	0.18
	14267	Shernhall Street	191	0.12
	14269	Peterborough Road	244	0.15
	14271	Whipps Cross / Wood Street	216	0.13
WHPCRA	33943	Whipps Cross Roundabout	418	0.26
		Total Route Mileage - Back Direction	12972	8.06
			12972	8.06
				5.00