7. Service Specification

Route: 55/N55 Contract Reference: QC46901

This Service Specification forms section 7 of the ITT and should be read in conjunction with the ITT document, Version 1 dated 29 September 2011.

Route 55/N55 is being tendered with the additional vehicle options of using New Routemaster (NRM) vehicles, owned by the Corporation and leased to the successful tenderer for the period of the Route Agreement. The accompanying letter gives further details to assist tenderers with their bids for NRM options, together with the vehicle lease. Section 2 below gives details of the NRM options required.

You are formally invited to tender for the provision of the bus service detailed below and in accordance with this Service Specification. Tenderers must ensure that a Compliant Tender is submitted and this will only be considered for evaluation if all parts of the Tender documents, as set out in section 11, have been received by the Corporation by the Date of Tender. The Tender must be fully completed in the required format, in accordance with the Instructions to Tenderers. A Compliant Tender must comply fully with the requirements of the Framework Agreement; adhere to the requirements of the Service Specification; and reflect the price of operating the Services with new vehicles.

Terminus Points	Route No. 55: Leyton and Oxford Circus
	Route No. N55: Woodford Wells, Horse & Well
	and Oxford Circus
Contract Basis	Incentivised
Commencement Date	28 th February 2015
Vehicle Type	87 capacity, dual door, double deck buses OR
	New Routemaster (NRM) (see attached letter
	and lease)
Current Maximum Approved	10.5 metres long and 2.5 metres wide
Dimensions	
New Vehicles Mandatory	Yes
Hybrid Price Required	Yes
Sponsored Route	No
Advertising Rights	Operator (with NRM, internal rights
	Corporation)
Minimum Performance Standard	Average Excess Wait Time
- Route No. 55	- No more than 1.40 minutes
Extension Threshold	Average Excess Wait Time Threshold
- Route No. 55	- 1.20 minutes
Minimum Operated Mileage Standard	No less than 98.00%
- Route No. 55	
Departing On Time	Departing on Time - No less than 86.00%
- Route No. N55	
Minimum Operated Mileage Standard	No less than 99.00%
- Route No. N55	

The Date of Tender for this ITT is: No later than 12 Noon on Monday 7th April 2014

Tenderers should refer to section 3 of Part A for the Service Specification Explanatory Notes and Appendix B of section 5 for the Example Service Specification of the ITT document.

SERVICE SPECIFICATION

- 1) SERVICE SPEC ROUTE SPECIFICATION INFORMATION
- 2) NOTES
- 3) SCHEDULE REQUIREMENTS & PINCHPOINTS
- 4) OPERATIONAL CONSIDERATIONS
- 5) ROUTE RECORD, CURRENT PERFORMANCE, QSI BY TIME OF DAY, IBUS MILEAGE & QSI POINTS

2) NOTES

Proposed Changes:

At this time, the Corporation expects to implement a change to the existing service prior to the commencement of the new Route Agreement for Route No. N55.

 On No. N55 Friday nights/Saturday mornings to Saturday nights/Sunday mornings frequencies are increased from every 15 minutes to every 12 minutes.

Tenderers should note that the following alterations (subject to consultation) are proposed as part of this Service Specification for introduction with the new Route Agreement:

All Options

On Route No. 55, Mondays to Fridays AM and PM peak and interpeak frequencies are increased from every 6 to 7 minutes (9 buses per hour) to every 6 minutes. The current 3 additional morning journeys towards Oxford Circus and the current 2 additional afternoon journeys towards Leyton, Bromley Road are retained.

Route No. 55 has been identified as a potential candidate for New Routemaster (NRM) vehicles. The options are specified:

Option 1

87 capacity, dual door, double deck buses (see 1.1-1.3).

Operators should provide the following prices:

- 1.1. Annual diesel price based on minimum 5 year contract.
- 1.2. Annual hybrid price based on minimum 5 year contract.
- 1.3. Annual hybrid price with upfront payment of capital difference between diesel and hybrid for 5 year contract.

Option 2

NRM with one person operation (OPO) (i.e. no conductor) at all times.

Option 3

 NRM with one person operation (OPO) (i.e. no conductors) at all times on Route No 55.

87 capacity, dual door, double deck buses on Route No. N55.

It is anticipated that Cashless Boarding will be extended throughout London at some stage during the lifetime of this contract. Tenderers are required to identify and submit the level of saving that could be achieved if the scheme is introduced.

3) SCHEDULE REQUIREMENTS & PINCHPOINTS

3.1) MONDAY TO FRIDAY SCHEDULE REQUIREMENTS & PINCHPOINTS

Leyton, Bakers	Arms, Leyton	High Road	Oxford Circus,	Henrietta Place	e, South			
to Oxford Circu	ıs, Holles Stree	et	Side to Leyton,	Bromley Road				
First departure	no later than 0)400.	First departure no later than 0455.					
0355 - 0500*	Every 30 minu	utes	0450 - 0610	Every 15 minutes				
0501 - 0535	Every 12 minu	utes	0611 - 0640	Every 10 min	utes			
0536 - 0605	Every 10 mini	utes	0641 - 0655	Every 8 min	utes			
0606 - 0630	Every 8 mini	utes	0656 - 1740	Every 6 min	utes			
0631 - 0740	Every 6 minu	utes	1741 - 1840	Every 5 min	utes			
0741 - 0840	Every 4-5 m	inutes	1841 - 1945	Every 6 minutes				
	(13 buses per	r hour)						
0841 - 1840	Every 6 minu	utes	1946 - 2050	Every 8 minutes				
1841 - 2000	Every 8 minu	utes	2051 - 0105	Every 10 minutes				
2001 - 0010	Every 10 minu	utes						
Last departure	no earlier than	0005.	Last departure	no earlier than	0100.			
Pinchpoints								
Shoreditch	0750 - 0820	6 minutes	Clapton,	0740 - 0905	6 minutes			
Church	0821 - 0920	5 minutes	Kenninghall	1500 - 1630	6 minutes			
	1500 - 1630	6 minutes	Road					

^{*} Journeys operating between 0400 and 0500 on Route No. 55 should be timed to fully interwork with Route No. N55 journeys ex Woodford Wells, Horse & Well between 0325 and 0425 (i.e. a joint frequency of every 15 minutes should be provided between Clapton, Kenninghall Road/Thistlewaite Road and Oxford Circus, Holles Street during the stated times).

3.2) SATURDAY AND GOOD FRIDAY SCHEDULE REQUIREMENTS & PINCHPOINTS

Leyton, Bakers to Oxford Circu			Oxford Circus, Side to Leyton,		·	
	no later than 0		First departure	•		
0455 - 0600	Every 15 mini	utes	0450 - 0655	Every 15 min	utes	
0601 - 0635	Every 12 mini	utes	0656 - 0730	Every 12 min	utes	
0636 - 0755	Every 10 minu	utes	0731 - 0830	Every 10 min	utes	
0756 - 1800	Every 7-8 m	inutes	0831 - 1845	Every 7-8 minutes		
	(8 buses per l	hour)		(8 buses per	hour)	
1801 - 1900	Every 8 minu	utes	1846 - 2020	Every 8 min	utes	
1901 - 0010	Every 10 min	nutes	2021 - 0105	Every 10 mi	nutes	
Last departure	no earlier than	0005.	Last departure	no earlier than	0100.	
Pinchpoints						
Shoreditch	0900 - 1100	8 minutes	Clapton,	0900 - 1100	8 minutes	
Church			Kenninghall			
			Road			

3) SCHEDULE REQUIREMENTS & PINCHPOINTS - continued

3.3) SUNDAY AND PUBLIC HOLIDAY SCHEDULE REQUIREMENTS & PINCHPOINTS

Leyton, Bakers	Arms, Leyton	High Road	Oxford Circus,	Henrietta Place	e, South			
to Oxford Circu	ıs, Holles Stree	et	Side to Leyton, Bromley Road					
First departure	no later than C	500.	First departure	no later than 0	455.			
0455 - 0630	Every 15 minu	utes	0450 - 0725	Every 15 min	utes			
0631 - 0805	Every 12 minu	utes	0726 - 0915	Every 12 minutes				
0806 - 0010	Every 10 minu	utes	0916 - 0105	Every 10 min	utes			
Last departure	no earlier than	0005.	Last departure no earlier than 0100.					
Pinchpoints								
Shoreditch	0930 - 1130	10 minutes	Clapton,	1015 - 1145	10 minutes			
Church			Kenninghall					
			Road					

3.4) SUNDAY NIGHTS/MONDAY MORNINGS TO THURSDAY NIGHTS/FRIDAY MORNINGS

Woodford Wells, Horse and Well to Oxford	Oxford Circus, Henrietta Place, South Side						
Circus, Holles Street	to Woodford Wells, Horse and Well						
First departure no later than 2355.	First departure no later than 0110.						
2350 - 0430	0105 - 0445 Every 30 minutes						
Last departure no earlier than 0425.	Last departure no earlier than 0440.						

3.5) FRIDAY NIGHTS/SATURDAYS MORNINGS TO SATURDAY NIGHT/SUNDAY MORNING

Woodford Wel	ls, Horse and Well to Oxford	Oxford Circus	s, Henrietta Place, South Side				
Circus, Holles	Street	to Woodford Wells, Horse and Well					
First departure	no later than 2355.	First departure no later than 0110.					
2350 - 0430	Every 12 minutes	2350 - 0430	Every 12 minutes				
Last departure	no earlier than 0425.	Last departure no earlier than 0440.					

Tenderers must identify the cost of the Nightly element of this service separately.

4) OPERATIONAL CONSIDERATIONS

- **4.1** Route No. 55 should interwork with Route No. N55 to form a seamless 24 hour service between Clapton, Kenninghall Road/Thistlewaite Road and Oxford Circus, Holles Street in both directions.
- 4.2) Route Nos. 55 & N55 can suffer from unpredictable traffic delays in the Bethnal Green, Shoreditch, Liverpool Street and Oxford Circus areas.
- 4.3) Crossrail will connect the City, Canary Wharf, the West End and Heathrow Airport to commuter areas east and west of the capital. Major construction of the railway began in 2010, with services expected to commence in 2018. The construction impacts of Crossrail could affect Route Nos. 55 & N55 and it is anticipated that some passenger demand for Route Nos. 55 & N55 may shift to this line when it opens. Route Nos. 55 & N55 will be reviewed closer to the opening date.
- 5) ROUTE RECORD, CURRENT PERFORMANCE, QSI BY TIME OF DAY, IBUS MILEAGE & QSI POINTS
- 5.1) ROUTE RECORD
 As per Busnet print out.
- 5.2) CURRENT PERFORMANCE As per current print out.
- 5.3) QSI BY TIME OF DAY As per current print out.
- 5.4) IBUS MILEAGE & QSI POINTS As per current print out.

LONDON BUSES - ROUTE DESCRIPTION

ROUTE 55: Leyton Green Road - Oxford Circus

Date of Structural Change: 28 February 2015. **Date of Service Change:** 28 February 2015.

Reason for Issue: New Tender.

STREETS TRAVERSED

Towards Oxford Circus: High Road Leyton, Lea Bridge Road, Kenninghall Road Roundabout, Lower Clapton Road, Mare Street, Cambridge Heath Road, Hackney Road, Old Street, Old Street Roundabout, Old Street, Clerkenwell Road, Theobald's Road, Theobald's Road Contra-Flow Bus Lane, Bloomsbury Way Contra-Flow Bus Lane, New Oxford Street, Oxford Street, Regent Street, Hanover Street, Hanover Square, Harewood Place.

<u>Towards Leyton Green Road:</u> Holles Street, Cavendish Square, Cavendish Place, Mortimer Street, Great Portland Street, Oxford Street, New Oxford Street, Bloomsbury Way, Vernon Place, Theobald's Road, Clerkenwell Road, Old Street, Old Street Roundabout, Old Street, Hackney Road, Cambridge Heath Road, Mare Street, Amhurst Road, Dalston Lane, Lower Clapton Road, Kenninghall Road Roundabout, Lea Bridge Road, Bromley Road.

AUTHORISED STANDS, CURTAILMENT POINTS, & BLIND DESCRIPTIONS

Please note that only stands, curtailment points, & blind descriptions as detailed in this contractual document may be used.

LEYTON GREEN ROAD

Public nearside stand on east side of Leyton Green Road commencing 5 metres from the entrance to Leyton Bus garage.

Buses proceed from Bromley Road via Capworth Street and Leyton Green Road to stand, departing via Leyton Green Road to High Road Leyton. Set down in Bromley Road, at Stop K (33557 - Bromley Road, Last Stop on LOR: 33557 - Bromley Road) and pick up in High Road Leyton, at Stop ND (7968 - Lea Bridge Road / Bakers Arms, First Stop on LOR: 7968 - Lea Bridge Road / Bakers Arms).

AVAILABILITY: At any time.

OPERATING RESTRICTIONS: Unscheduled curtailments only

MEAL RELIEFS:

No meal relief vehicles to stand at any time.

FERRY VEHICLES:

No ferry vehicles to park on stand at any time.

BLIND DISPLAY: Leyton, Bakers Arms.

CLAPTON POND, LOWER CLAPTON ROAD (from OXFORD CIRCUS)

Public stand for one bus on west side of Lower Clapton Road, commencing 20 metres south of the roundabout at Kenninghall Road and extending 10 metres south. Buses proceed from Lower Clapton Road direct to stand, departing via Lower Clapton Road and Kenninghall Road Roundabout to Lower Clapton Road. Set down in Lower Clapton Road, at Stop L (192 - Lea Bridge Roundabout, Last Stop on LOR: 192 - Lea Bridge Roundabout) and pick up in Lower Clapton Road, at Stop E (1011 - Clapton Pond, First Stop on LOR: 1011 - Clapton Pond).

AVAILABILITY: Available from 19:00 until 07:00 only. Buses on Route

55 must not use this stand outside these times.

OPERATING RESTRICTIONS: Unscheduled curtailments only

MEAL RELIEFS: No meal relief vehicles to stand at any time. FERRY VEHICLES: No ferry vehicles to park on stand at any time.

BLIND DISPLAY: Clapton Pond.

OTHER INFORMATION: To be used before 0700 and after 1900 Mondays to

Saturdays and at any time on Sundays.

CLAPTON POND, EAST SIDE (from OXFORD CIRCUS)

Public stand in 2 portions on north and east sides of Clapton Pond.

- 1. For 4 buses on the west side of Lower Clapton Road (eastern arm) commencing at a point 10 metres south of Newick Road and extending 48 metres south.
- 2. For 1 bus on the south side of Newick Road, between the two arms of Lower Clapton Road, commencing at a point 12 metres east of Lower Clapton Road and extending 19 metres east.

Buses proceed from Lower Clapton Road via Kenninghall Road Roundabout and Lower Clapton Road to stand, departing to Lower Clapton Road. Set down in Lower Clapton Road, at Stop L (192 - Lea Bridge Roundabout, Last Stop on LOR: 192 - Lea Bridge Roundabout) and pick up in Lower Clapton Road, at Stop G (29245 - Millfields Road, First Stop on LOR: 29245 - Millfields Road).

AVAILABILITY: At any time.

OPERATING RESTRICTIONS: Unscheduled curtailments only.

MEAL RELIEFS: No meal relief vehicles to stand at any time. FERRY VEHICLES: No ferry vehicles to park on stand at any time.

BLIND DISPLAY: Clapton Pond.

HACKNEY WELL STREET (from Leyton Green Road)

Public stand for four buses on south side of Bush Road commencing 6 metres east of lamp standard no.6 and extending 42 metres east.

Buses proceed from Mare Street via Bush Road to stand, departing via Bush Road, Sheep Lane, Westgate Street and The Triangle to Mare Street. Set down in Mare Street, at stop LA (755 - Mare Street / Well Street, Last Stop on LOR: 755 - Mare Street / Well Street) and pick up in Mare Street, at stop LP (785 - King Edward's Road, First Stop on LOR: 785 - King Edward's Road).

AVAILABILITY: At any time.

OPERATING RESTRICTIONS: Unscheduled curtailments only

MEAL RELIEFS: No meal relief vehicles to stand at any time. FERRY VEHICLES: No ferry vehicles to park on stand at any time.

BLIND DISPLAY: Hackney Well Street.

ASH GROVE, BUSH ROAD (from OXFORD CIRCUS)

Public stand for four buses on south side of Bush Road commencing 6 metres east of lamp standard no.6 and extending 42 metres east.

Buses proceed from Mare Street via Bush Road to stand, departing via Bush Road, Sheep Lane, Westgate Street and The Triangle to Mare Street. Set down in Mare Street, at stop R (2277 - Mare Street / Victoria Park Road, Last Stop on LOR: 2277 - Mare Street / Victoria Park Road) and pick up in Mare Street, at stop LH (2278 - St Joseph's Hospice, First Stop on LOR: 2278 - St Joseph's Hospice).

AVAILABILITY: At any time.

OPERATING RESTRICTIONS: Unscheduled curtailments only.

MEAL RELIEFS: No meal relief vehicles to stand at any time. FERRY VEHICLES: No ferry vehicles to park on stand at any time.

BLIND DISPLAY: Ash Grove.

SHOREDITCH, CALVERT AVENUE [NORTH SIDE]

Public stand for five buses on north side of Calvert Avenue, commencing at a point 76 metres east of Shoreditch High Street and extending 60 metres west.

From Leyton Green Road.

Buses proceed from Hackney Road via Shoreditch High Street and Calvert Avenue to stand, departing via Calvert Avenue, Arnold Circus, Calvert Avenue and Shoreditch High Street to Hackney Road. Set down in Hackney Road, at Stop S (14590 - Shoreditch Church, Last Stop on LOR: 14590 - Shoreditch Church) and pick up in Hackney Road, at Stop R (14225 - Hackney Road / Columbia Road).

From Oxford Circus.

Buses proceed from Old Street via Shoreditch High Street and Calvert Avenue to stand, departing via Calvert Avenue, Arnold Circus, Calvert Avenue and Shoreditch High Street to Old Street. Set down in Old Street, at Stop X (33347 - Shoreditch Town Hall, Last Stop on LOR: 33347 - Shoreditch Town Hall) and pick up in Old Street, at stop W (BP3474 - Shoreditch Town Hall, First Stop on LOR: BP3474 - Shoreditch Town Hall).

AVAILABILITY: At any time.

OPERATING RESTRICTIONS: Unscheduled curtailments only

MEAL RELIEFS: No meal relief vehicles to stand at any time. FERRY VEHICLES: No ferry vehicles to park on stand at any time.

BLIND DISPLAY: Shoreditch.

OLD STREET STATION, EAST ROAD

Public stand for two buses on east side of East Road, commencing at bus stop 36838 and extending 19 metres north.

From Leyton Green Road.

Buses proceed from Old Street via Old Street Roundabout, City Road, Provost Street, Vestry Street and East Road to stand, departing via East Road, City Road and Old Street Roundabout to Old Street. Set down in Old Street, at Stop L (13476 - Old Street Station <> #, Last Stop on LOR: 13476 - Old Street Station <> #) and pick up in Old Street, at Stop K (13477 - Shoreditch Fire Station, First Stop on LOR: 13477 - Shoreditch Fire Station).

From Oxford Circus.

Buses proceed from Old Street via Old Street Roundabout, City Road, Provost Street, Vestry Street and East Road to stand, departing via East Road, City Road and Old Street Roundabout to Old Street. Set down in Old Street, at Stop F (13475 - Old Street Station <> #, Last Stop on LOR: 13475 - Old Street Station <> #) and pick up in Old Street, at Stop G (13474 - Bunhill Row).

AVAILABILITY: At any time.

OPERATING RESTRICTIONS: Unscheduled curtailments only

MEAL RELIEFS: No meal relief vehicles to stand at any time. FERRY VEHICLES: No ferry vehicles to park on stand at any time.

BLIND DISPLAY: Old Street Station.

OLD STREET STATION

From Leyton Green Road.

Buses proceed from Old Street via Old Street Roundabout departing to Old Street. Set down in Old Street, at Stop L (13476 - Old Street Station <> #, Last Stop on LOR: 13476 - Old Street Station <> #) and pick up in Old Street, at Stop K (13477 - Shoreditch Fire Station, First Stop on LOR: 13477 - Shoreditch Fire Station).

From Oxford Circus.

Buses proceed from Old Street via Old Street Roundabout departing to Old Street. Set down in Old Street, at Stop F (13475 - Old Street Station <> #, Last Stop on LOR: 13475 - Old Street Station <> #) and pick up in Old Street, at Stop G (13474 - Bunhill Row, First Stop on LOR: 13474 - Bunhill Row).

AVAILABILITY: At any time.

OPERATING RESTRICTIONS: Turning Point Only - Buses must not stand

BLIND DISPLAY: Old Street Station.

CLERKENWELL GREEN [NORTH SIDE] (from Leyton Green Road)

Public stand for one bus on north side of Clerkenwell Green, commencing at the north east flank wall of No 32 and extending 12 metres south west.

Buses proceed from Clerkenwell Road via Farringdon Lane and Clerkenwell Green to stand, departing via Clerkenwell Green to Clerkenwell Road. Set down in Clerkenwell Road, at stop K (13464 - Clerkenwell Green, Last Stop on LOR: 13464 - Clerkenwell Green) and pick up in Clerkenwell Road, at stop J (13463 - St John Street, First Stop on LOR: 13463 - St John Street).

AVAILABILITY: At any time.

OPERATING RESTRICTIONS: Unscheduled curtailments only.

MEAL RELIEFS: No meal relief vehicles to stand at any time. FERRY VEHICLES: No ferry vehicles to park on stand at any time.

BLIND DISPLAY: Clerkenwell Green.

HOLBORN, RED LION SQUARE (from Leyton Green Road)

Public stand for two buses on east side of Procter Street commencing 2 metres from the southern arm of Red Lion Square, extending 20 metres north.

Buses proceed from Theobald's Road via Drake Street and Procter Street to stand, departing via Procter Street, High Holborn and New Oxford Street to Bloomsbury Way. Set down in Theobald's Road, at Stop F (14682 - Red Lion Square, Last Stop on LOR: 14682 - Red Lion Square) and pick up in Bloomsbury Way, at Stop E (29844 - Museum Street, First Stop on LOR: 29844 - Museum Street).

AVAILABILITY: At any time.

OPERATING RESTRICTIONS: Unscheduled curtailments only.

MEAL RELIEFS: No meal relief vehicles to stand at any time. FERRY VEHICLES: No ferry vehicles to park on stand at any time.

BLIND DISPLAY: Holborn.

TOTTENHAM COURT ROAD STATION, ST GILES HIGH STREET (from Leyton Green Road)

Buses proceed from Bloomsbury Way Contra-Flow Bus Lane via New Oxford Street, Shaftesbury Avenue, High Holborn and St Giles High Street departing to New Oxford Street. Set down in Bloomsbury Way Contra-flow Bus Lane, at stop C (BP5486 - Museum Street, Last Stop on LOR: BP5486 - Museum Street) and pick up in New Oxford Street, at stop Y (BP882 - Tottenham Court Road Station<>, First Stop on LOR: BP882 - Tottenham Court Road Station<>).

AVAILABILITY: At any time.

OPERATING RESTRICTIONS: Turning Point Only - Buses must not stand

BLIND DISPLAY: Holborn.

OXFORD CIRCUS, HAREWOOD PLACE

Public stand for two buses on west side of Harewood Place, commencing 40 metres north of Hanover Square (northern arm) and extending 21 metres south.

Buses proceed from Harewood Place direct to stand, departing via Harewood Place to Holles Street. Set down in Harewood Place, at Alighting Point (34848 - Oxford Circus, Last Stop on LOR: 34848 - Oxford Circus) and pick up in Holles Street, at stop OG (34846 - Holles Street, First Stop on LOR: 34846 - Holles Street).

AVAILABILITY: At any time.

OPERATING RESTRICTIONS: No more than 2 buses on Route 55 should be scheduled

to stand at any one time.

MEAL RELIEFS: No meal relief vehicles to stand at any time. FERRY VEHICLES: No ferry vehicles to park on stand at any time.

BLIND DISPLAY: Oxford Circus.

LONDON BUSES - ROUTE DESCRIPTION

ROUTE N55: Woodford Wells, Horse & Well - Oxford Circus

Date of Structural Change: 28 February 2015. **Date of Service Change:** 28 February 2015.

Reason for Issue: New Tender.

STREETS TRAVERSED

Towards Oxford Circus: Woodford Green High Road, George Lane, The Shrubberies, The Viaduct, Mulberry Way, Daisy Road, Cowslip Road, George Lane, Hermon Hill, Wanstead High Street, Cambridge Park, Blake Hall Road, Bush Road, Leytonstone High Road, Green Man Roundabout, Whipps Cross Road, Whipps Cross Roundabout, Whipps Cross, Lea Bridge Road, Lower Clapton Road, Mare Street, Cambridge Heath Road, Hackney Road, Old Street, Old Street Roundabout, Old Street, Clerkenwell Road, Theobald's Road, Theobald's Road Contra-Flow Bus Lane, Bloomsbury Way Contra-Flow Bus Lane, New Oxford Street, Oxford Street, Regent Street, Hanover Street, Hanover Square, Harewood Place.

Towards Woodford Wells, Horse & Well: Holles Street, Cavendish Square, Cavendish Place, Regent Street, Oxford Street, New Oxford Street, Bloomsbury Way, Vernon Place, Theobald's Road, Clerkenwell Road, Old Street, Old Street Roundabout, Old Street, Hackney Road, Cambridge Heath Road, Mare Street, Amhurst Road, Dalston Lane, Lower Clapton Road, Kenninghall Road Roundabout, Lower Clapton Road, Lea Bridge Road, Whipps Cross, Whipps Cross Roundabout, Whipps Cross Road, Green Man Roundabout, Cambridge Park, Wanstead High Street, Hermon Hill, George Lane, Mulberry Way, The Viaduct, George Lane, Woodford Green High Road, Woodford New Road, Woodford Green High Road.

AUTHORISED STANDS, CURTAILMENT POINTS, & BLIND DESCRIPTIONS

Please note that only stands, curtailment points, & blind descriptions as detailed in this contractual document may be used.

WOODFORD WELLS, HORSE & WELL

Public stand for two buses facing south on west side of slip road, on east side of Woodford Green High Road, commencing opposite the southern building line of the Horse & Well public house, and extending 22 metres north.

Buses proceed from Woodford Green High Road via Slip Road, Woodford Green High Road and Horse & Well Forecourt to stand, departing via Horse & Well Forecourt to Woodford Green High Road. Set down in Woodford Green High Road, at Stop FH (15329 - St Thomas Of Canterbury Church, Last Stop on LOR: 15329 - St Thomas Of Canterbury Church) and pick up in Woodford Green High Road, at Stop FS (15330 - St Thomas Of Canterbury Church, First Stop on LOR: 15330 - St Thomas Of Canterbury Church).

AVAILABILITY: At any time.

OPERATING RESTRICTIONS: No more than 1 bus on Route N55 should be scheduled

to stand at any one time.

MEAL RELIEFS: No meal relief vehicles to stand at any time. FERRY VEHICLES: No ferry vehicles to park on stand at any time.

BLIND DISPLAY: Woodford Wells.

SOUTH WOODFORD, MULBERRY WAY (from OXFORD CIRCUS)

Public stand for two buses facing west in bus-only link road between Mulberry Way and Primrose Road.

Buses proceed from George Lane via Mulberry Way and Bus Standing Area to stand, departing via Bus Standing Area, Cowslip Road, Daisy Road and Mulberry Way to Primrose Road. Set down in George Lane, at stop D (35174 - South Woodford Station <>, Last Stop on LOR: 35174 - South Woodford Station <>) and pick up in Cowslip Road, at stop C (29463 - South Woodford Station <>), First Stop on LOR: 29463 - South Woodford Station <>).

AVAILABILITY: At any time.

OPERATING RESTRICTIONS: Unscheduled curtailments only

MEAL RELIEFS: No meal relief vehicles to stand at any time. FERRY VEHICLES: No ferry vehicles to park on stand at any time.

BLIND DISPLAY: South Woodford.

WANSTEAD, WOODBINE PLACE (from OXFORD CIRCUS)

Public stand for five buses on north side of Woodbine Place, commencing 5 metres west of Wanstead High Street and extending 58 metres west.

Buses proceed from Cambridge Park via Wanstead High Street and Woodbine Place to stand, departing via Woodbine Place to Wanstead High Street. Set down in Cambridge Park, at stop B (9326 - Wanstead Station <>, Last Stop on LOR: 9326 - Wanstead Station <>) and pick up in Wanstead High Street, at stop D (15555 - Wanstead High St / Wanstead Station <>, First Stop on LOR: 15555 - Wanstead High St / Wanstead Station <>).

AVAILABILITY: At any time.

OPERATING RESTRICTIONS: Unscheduled curtailments only

MEAL RELIEFS: No meal relief vehicles to stand at any time. FERRY VEHICLES: No ferry vehicles to park on stand at any time.

BLIND DISPLAY: Wanstead.

WHIPPS CROSS ROUNDABOUT (from OXFORD CIRCUS)

Public stand for four buses in layby on south west side of roundabout.

Buses proceed from Lea Bridge Road via Whipps Cross, Whipps Cross Roundabout and Whipps Cross Road to stand, departing to Whipps Cross Road. Set down in Lea Bridge Road, at Stop A (14271 - Whipps Cross / Wood Street, Last Stop on LOR: 14271 - Whipps Cross / Wood Street) and pick up in Whipps Cross Road, at Stop D (33943 - Whipps Cross Roundabout, First Stop on LOR: 33943 - Whipps Cross Roundabout).

AVAILABILITY: At any time.

OPERATING RESTRICTIONS: Unscheduled curtailments only.

MEAL RELIEFS:

No meal relief vehicles to stand at any time.

FERRY VEHICLES:

No ferry vehicles to park on stand at any time.

BLIND DISPLAY: Whipps Cross.

LEYTON, BAKERS ARMS (from OXFORD CIRCUS)

Buses proceed from Lea Bridge Road via Bromley Road, Capworth Street, Leyton Green Road and High Road Leyton departing to Lea Bridge Road. Set down in Lea Bridge Road, at Stop K (20932 - High Road Leyton / Bakers Arms, Last Stop on LOR: 20932 - High Road Leyton / Bakers Arms) and pick up in Lea Bridge Road, at Stop ND (4759 - High Road Leyton / Bakers Arms, First Stop on LOR: 4759 - High Road Leyton / Bakers Arms).

AVAILABILITY: At any time.

OPERATING RESTRICTIONS: Turning Point Only - Buses must not stand

BLIND DISPLAY: Leyton, Bakers Arms.

CLAPTON POND, LOWER CLAPTON ROAD (from OXFORD CIRCUS)

Public stand for one bus on west side of Lower Clapton Road, commencing 20 metres south of the roundabout at Kenninghall Road and extending 10 metres south. Buses proceed from Lower Clapton Road direct to stand, departing via Lower Clapton Road and Kenninghall Road Roundabout to Lower Clapton Road. Set down in Lower Clapton Road, at Stop L (192 - Lea Bridge Roundabout, Last Stop on LOR: 192 - Lea Bridge Roundabout) and pick up in Lower Clapton Road, at Stop E (1011 - Clapton Pond, First Stop on LOR: 1011 - Clapton Pond).

AVAILABILITY: At any time.

OPERATING RESTRICTIONS: Unscheduled curtailments only

MEAL RELIEFS: No meal relief vehicles to stand at any time. FERRY VEHICLES: No ferry vehicles to park on stand at any time.

BLIND DISPLAY: Clapton Pond.

HACKNEY, WELL STREET (from Woodford Wells, Horse & Well)

Public stand for four buses on south side of Bush Road commencing 6 metres east of lamp standard no.6 and extending 42 metres east.

Buses proceed from Mare Street via Bush Road to stand, departing via Bush Road, Sheep Lane, Westgate Street and The Triangle to Mare Street. Set down in Mare Street, at stop LA (755 - Mare Street / Well Street, Last Stop on LOR: 755 - Mare Street / Well Street) and pick up in Mare Street, at stop LP (785 - King Edward's Road, First Stop on LOR: 785 - King Edward's Road).

AVAILABILITY: At any time.

OPERATING RESTRICTIONS: Unscheduled curtailments only

MEAL RELIEFS: No meal relief vehicles to stand at any time. FERRY VEHICLES: No ferry vehicles to park on stand at any time.

BLIND DISPLAY: Hackney Well Street.

ASH GROVE, BUSH ROAD (from OXFORD CIRCUS)

Public stand for four buses on south side of Bush Road commencing 6 metres east of lamp standard no.6 and extending 42 metres east.

Buses proceed from Mare Street via Bush Road to stand, departing via Bush Road, Sheep Lane, Westgate Street and The Triangle to Mare Street. Set down in Mare Street, at stop R (2277 - Mare Street / Victoria Park Road, Last Stop on LOR: 2277 - Mare Street / Victoria Park Road) and pick up in Mare Street, at stop LH (2278 - St Joseph's Hospice, First Stop on LOR: 2278 - St Joseph's Hospice).

AVAILABILITY: At any time.

OPERATING RESTRICTIONS: Unscheduled curtailments only.

MEAL RELIEFS: No meal relief vehicles to stand at any time. FERRY VEHICLES: No ferry vehicles to park on stand at any time.

BLIND DISPLAY: Ash Grove.

SHOREDITCH, CALVERT AVENUE [NORTH SIDE]

Public stand for five buses on north side of Calvert Avenue, commencing at a point 76 metres east of Shoreditch High Street and extending 60 metres west.

From Oxford Circus.

Buses proceed from Old Street via Shoreditch High Street and Calvert Avenue to stand, departing via Calvert Avenue, Arnold Circus, Calvert Avenue and Shoreditch High Street to Old Street. Set down in Old Street, at Stop X (33347 - Shoreditch Town Hall, Last Stop on LOR: 33347 - Shoreditch Town Hall) and pick up in Old Street, at Stop W (BP3474 - Shoreditch Town Hall, First Stop on LOR: BP3474 - Shoreditch Town Hall).

From Woodford Wells, Horse & Well.

Buses proceed from Hackney Road via Shoreditch High Street and Calvert Avenue to stand, departing via Calvert Avenue, Arnold Circus, Calvert Avenue and Shoreditch High Street to Hackney Road. Set down in Hackney Road, at Stop S (14590 - Shoreditch Church, Last Stop on LOR: 14590 - Shoreditch Church) and pick up in Hackney Road, at Stop R (14225 - Hackney Road / Columbia Road).

AVAILABILITY: At any time.

OPERATING RESTRICTIONS: Unscheduled curtailments only

MEAL RELIEFS: No meal relief vehicles to stand at any time. FERRY VEHICLES: No ferry vehicles to park on stand at any time.

BLIND DISPLAY: Shoreditch.

OLD STREET STATION, EAST ROAD

Public stand for two buses on east side of East Road, commencing at bus stop 36838 and extending 19 metres north.

From Oxford Circus.

Buses proceed from Old Street via Old Street Roundabout, City Road, Provost Street, Vestry Street and East Road to stand, departing via East Road, City Road and Old Street Roundabout to Old Street. Set down in Old Street, at Stop F (13475 - Old Street Station <> #, Last Stop on LOR: 13475 - Old Street Station <> #) and pick up in Old Street, at stop G (13474 - Bunhill Row, First Stop on LOR: 13474 - Bunhill Row).

From Woodford Wells, Horse & Well.

Buses proceed from Old Street via Old Street Roundabout, City Road, Provost Street, Vestry Street and East Road to stand, departing via East Road, City Road and Old Street Roundabout to Old Street. Set down in Old Street, at Stop L (13476 - Old Street Station <> #, Last Stop on LOR: 13476 - Old Street Station <> #) and pick up in Old Street, at Stop K (13477 - Shoreditch Fire Station, First Stop on LOR: 13477 - Shoreditch Fire Station).

AVAILABILITY: At any time.

OPERATING RESTRICTIONS: Unscheduled curtailments only

MEAL RELIEFS: No meal relief vehicles to stand at any time. FERRY VEHICLES: No ferry vehicles to park on stand at any time.

BLIND DISPLAY: Old Street Station.

OLD STREET STATION

From Oxford Circus.

Buses proceed from Old Street via Old Street Roundabout departing to Old Street. Set down in Old Street, at Stop F (13475 - Old Street Station <> #, Last Stop on LOR: 13475 - Old Street Station <> #) and pick up in Old Street, at Stop G (13474 - Bunhill Row, First Stop on LOR: 13474 - Bunhill Row).

From Woodford Wells, Horse & Well.

Buses proceed from Old Street via Old Street Roundabout departing to Old Street. Set down in Old Street, at Stop L (13476 - Old Street Station <> #, Last Stop on LOR: 13476 - Old Street Station <> #) and pick up in Old Street, at Stop K (13477 - Shoreditch Fire Station, First Stop on LOR: 13477 - Shoreditch Fire Station).

AVAILABILITY: At any time.

OPERATING RESTRICTIONS: Turning Point Only - Buses must not stand

BLIND DISPLAY: Old Street Station.

CLERKENWELL GREEN [NORTH SIDE] (from Woodford Wells, Horse & Well)

Public stand for one bus on north side of Clerkenwell Green, commencing at the north east flank wall of No 32 and extending 12 metres south west.

Buses proceed from Clerkenwell Road via Farringdon Lane and Clerkenwell Green to stand, departing via Clerkenwell Green to Clerkenwell Road. Set down in Clerkenwell Road, at stop K (13464 - Clerkenwell Green, Last Stop on LOR: 13464 - Clerkenwell Green) and pick up in Clerkenwell Road, at stop J (13463 - St John Street, First Stop on LOR: 13463 - St John Street).

AVAILABILITY: At any time.

OPERATING RESTRICTIONS: Unscheduled curtailments only.

MEAL RELIEFS: No meal relief vehicles to stand at any time. FERRY VEHICLES: No ferry vehicles to park on stand at any time.

BLIND DISPLAY: Clerkenwell Green.

HOLBORN, RED LION SQUARE (from Woodford Wells, Horse & Well)

Public stand for two buses on east side of Procter Street commencing 2 metres from the southern arm of Red Lion Square, extending 20 metres north.

Buses proceed from Theobald's Road via Drake Street and Procter Street to stand, departing via Procter Street, High Holborn, New Oxford Street and Bury Place to Bloomsbury Way. Set down in Theobald's Road, at stop A (14682 - Red Lion Square, Last Stop on LOR: 14682 - Red Lion Square) and pick up in Bloomsbury Way, at Stop F (982 - Bloomsbury Square, First Stop on LOR: 982 - Bloomsbury Square).

AVAILABILITY: At any time.

OPERATING RESTRICTIONS: Unscheduled curtailments only.

MEAL RELIEFS: No meal relief vehicles to stand at any time. FERRY VEHICLES: No ferry vehicles to park on stand at any time.

BLIND DISPLAY: Holborn.

TOTTENHAM COURT ROAD STATION, ST GILES HIGH STREET (from Woodford Wells, Horse & Well)

Buses proceed from New Oxford Street via Shaftesbury Avenue, High Holborn and St Giles High Street departing to New Oxford Street. Set down in Bloomsbury Way Contra-flow Bus Lane, at stop C (BP5486 - Museum Street, Last Stop on LOR: BP5486 - Museum Street) and pick up in New Oxford Street, at stop Y (BP882 - Tottenham Court Road Station<>, First Stop on LOR: BP882 - Tottenham Court Road Station<>).

AVAILABILITY: At any time.

OPERATING RESTRICTIONS: Turning Point Only - Buses must not stand

BLIND DISPLAY: Holborn.

OXFORD CIRCUS, HAREWOOD PLACE

Public stand for two buses on west side of Harewood Place, commencing 40 metres north of Hanover Square (northern arm) and extending 21 metres south.

Buses proceed from Harewood Place direct to stand, departing via Harewood Place to Holles Street. Set down in Harewood Place, at Stop AP (34848 - Oxford Circus, Last Stop on LOR: 34848 - Oxford Circus) and pick up in Holles Street, at Stop OG (34846 - Holles Street, First Stop on LOR: 34846 - Holles Street).

AVAILABILITY: At any time.

OPERATING RESTRICTIONS: No more than 1 bus on Route N55 should be scheduled

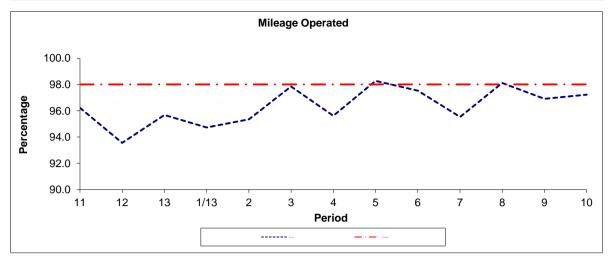
to stand at any one time.

MEAL RELIEFS: No meal relief vehicles to stand at any time. FERRY VEHICLES: No ferry vehicles to park on stand at any time.

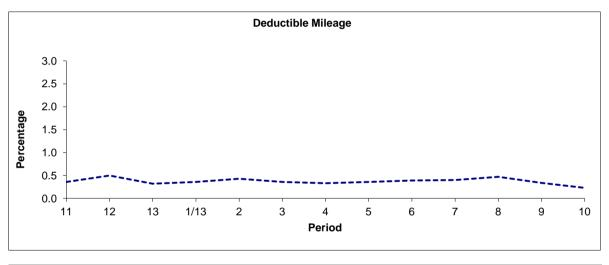
BLIND DISPLAY: Oxford Circus.

PART B - PERFORMANCE STATISTICS

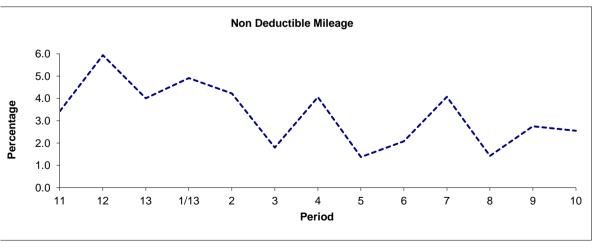
Route 55



Period	11	12	13	1/13	2	3	4	5	6	7	8	9	10
2012/2013	96.21	93.56	95.67	94.73	95.35	97.84	95.61	98.27	97.53	95.53	98.11	96.91	97.22
Min Standard	98.00	98.00	98.00	98.00	98.00	98.00	98.00	98.00	98.00	98.00	98.00	98.00	98.00



Period	11	12	13	1/13	2	3	4	5	6	7	8	9	10
2012/2013	0.36	0.50	0.32	0.36	0.43	0.36	0.33	0.36	0.39	0.40	0.47	0.34	0.23

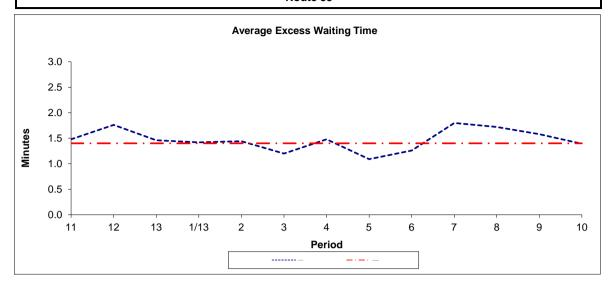


Period	11	12	13	1/13	2	3	4	5	6	7	8	9	10
2012/2013	3.43	5.94	4.01	4.91	4.22	1.80	4.06	1.37	2.08	4.07	1.42	2.75	2.55

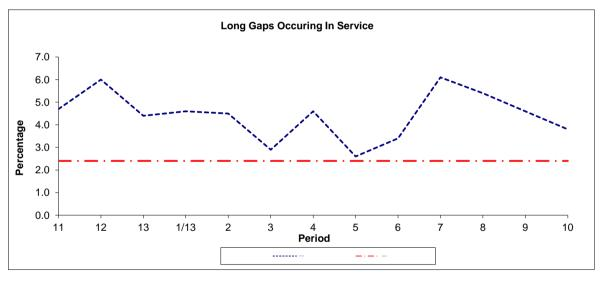
Note: Mileage is based on 4 weeks data



Route 55



Period	11	12	13	1/13	2	3	4	5	6	7	8	9	10
2012-2013	1.48	1.76	1.46	1.42	1.44	1.20	1.48	1.09	1.26	1.80	1.72	1.58	1.39
Min Standard	1.40	1.40	1.40	1.40	1.40	1.40	1.40	1.40	1.40	1.40	1.40	1.40	1.40



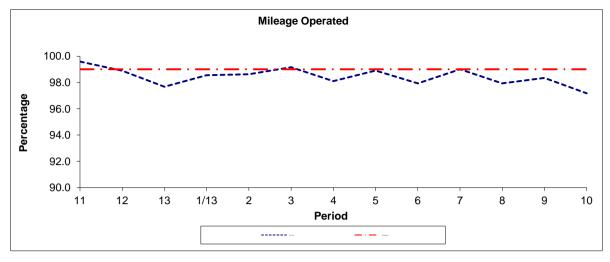
Period	11	12	13	1/13	2	3	4	5	6	7	8	9	10
2012-2013	4.7	6.0	4.4	4.6	4.5	2.9	4.6	2.6	3.4	6.1	5.4	4.6	3.8
Benchmark	2.4	2.4	2.4	2.4	2.4	2.4	2.4	2.4	2.4	2.4	2.4	2.4	2.4

Note: Reliability is actual performance under full iBus (4 weeks data).

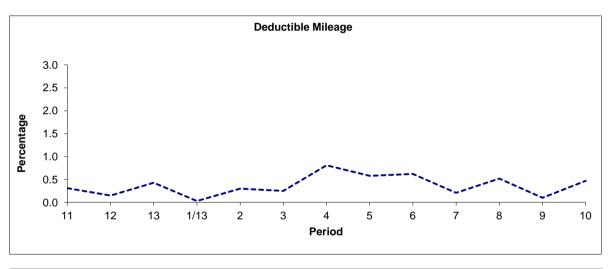
Minimum Standards and Benchmarks are those applicable under the new contract.

PART B - PERFORMANCE STATISTICS

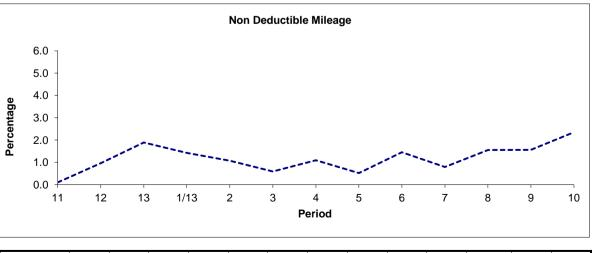
Route N55



Period	11	12	13	1/13	2	3	4	5	6	7	8	9	10
2012/2013	99.59	98.89	97.68	98.55	98.63	99.16	98.10	98.90	97.93	99.00	97.93	98.34	97.18
Min Standard	99.00	99.00	99.00	99.00	99.00	99.00	99.00	99.00	99.00	99.00	99.00	99.00	99.00



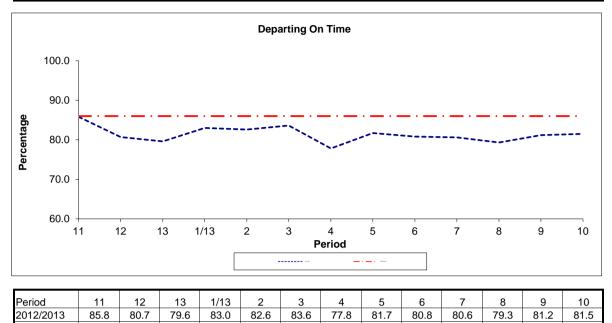
Period	11	12	13	1/13	2	3	4	5	6	7	8	9	10
2012/2013	0.31	0.15	0.43	0.03	0.30	0.25	0.81	0.58	0.62	0.21	0.52	0.10	0.47

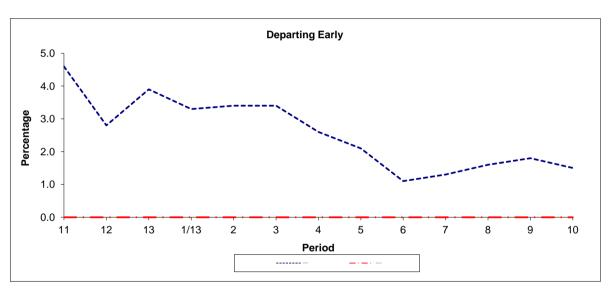


Period	11	12	13	1/13	2	3	4	5	6	7	8	9	10
2012/2013	0.10	0.96	1.89	1.42	1.07	0.59	1.09	0.52	1.45	0.79	1.55	1.56	2.35

Note: Mileage is based on 4 weeks data

PART B - PERFORMANCE STATISTICS Route N55





86.0

86.0

86.0

86.0

86.0

86.0

86.0

86.0

		40	10	4/40	_	_			_		_	_	
Period	11	12	13	1/13	2	3	4	5	6	7	8	9	10
2012/2013	4.6	2.8	3.9	3.3	3.4	3.4	2.6	2.1	1.1	1.3	1.6	1.8	1.5
Benchmark	0.0	0.0	0.0	0.0	0.0	0.0	0.0	0.0	0.0	0.0	0.0	0.0	0.0

Note: Reliability is actual performance under full iBus (4 weeks data).

Minimum Standards and Benchmarks are those applicable under the new contract.

Min Standard

86.0

86.0

86.0

86.0

86.0

ROUTE 55 - FULL IBUS RESULTS BY TIME OF DAY QUARTER 4 12/13 TO QUARTER 3 13/14 (05/01/13 - 03/01/14)

MONDAY - FRIDAY

Time Period	Expected Buses	On AVL (%)		Excess Waiting Time (EWT) (mins)		Probability of Waiting < 10 mins (%)	Probability of Waiting 10-20 mins (%)	Probability of Waiting 20-30 mins (%)	Probability of Waiting > 30 mins (%)	Long Gaps (%)	Maximum Gap (mins)
0500 - 0700	40,637.	99.5	6.42	0.56	6.98	81.3	17.0	1.4	0.2	0.1	61
0700 - 1000	121,862.	94.6	3.28	1.21	4.49	90.9	8.4	0.6	0.1	3.9	49
1000 - 1300	117,613.	93.8	3.35	1.57	4.93	87.8	10.8	1.1	0.2	5.4	58
1300 - 1600	116,149.	94.8	3.33	1.65	4.98	87.4	11.2	1.2	0.2	5.8	71
1600 - 1900	119,706.	95.1	3.28	1.57	4.85	88.5	10.4	1.0	0.2	5.4	59
1900 - 2200	98,401.	96.0	3.92	1.68	5.59	83.4	14.7	1.6	0.3	5.6	84
2200 - 2400	50,147.	96.0	5.14	1.50	6.65	77.8	19.7	2.2	0.4	2.3	78
Summary	664,515.	95.2	3.55	1.49	5.04	87.4	11.3	1.1	0.2	4.9	84

SATURDAY

Time Period	Expected Buses	On AVL (%)	Scheduled Waiting Time (SWT) (mins)	Excess Waiting Time (EWT) (mins)		Probability of Waiting < 10 mins (%)	Probability of Waiting 10-20 mins (%)	Probability of Waiting 20-30 mins (%)	Probability of Waiting > 30 mins (%)	Long Gaps (%)	Maximum Gap (mins)
0500 - 0700	6,308.	95.8	7.12	0.79	7.92	70.3	27.3	2.1	0.4	0.5	50
0700 - 1000	18,043.	98.4	4.48	0.92	5.40	87.5	12.0	0.4	0.0	0.8	43
1000 - 1300	21,243.	96.6	3.77	1.08	4.85	90.0	9.6	0.3	0.1	2.0	33
1300 - 1600	21,136.	94.5	3.77	1.68	5.45	84.9	13.6	1.2	0.2	4.5	50
1600 - 1900	20,845.	93.9	3.81	1.89	5.70	82.6	15.6	1.7	0.1	5.5	43
1900 - 2200	17,700.	92.8	4.38	2.62	7.01	73.1	22.1	4.2	0.7	8.1	55
2200 - 2400	10,181.	91.6	5.13	2.56	7.69	69.1	25.3	4.7	0.9	5.1	52
Summary	115,456.	94.9	4.08	1.62	5.71	83.4	14.8	1.6	0.2	4.0	55

SUNDAY AND BANK HOLIDAYS

Time Period	Expected Buses	On AVL (%)		Excess Waiting Time (EWT) (mins)		Probability of Waiting < 10 mins (%)	Probability of Waiting 10-20 mins (%)	Probability of Waiting 20-30 mins (%)	Probability of Waiting > 30 mins (%)	Long Gaps (%)	Maximum Gap (mins)
0500 - 0700	6,720.	95.7	7.41	0.85	8.27	67.2	29.8	2.6	0.4	0.4	44
0700 - 1000	15,651.	99.9	5.68	0.71	6.39	81.0	18.2	0.7	0.1	0.3	41
1000 - 1300	18,232.	97.9	5.01	0.75	5.77	84.6	14.8	0.5	0.0	0.5	32
1300 - 1600	18,348.	97.0	4.95	1.47	6.42	79.4	18.5	1.9	0.3	2.2	61
1600 - 1900	18,582.	96.1	4.94	1.52	6.46	78.3	19.8	1.8	0.1	2.1	53
1900 - 2200	18,502.	101.0	4.96	1.23	6.20	81.4	17.5	1.1	0.1	1.2	49
2200 - 2400	12,069.	99.5	5.11	0.71	5.82	84.3	15.3	0.3	0.0	0.3	35
Summary	108,104.	98.3	5.09	1.17	6.25	80.8	17.9	1.3	0.1	1.4	61

ALL DAYS

Time Period	Expected Buses	On AVL (%)		Excess Waiting Time (EWT) (mins)		Probability of Waiting < 10 mins (%)	Probability of Waiting 10-20 mins (%)	Probability of Waiting 20-30 mins (%)	Probability of Waiting > 30 mins (%)	Long Gaps (%)	Maximum Gap (mins)
0500 - 0700	53,665.	98.6	6.55	0.60	7.15	79.3	18.9	1.5	0.2	0.2	61
0700 - 1000	155,556.	95.6	3.50	1.16	4.66	90.1	9.2	0.6	0.1	3.5	49
1000 - 1300	157,088.	94.7	3.61	1.40	5.01	87.8	11.1	0.9	0.2	4.3	58
1300 - 1600	155,633.	95.0	3.56	1.64	5.20	86.2	12.3	1.3	0.2	5.2	71
1600 - 1900	159,133.	95.1	3.49	1.60	5.09	86.9	11.9	1.1	0.1	5.1	59
1900 - 2200	134,603.	96.3	4.09	1.74	5.84	81.9	15.9	1.8	0.3	5.4	84
2200 - 2400	72,397.	95.9	5.14	1.53	6.66	77.6	19.8	2.2	0.4	2.4	78
Summary	888,075.	95.6	3.76	1.48	5.24	86.3	12.4	1.2	0.2	4.5	84

ROUTE N55 - FULL IBUS RESULTS BY TIME OF DAY QUARTER 4 12/13 TO QUARTER 3 13/14 (05/01/13 - 03/01/14)

MONDAY - FRIDAY

Time Period	Expected Buses	On AVL (%)	Linked (%)	Departing On Time (%)	Non Arrival / Not Linked (%)	Departing 8 - 2.5 mins Early (%)	Departing 5 - 15 mins Late (%)
0000 - 0500	48,224.	99.4	98.5	87.3	1.6	3.0	8.1
Summary	48,224.	99.4	98.5	87.3	1.6	3.0	8.1

SATURDAY

Summary	19,640.	97.6	96.2	77.4	3.4	2.5	16.7
0000 - 0500	19,640.	97.6	96.2	77.4	3.4	2.5	16.7
Time Period	Expected Buses	On AVL (%)	Linked (%)	Departing On Time (%)	Non Arrival / Not Linked (%)	8 - 2.5 mins Early (%)	5 - 15 mins Late (%)
						Departing	Departing

SUNDAY AND BANK HOLIDAYS

Time Period	Expected Buses	On AVL (%)	Linked (%)	Departing On Time (%)	Non Arrival / Not Linked (%)	Departing 8 - 2.5 mins Early (%)	Departing 5 - 15 mins Late (%)
0000 - 0500	19,738.	96.5	93.1	71.5	()	1.8	· ,
Summary	19,738.	96.5	93.1	71.5	5.8	1.8	20.9

ALL DAYS

Time Period	Expected Buses	On AVL (%)	Linked (%)	Departing On Time (%)	Non Arrival / Not Linked (%)	Departing 8 - 2.5 mins Early (%)	Departing 5 - 15 mins Late (%)
0000 - 0500	87,602.	98.4	96.8	81.2	3.0	2.6	13.2
Summary	87,602.	98.4	96.8	81.2	3.0	2.6	13.2

TRANCHE 469 Route 55

29532 17/12/2011 Service change

New Stopping Arrangements at Oxford Circus Reason for Issue

QSI Points	are	highlighted.

		OUT DIRECTION		
Timing				
Point	Stop			
Code	Number	Stop Name	Metres	Miles
LEYTBAL	7968	Lea Bridge Road / Bakers Arms		
	4759	High Road Leyton / Bakers Arms	151	0.09
	14262	Shortlands Road	290	0.18
	14258	Manor Road	270	0.17
LEYTLM	4760	Markhouse Road	343	0.21
	14252	Emmanuel Parish Church	391	0.24
	14245	Perth Road	277	0.17
	3219	Rigg Approach	195	0.12
	20668	Lea Valley Riding Centre	528	0.33
	14242	Lee Valley Ice Centre	216	0.13
	3217	Chatsworth Road	289	0.18
	14241	Wattisfield Road	303	0.19
	20727	Lea Bridge Roundabout	294	0.18
CLTNKR	1011	Clapton Pond	260	0.16
	29245	Millfields Road	203	0.13
	BP5525	Clapton Girls' Technology College	284	0.18
	935	Hackney Baths	331	0.21
	2271	Clapton Square	122	0.08
HCKCMS	304	Hackney Central Station	302	0.19
	307	Hackney Town Hall	256	0.16
	2276	St Thomas's Square	328	0.20
	755	Mare Street / Well Street	324	0.20
	784	King Edward's Road	150	0.09
	2278	St Joseph's Hospice	198	0.12
	1704	Mare Street / Victoria Park Road	187	0.12
CMBHSN	1707	Cambridge Heath Station	342	0.21
	14234	Pritchards Road	281	0.17
	1615	Warner Place	211	0.13
	14231	Queensbridge Road	399	0.25
	14227	Hoxton Station	389	0.24
SHORCH	14590	Shoreditch Church	210	0.13
	BP3474	Shoreditch Town Hall	208	0.13
	BP3473	Great Eastern Street	280	0.17
OLSTSN	13476	Old Street Station	213	0.13
	13474	Bunhill Row	293	0.18
	13472	St Luke's Music Education Centre	267	0.17
	7868	Aldersgate Street / Goswell Road	304	0.19
	13466	Clerkenwell Road / St John Street	279	0.17
CLERGN	13464	Clerkenwell Green	314	0.20
	13460	Hatton Garden	231	0.14
	13458	Rosebery Avenue	187	0.12
	R0078	Gray's Inn Road	187	0.12
	14682	Red Lion Square	323	0.20
BLBYSQ	BP5485	Bloomsbury Way	295	0.18
	BP5486	Museum Street	240	0.15
TCTRNO	35030	Tottenham Court Road Station	260	0.16
	165	Oxford Street / Soho Street	298	0.19
	976	Wardour Street	237	0.15
	33924	Great Titchfield Street	343	0.21
OXFCHP	34848	Oxford Circus	546	0.34
TOTAL POLITE MILEAGE, OUT DIDECTION 13629 8.47				
TOTAL ROUTE MILEAGE - OUT DIRECTION				

BACK DIRECTION				
Timing		BACK DIRECTION		
Point	Stop			
Code	Number	Stop Name	Metres	Miles
OXFCHSW	34846	Oxford Circus		
	15783	Great Titchfield Street	857	0.53
	20465	Wardour Street	276	0.17
TCTRNO	BP882	Tottenham Court Road Station	506	0.31
	29844	Museum Street	296	0.18
BLBYSQ	982	Bloomsbury Square	193	0.12
	33093	Red Lion Square	280	0.17
	200	Gray's Inn Road	351	0.22
	13457	Rosebery Avenue	189	0.12
OI EDON	13459	Hatton Garden	219	0.14
CLERGN	13463	St John Street	336	0.21
	13467 13469	Goswell Road / Aldersgate Street Central Street	303 227	0.19 0.14
	13469	St Luke's Music Education Centre	306	0.14
	13475	Old Street Station	267	0.19
OLSTSN	13477	Shoreditch Fire Station	225	0.17
OLSTSIN	BP2161	Great Eastern Street	274	0.14
SHORCH	33347	Shoreditch Town Hall	213	0.13
OHOROH	14225	Hackney Road / Columbia Road	239	0.15
	14226	Hoxton Station	280	0.17
	1613	Queensbridge Road	311	0.19
	1616	Warner Place	419	0.26
	20537	Pritchards Road	256	0.16
CMBHSN	1706	Cambridge Heath Station	210	0.13
	2277	Mare Street / Victoria Park Road	339	0.21
	785	St Joseph's Hospice	292	0.18
	752	Well Street	212	0.13
	2275	St Thomas's Square	297	0.18
	306	Hackney Town Hall	372	0.23
HCKCAR	305	Hackney Central Station	300	0.19
	129	mhurst Road / Hackney Downs Static	198	0.12
	2272	Mare Street / Narrow Way	404	0.25
	2270	Hackney Baths	268	0.17
	930	Glenarm Road	164	0.10
	2268	Clapton Girls' Technology College	226	0.14
CLTNKR	64 192	Clapton Pond Lea Bridge Roundabout	240 188	0.15 0.12
CLINKK	192	Lea Bridge Road / Upper Clapton Road	354	0.12
	14240	Wattisfield Road	200	0.22
	3218	Chatsworth Road	280	0.12
	4750	Lee Valley Ice Centre	392	0.17
	20669	Lee Valley Riding Centre	319	0.20
	3220	Rigg Approach	242	0.15
	25133	Perth Road	358	0.22
	R0474	Emmanuel Parish Church	236	0.15
LEYTLM	R0473	Markhouse Road	264	0.16
	14257	Rochdale Road	406	0.25
	14261	Shortlands Road	370	0.23
	20931	High Road Leyton / Bakers Arms	237	0.15
LEYTBR	33557	Bromley Road	177	0.11
TOTA	L ROUTE	MILEAGE - BACK DIRECTION	14368	8.93
			motron	miles

metres

miles

TRANCHE 469

Route N55

Service change 32011
Date 05/01/2
QSI Points are highlighted.

Rerouted at Green Man Roundabout Reason for Issue

Point Stop Number Stop Name Metres Miles			OUT DIRECTION		
Code Number Stop Name Metres Milles WDFWHW 15330 St Thomas Of Canterbury Church 15332 Monkhams Lane 381 0.24 15334 Monkhams Lane 381 0.24 15335 Churchill Memorial 297 0.18 15336 Churchill Memorial 337 0.21 4359 Woodford / St Albans Rd 420 0.26 15338 Churchilleds 216 0.13 35966 George Lane Shopping Centre 337 0.21 SWFSCR 29463 South Woodford Station 691 0.43 15501 George Lane Chrigwell Road 188 0.12 15554 Herorwood Hospital 444 0.28 BP2471 Sylvan Road 206 0.20 WANSSN 2998 Wanstead Station / George Green 259 0.16 WASSEA 2998 Harsteet / Hermon Hill 326 0.20 WARDER Bush Road / Green Man Roundabout 203 0.18	Timing Point	Ston			
15332				Metres	Miles
15334 Woodford Green / Broadmead Road 402 0.25 R0477 Chingford Lane 297 0.18 15335 Churchill Memorial 337 0.21 4359 Woodford / SI Albans Rd 420 0.26 15338 Churchill Memorial 337 0.21 3307 Southend Road 237 0.15 3307 Southend Road 237 0.15 3306 George Lane Shopping Centre 337 0.21 15501 George Lane Shopping Centre 337 0.21 15503 Charmwood Drive 321 0.20 15549 Herorwood Drive 321 0.20 15553 High Street / Hermon Hill 326 0.20 15553 Wanstead Place 238 0.18 15555 Wanstead Place 238 0.18 15555 Wanstead Station 606 0.10 WANSSN 298 Wanstead Station 607 0.22 15549 Felstead Road 228 0.27 9319 Felstead Road 228 0.27 9317 Bush Road 229 0.14 R0027 Bush Road Green Man Roundabour 507 0.32 LETNGM 14506 Leyton Way 545 0.34 14572 Sir Alfred Hichcock Hotel 357 0.22 27515 James Lane 363 0.23 14576 Whipps Cross Hood Street 230 0.14 14270 Whipps Cross Hood Street 230 0.14 14270 Whipps Cross Roundabout 183 0.11 14270 Whipps Cross Roundabout 183 0.11 14270 Whipps Cross Roundabout 183 0.11 14271 Sir Alfred Hichcock Hotel 357 0.22 27516 James Lane 363 0.23 14426 Essex Road 217 0.13 14270 Whipps Cross Roundabout 183 0.11 14271 Sir Alfred Hichcock Hotel 357 0.22 27516 James Lane 363 0.23 14262 Shortlands Road 269 0.17 14268 Essex Road 217 0.13 14271 Alfred Hichcock Hotel 230 0.14 14272 Whipps Cross Roundabout 183 0.11 14274 Whipps Cross Roundabout 183 0.11 14276 Whipps Cross Roundabout 183 0.11 14277 Sir Alfred Hichcock Hotel 340 0.13 14284 Essex Road 217 0.13 14294 Essex Road 217 0.13 14295 Sir Alfred Hich	WDFWHW				
R0477					
15335					
15338			S S S S S S S S S S S S S S S S S S S		
15338					
SWFSCR 29463 South Woodford Station 691 0.43		15338		216	0.13
SWFSCR 29463 South Woordford Station 691 0.43 15501 George Lane / Chigwell Road 188 0.12 15549 Heronwood Hospital 444 0.28 BP2471 Sylvan Road 206 0.13 15551 High Street / Hermon Hill 326 0.20 15553 Wanstead Place 283 0.18 15555 Wanstead Place 283 0.18 15555 Wanstead High St / Wanstead Statior 161 0.10 WANSSN 2998 Wanstead Statior / George Green 259 0.16 Post Post Post 200 0.16 Post Post 200 200 0.16 Post Post 200 0.16 Post 200 0.17 Post 200 0.18 Post 2		3307			
15501 George Lane / Chigwell Road 188 0.12 15503 Charmwood Drive 321 0.20 15549 Heronwood Hospital 444 0.28 BP2471 Sylvan Road 206 0.13 15551 High Street / Hermon Hill 326 0.20 15553 Wanstead Place 283 0.18 15555 Wanstead Place 283 0.18 15555 Wanstead High St / Wanstead Station 161 0.10 WANSSN 2998 Wanstead Station / George Green 259 0.16 9319 Felstead Road 428 0.27 8317 Bush Road 223 0.14 R0027 Bush Road / Green Man Roundabour 507 0.32 LSTNGM 14566 Leyton Way 545 0.34 14572 Sir Alfred Hinchock Hotel 357 0.22 27515 James Lane 363 0.23 14576 Whipps Cross Houghtal 309 0.19 WHPCRA 33943 Whipps Cross Houghtal 309 0.19 WHPCRA 33943 Whipps Cross Roundabout 183 0.11 14270 Peterborough Road 269 0.17 14266 Essex Road 217 0.13 14264 Fraser Road 217 0.13 14265 Essex Road 217 0.13 14264 Fraser Road 213 0.13 14265 Essex Road 217 0.13 14265 Shortlands Road 290 0.18 14262 Shortlands Road 290 0.18 14263 Manor Road 270 0.17 14264 Fraser Road 290 0.18 14265 Emmanuel Parish Church 391 0.24 14265 Perth Road 277 0.17 3219 Argall Way 195 0.12 20668 Lea Valley Reiding Centre 216 0.13 21424 Lee Valley Ice Centre 216 0.13 217 Chatsworth Road 289 0.18 14241 Wattisfield Road 203 0.19 2245 Millifelds Road 203 0.19 2246 Shortlands Road 203 0.19 14276 Espex Road 200 0.18 14281 Wattisfield Road 201 0.18 14241 Wattisfield Road 203 0.19 2276 St Thoma's Square 229 0.18 14241 Wattisfield Road 203 0.13 19562 Septon Ciris' Technology College 284 0.18 1957 Wattisfield Road 201 0.18 1968 High Road 201 0.19 1978 Wattisfield Road 201 0.19 1979 Wattisfield Road 201 0.19 1970 Watt					
15503	SWFSCR				
15549					
BP2471					
15551			•		
15555		15551			
WANSSN 2998		15553	Wanstead Place	283	0.18
9319			· · · · · · · · · · · · · · · · · · ·		
Bush Road	WANSSN				
RO027 Bush Road / Green Man Roundabou 507 0.32					
LSTNGM 14566					
14572 Sir Alfred Hitchcock Hotel 357 0.22 27515 James Lane 363 0.23 0.23 0.24 14576 Whipps Cross Hospital 309 0.19 0.19 0.11 14576 Whipps Cross Roundabout 183 0.11 14272 Whipps Cross Roundabout 183 0.11 14272 Whipps Cross / Wood Street 230 0.14 14276 Essex Road 217 0.13 14266 Essex Road 217 0.13 14264 Fraser Road 213 0.13 14262 Shortlands Road 290 0.18 14262 Shortlands Road 270 0.17 14258 Manor Road 270 0.17 14258 Manor Road 270 0.17 14252 Emmanuel Parish Church 391 0.24 14245 Perth Road 277 0.17 3219 Argall Way 191 0.24 14242 Lee Valley Iding Centre 528 0.33 14242 Lee Valley Iding Centre 216 0.13 3217 Chatsworth Road 289 0.18 14241 Wattisfield Road 303 0.19 20727 Lea Bridge Roundabout 294 0.18 29727 Lea Bridge Roundabout 294 0.18 189525 Clapton Girls' Technology College 284 0.18 2271 Clapton Pond 260 0.16 180	LSTNGM				
WHPCRA 3943 Whipps Cross Hospital 309 0.19	_01011				
WHPCRA 14272					
14272					
14270	WHPCRA		• •		
14266					
14264			· · · · · · · · · · · · · · · · · · ·		
10469					
LEYTBAW 4759 High Road Leyton / Bakers Arms 125 0.08 14262 Shortlands Road 290 0.18 14258 Manor Road 270 0.17 14252 Emmanuel Parish Church 391 0.24 14245 Perth Road 277 0.17 3219 Argall Way 195 0.12 20668 Lea Valley Riding Centre 528 0.33 14241 Lee Valley Ice Centre 216 0.13 3217 Chatsworth Road 289 0.18 14241 Wattisfield Road 303 0.19 20727 Lea Bridge Roundabout 294 0.18 14241 Wattisfield Road 260 0.16 29245 Millfields Road 203 0.13 BP5525 Clapton Girls Technology College 284 0.18 935 Hackney Baths 331 0.21 Clapton Square 122 0.08 HCKCMS 304 Hackney Central Station 302 0.19 407 Alex Arms 307 Hackney Central Station 302 0.19 408 409 400 400 400 400 507 755 Mare Street / Well Street 324 0.20 755 Mare Street / Well Street 324 0.20 756 Mare Street / Victoria Park Road 150 0.09 2278 St Joseph's Hospice 198 0.12 1704 Mare Street / Victoria Park Road 187 0.12 CMBHSN 1707 Cambridge Heath Station 342 0.21 14234 Pritchards Road 281 0.17 14234 Pritchards Road 281 0.17 14234 Pritchards Road 281 0.17 14231 Queensbridge Road 399 0.25 390 Shoreditch Church 210 0.13 BP3473 Great Eastern Street 280 0.17 7868 Aldersgate Street / Goswell Road 304 0.19 13474 Bunhill Row 293 0.18 13472 St Luke's Music Education Centre 267 0.17 7868 Aldersgate Street / Goswell Road 304 0.19 13460 Hatton Garden 231 0.14 13460 Hatton					
14262 Shortlands Road 290 0.18	LEYTBAW				
LEYTLM			,		
14252		14258	Manor Road	270	0.17
14245	LEYTLM				
3219					
20668					
14242 Lee Valley Ice Centre 216 0.13 3217					
3217					
14241			•		
CLTNKR 1011 Clapton Pond 260 0.16 29245 Millfields Road 203 0.13 BP5525 Clapton Girls' Technology College 284 0.18 935 Hackney Baths 331 0.21 2271 Clapton Square 122 0.08 HCKCMS 304 Hackney Central Station 302 0.19 307 Hackney Town Hall 256 0.16 2276 St Thomas's Square 328 0.20 755 Mare Street / Well Street 324 0.20 784 King Edward's Road 150 0.09 2278 St Joseph's Hospice 198 0.12 1704 Mare Street / Victoria Park Road 187 0.12 CMBHSN 1707 Cambridge Heath Station 342 0.21 14234 Pritchards Road 281 0.17 1615 Warner Place 211 0.13 14227 Hoxton Station 389 0.24 SHORCH		14241	Wattisfield Road	303	
29245		20727	Lea Bridge Roundabout	294	0.18
BP5525	CLTNKR				
Packed P					
Clapton Square 122 0.08					
HCKCMS 304 Hackney Central Station 302 0.19					
2276	HCKCMS				
755		307		256	0.16
Total Route Mileage - Out Direction 150 0.09 0.09 0.12 0.12 0.12 0.12 0.12 0.12 0.12 0.12 0.12 0.12 0.12 0.12 0.12 0.12 0.12 0.12 0.12 0.12 0.13 0.14 0.15 0.15 0.16 0.16 0.16 0.16 0.16 0.16 0.16 0.16 0.16 0.16 0.15 0.16 0.16 0.16 0.16 0.16 0.16 0.16 0.16 0.16 0.16 0.16 0.16 0.16 0.15 0.16			·		
2278					
1704 Mare Street / Victoria Park Road 187 0.12					
CMBHSN 1707 Cambridge Heath Station 342 0.21 14234 Pritchards Road 281 0.17 1615 Warner Place 211 0.13 14231 Queensbridge Road 399 0.25 14227 Hoxton Station 389 0.24 SHORCH 14590 Shoreditch Church 210 0.13 BP3474 Shoreditch Town Hall 208 0.13 BP3473 Great Eastern Street 280 0.17 OLSTSN 13476 Old Street Station 213 0.13 13474 Bunhill Row 293 0.18 13472 St Luke's Music Education Centre 267 0.17 7868 Aldersgate Street / Goswell Road 304 0.19 13466 Clerkenwell Road / St John Street 279 0.17 CLERGN 13464 Clerkenwell Green 314 0.20 13458 Rosebery Avenue 187 0.12 R0078 Gray's Inn Road 187 0.12					
14234	CMRHSN				
1615 Warner Place 211 0.13 14231 Queensbridge Road 399 0.25 14227 Hoxton Station 389 0.24 SHORCH 14590 Shoreditch Church 210 0.13 BP3474 Shoreditch Town Hall 208 0.13 BP3473 Great Eastern Street 280 0.17 OLSTSN 13476 Old Street Station 213 0.13 13474 Bunhill Row 293 0.18 13472 St Luke's Music Education Centre 267 0.17 7868 Aldersgate Street / Goswell Road 304 0.19 13466 Clerkenwell Road / St John Street 279 0.17 CLERGN 13464 Clerkenwell Green 314 0.20 13458 Rosebery Avenue 187 0.12 R0078 Gray's Inn Road 187 0.12 R0078 Gray's Inn Road 187 0.12 14682 Red Lion Square 323 0.20 BLBYSQ BP5485 Bloomsbury Way 295 0.18 BP5486 Museum Street 240 0.15 TCTRNO 35030 Tottenham Court Road Station 260 0.16 165 Oxford Street / Soho Street 298 0.19 OXFCHP 34848 Oxford Circus 546 0.34 Total Route Mileage - Out Direction 23225 14.43	SIVIDI IOIY				
14231 Queensbridge Road 399 0.25 14227 Hoxton Station 389 0.24 SHORCH 14590 Shoreditch Church 210 0.13 BP3474 Shoreditch Town Hall 208 0.13 BP3473 Great Eastern Street 280 0.17 OLSTSN 13476 Old Street Station 213 0.13 13474 Bunhill Row 293 0.18 13472 St Luke's Music Education Centre 267 0.17 7868 Aldersgate Street / Goswell Road 304 0.19 13466 Clerkenwell Road / St John Street 279 0.17 CLERGN 13464 Clerkenwell Green 314 0.20 13460 Hatton Garden 231 0.14 13458 Rosebery Avenue 187 0.12 R0078 Gray's Inn Road 187 0.12 R0078 Gray's Inn Road 187 0.12 R0078 Gray's Inn Road 187 0.12 BLBYSQ BP5485 Bloomsbury Way 295 0.18 BP5486 Museum Street 240 0.15 TCTRNO 35030 Tottenham Court Road Station 260 0.16 165 Oxford Street / Soho Street 298 0.19 976 Wardour Street 237 0.15 33924 Great Titchfield Street 343 0.21 OXFCHP 34848 Oxford Circus 546 0.34					
SHORCH 14590 Shoreditch Church 210 0.13 BP3474 Shoreditch Town Hall 208 0.13 BP3473 Great Eastern Street 280 0.17 OLSTSN 13476 Old Street Station 213 0.13 13474 Bunhill Row 293 0.18 13472 St Luke's Music Education Centre 267 0.17 7868 Aldersgate Street / Goswell Road 304 0.19 13466 Clerkenwell Road / St John Street 279 0.17 CLERGN 13464 Clerkenwell Green 314 0.20 13450 Hatton Garden 231 0.14 13458 Rosebery Avenue 187 0.12 R0078 Gray's Inn Road 187 0.12 14682 Red Lion Square 323 0.20 BLBYSQ BP5485 Bloomsbury Way 295 0.18 BP5486 Museum Street 240 0.15 TCTRNO 35030 Tottenham Court Road Station 2					
BP3474 Shoreditch Town Hall 208 0.13		14227	Hoxton Station		
BP3473 Great Eastern Street 280 0.17	SHORCH				
OLSTSN 13476 Old Street Station 213 0.13 13474 Bunhill Row 293 0.18 13472 St Luke's Music Education Centre 267 0.17 7868 Aldersgate Street / Goswell Road 304 0.19 13466 Clerkenwell Road / St John Street 279 0.17 CLERGN 13464 Clerkenwell Green 314 0.20 13450 Hatton Garden 231 0.14 13458 Rosebery Avenue 187 0.12 R0078 Gray's Inn Road 187 0.12 BLBYSQ BP5485 Bloomsbury Way 295 0.18 BP5486 Museum Street 240 0.15 TCTRNO 35030 Tottenham Court Road Station 260 0.16 165 Oxford Street / Soho Street 298 0.19 976 Wardour Street 237 0.15 33924 Great Titchfield Street 343 0.21 OXFCHP 34848 Oxford Circus					
13474 Bunhill Row 293 0.18 13472 St Luke's Music Education Centre 267 0.17 7868 Aldersgate Street / Goswell Road 304 0.19 13466 Clerkenwell Road / St John Street 279 0.17 CLERGN 13464 Clerkenwell Green 314 0.20 13460 Hatton Garden 231 0.14 13458 Rosebery Avenue 187 0.12 R0078 Gray's Inn Road 187 0.12 14682 Red Lion Square 323 0.20 14682 Red Lion Square 323 0.20 14682 Red Lion Square 323 0.20 188 BP5485 Bloomsbury Way 295 0.18 BP5486 Museum Street 240 0.15 165 Oxford Street / Soho Street 298 0.19 976 Wardour Street 298 0.19 976 Wardour Street 237 0.15 33924 Great Titchfield Street 343 0.21 0XFCHP 34848 Oxford Circus 546 0.34 1443 0XFCHP 34448 Oxford Circus 23225 14.43	OI STON				
13472 St Luke's Music Education Centre 267 0.17 7868 Aldersgate Street / Goswell Road 304 0.19 13466 Clerkenwell Road / St John Street 279 0.17	OLSTSIN				
7868					
13466 Clerkenwell Road / St John Street 279 0.17					
CLERGN 13464 Clerkenwell Green 314 0.20 13460 Hatton Garden 231 0.14 13458 Rosebery Avenue 187 0.12 R0078 Gray's Inn Road 187 0.12 14682 Red Lion Square 323 0.20 BLBYSQ BP5485 Bloomsbury Way 295 0.18 BP5486 Museum Street 240 0.15 TCTRNO 35030 Tottenham Court Road Station 260 0.16 165 Oxford Street / Soho Street 298 0.19 976 Wardour Street 237 0.15 33924 Great Titchfield Street 343 0.21 OXFCHP 34848 Oxford Circus 546 0.34					
13458 Rosebery Avenue 187 0.12	CLERGN				
R0078 Gray's Inn Road 187 0.12 14682 Red Lion Square 323 0.20					
14682 Red Lion Square 323 0.20			•		
BLBYSQ BP5485 BP5485 BP5486 Bloomsbury Way Museum Street 295 Q40 0.18 Q40 0.15 Q40 0.15 Q40 0.15 Q40 0.15 Q40 0.16 Q40 0.16 Q40 0.16 Q40 0.16 Q40 0.19 Q40 0.19 Q40 0.19 Q40 0.19 Q40 0.15 Q40 0.15 Q40 0.15 Q40 0.15 Q40 0.21 Q40 0.21 Q40 0.21 Q40 0.21 Q40 0.21 Q40 0.24 Q40<					
BP5486 Museum Street 240 0.15	BI BYSO		· · · · · · · · · · · · · · · · · · ·		
TCTRNO 35030 Tottenham Court Road Station 260 0.16 165 Oxford Street / Soho Street 298 0.19 976 Wardour Street 237 0.15 33924 Great Titchfield Street 343 0.21 OXFCHP 34848 Oxford Circus 546 0.34 Total Route Mileage - Out Direction 23225 14.43	DLDTOQ				
165 Oxford Street / Soho Street 298 0.19 976 Wardour Street 237 0.15 33924 Great Titchfield Street 343 0.21 OXFCHP 34848 Oxford Circus 546 0.34 Total Route Mileage - Out Direction 23225 14.43	TCTRNO				
976 Wardour Street 237 0.15 33924 Great Titchfield Street 343 0.21 OXFCHP 3484 Oxford Circus 546 0.34 Total Route Mileage - Out Direction 23225 14.43					
OXFCHP 34848 Oxford Circus 546 0.34 Total Route Mileage - Out Direction 23225 14.43		976	Wardour Street	237	
Total Route Mileage - Out Direction 23225 14.43					
	OXFCHP	34848	Oxford Circus	546	0.34
			Total Pouto Mileago Cut Discoti	22225	14.40
23223 14.43			Total Route Willeage - Out Direction		
				23223	14.43

		BACK DIRECTION		
Timing Point	Stop			
Code	Number	Stop Name	Metres	Miles
OXFCHSW	34846 15783	Holles Street Great Titchfield Street	857	0.53
	20465	Wardour Street	276	0.33
TCTRNO	BP882	Tottenham Court Road Station	506	0.31
DI DVCO	29844 982	Museum Street Bloomsbury Square	296 193	0.18
BLBYSQ	33093	Red Lion Square	280	0.12 0.17
	200	Gray's Inn Road	351	0.22
	13457	Rosebery Avenue	189	0.12
CLERGN	13459 13463	Hatton Garden St John Street	219 336	0.14 0.21
	13467	Goswell Road / Aldersgate Street	303	0.19
	13469	Central Street	227	0.14
	13473 13475	St Luke's Music Education Centre Old Street Station	306 267	0.19 0.17
OLSTSN	13477	Shoreditch Fire Station	225	0.14
	BP2161	Great Eastern Street	274	0.17
SHORCH	33347 14225	Shoreditch Town Hall	213 239	0.13 0.15
	14225	Hackney Road / Columbia Road Hoxton Station	280	0.15
	1613	Queensbridge Road	311	0.19
	1616	Warner Place	419	0.26
CMDUON	20537	Pritchards Road	256	0.16
CMBHSN	1706 2277	Cambridge Heath Station Mare Street / Victoria Park Road	210 339	0.13 0.21
	785	St Joseph's Hospice	292	0.18
	752	Well Street	212	0.13
	2275	St Thomas's Square	297	0.18
HCKCAR	306 305	Hackney Town Hall Hackney Central Station	372 300	0.23 0.19
HOROAR	129	mhurst Road / Hackney Downs Stati	198	0.13
	2272	Mare Street / Narrow Way	404	0.25
	2270	Hackney Baths	268	0.17
	930 2268	Glenarm Road Clapton Girls' Technology College	164 226	0.10 0.14
	64	Clapton Pond	240	0.14
CLTNKR	192	Lea Bridge Roundabout	188	0.12
	195	ea Bridge Road / Upper Clapton Roa	354	0.22
	14240	Wattisfield Road Chatsworth Road	200	0.12
	3218 4750	Lee Valley Ice Centre	280 392	0.17 0.24
	20669	Lee Valley Riding Centre	319	0.20
	3220	Argall Way	242	0.15
	25133	Perth Road	358	0.22
LEYTLM	R0474 R0473	Emmanuel Parish Church Markhouse Road	236 264	0.15 0.16
	14257	Rochdale Road	406	0.25
	14261	Shortlands Road	370	0.23
LEYTBAW	20932 10468	High Road Leyton / Bakers Arms Lea Bridge Road / Bakers Arms	255 219	0.16
	14265	Lea Bridge Road / Bakers Arms Leyton Green Road	219	0.14 0.18
	14267	Shernhall Street	191	0.12
	14269	Peterborough Road	244	0.15
WHPCRA	14271	Whipps Cross / Wood Street	216	0.13
	14579 27514	Whipps Cross Hospital James Lane	530 391	0.33 0.24
	14573	Sir Alfred Hitchcock Hotel	235	0.15
LSTNGM	14569	Leyton Way	425	0.26
	14706	Cambridge Road	444	0.28
WANSSN	14708 9326	Blake Hall Road Wanstead Station	191 393	0.12 0.24
	15552	Wanstead Place	419	0.26
	15550	New Wanstead	351	0.22
	BP2470	Sylvan Road	243	0.15
	13548 15502	Heronwood Hospital Charnwood Drive	224 445	0.14 0.28
	15500	George Lane / Chigwell Road	293	0.18
SWFSGL	35174	South Woodford Station	210	0.13
	35965	George Lane Shopping Centre	531	0.33
	R0334 15337	Southend Road Chelmsford Road	387 346	0.24 0.21
	4358	Woodford / The Cricketers	295	0.21
	FC90	Churchill Memorial	202	0.13
	15336	Chingford Lane	392	0.24
	4363	Woodford Green / Broadmead Road Monkhams Lane	304	0.19
WDFWHW	15333 15329	St Thomas Of Canterbury Church	511 286	0.32 0.18
		Total Route Mileage - Back Direction	23413	14.55
			23413	14.55